MINUTES OF MEETING OF BOARD OF DIRECTORS AUGUST 15, 2024

THE STATE OF TEXAS	§
COUNTY OF HARRIS	§
HARRIS COUNTY MUNICIPAL UTILITY DISTRICT NO. 132	Ş

The Board of Directors (the "Board") of Harris County Municipal Utility District No. 132 (the "District") met in regular session, open to the public, at the Atascocita Waste Water Treatment Plant, 5003 Atascocita Road, Humble, TX 77346, and via teleconference, at 3:00 p.m. on August 15, 2024, whereupon the roll was called of the members of the Board, to-wit:

Tim Stine, President
Michael Whitaker, Vice President
Gregg Mielke, Secretary
Joey Lopez, Assistant Secretary
Clifford "Jody" Jackson, Assistant Secretary

All members of the Board were present, with Directors Lopez and Whitaker attending via teleconference. Also attending all or parts of the meeting were Ms. Gianina Jasso of Hybrid Inspection Services, Owner's Representative for the District; Mr. Nick Bailey of BGE, Inc. ("BGE"), engineers for the District; Ms. Lina Loaiza of Bob Leared Interests ("Bob Leared"), Tax Assessor and Collector for the District; Ms. Karrie Kay of Myrtle Cruz, Inc. ("MCI"), bookkeepers for the District; Mr. Allen Jenkins of Inframark ("Inframark"), operator of the District's facilities; and Ms. Kathleen Ellison and Ms. Jane Maher of Norton Rose Fulbright US LLP ("NRF"), attorneys for the District.

Call to Order. The President called the meeting to order in accordance with notice posted pursuant to law, copies of certificates of posting of which are attached hereto as *Exhibit A*, and the following business was transacted:

- 1. **Public Comments.** There were no public comments.
- 2. **Minutes.** Proposed minutes of the meeting of July 18, 2024, previously distributed to the Board, were presented for approval. Upon motion by Director Mielke, seconded by Director Jackson, after full discussion and the question being put to the Board, the Board voted unanimously to approve the minutes of the meetings of July 18, 2024, as revised.
- 3. Review Tax Assessor and Collector's Report and authorize payment of certain bills. The President recognized Ms. Loaiza, who reviewed with the Board the Tax Assessor and Collector's Report, a copy of which is attached hereto as *Exhibit B*. She reported that as of today, 98.7% of the District's 2023 taxes had been collected.

Ms. Loaiza stated that there are eight checks being presented for Board approval.

Upon motion by Director Jackson, seconded by Director Mielke, after full discussion and the question being put to the Board, the Board voted unanimously to approve the Tax Assessor

and Collector's Report and to authorize payment of check numbers 1365 through 1372 from the Tax Account to the persons, in the amounts, and for the purposes stated in the report.

- 4. Review Bookkeeper's Report, authorize payment of bills and approve Investment Report. The President recognized Ms. Kay, who presented to and reviewed the Bookkeeper's Report, the Investment Report, and the Deposit Collateral Report, copies of which are attached hereto as *Exhibit C*.
- Ms. Kay reviewed the investments and stated that the Certificate of Deposit ("CD") at Independent Bank was renewed at a rate of 5.15%.
- Ms. Kay presented additional checks not listed in the report: check nos. 1940 to Tekota in the amount of \$140,325.04 and 1941 to HB Hydro Ax, LLC ("Hydro Ax") in the amount of \$34,500. Discussion ensued regarding Stuckey's invoice. Director Whitaker stated that Hydro Ax completed the work that Stuckey's proposed for tree removal after Hurricane Beryl. He discussed a large job downstream of the weir removing trees from the channel/lake.

Upon motion by Director Mielke, seconded by Director Jackson, after full discussion and the question being put to the Board, the Board voted unanimously to accept the Bookkeeper's Report and to authorize payment of check numbers 1919 through 1941 from the Operating Account to the persons, in the amounts, and for the purposes stated therein.

- 5. **Adopt Resolution Reviewing Investment Policy.** The President recognized Ms. Ellison, who presented to and reviewed with the Board a Resolution Reviewing Investment Policy and Making Any Desirable Changes Thereto (the "*Resolution*"), a copy of which is attached hereto as *Exhibit D*.
- Ms. Ellison stated that the District reviews its investment policy and updates the List of Authorized Brokers attached to the policy on an annual basis.

Upon motion by Director Lopez, seconded by Director Mielke, after full discussion and the question being put to the Board, the Board voted unanimously to approve the Resolution.

- 6. **Review Operations Report and authorize District maintenance and disconnection of delinquent accounts.** The President recognized Mr. Jenkins, who reviewed the Operations Report for July 2024, a copy of which is attached as *Exhibit E*.
 - Mr. Jenkins reported a 103.6% accountability for the period June 26, 2024-July 23, 2024.
- Mr. Jenkins reviewed the Executive Summary, the Major Maintenance Summary for July, and the delinquencies. He reported that 125 letters were mailed, 75 delinquent tags were hung, and 20 accounts were disconnected for non-payment.
- Mr. Jenkins discussed the District's performance during Hurricane Beryl. He said the facilities ran well.

Mr. Jenkins discussed outstanding builder damages. He stated he will put together a report for next month.

Upon motion by Director Mielke, seconded by Director Jackson, after full discussion and the question being put to the Board, the Board voted unanimously to approve the Operations Report and to disconnect the delinquent accounts in accordance with the terms of the District's Rate Order.

7. Report on construction progress and any necessary action concerning contracts with G&A Boring Directional, Insurors Indemnity Company, Texkota Enterprises, Allied Utility Construction or Hybrid Inspection Services. The President recognized Ms. Jasso, who presented to and reviewed with the Board the Owner's Representative Monthly Report, a copy of which is attached hereto as *Exhibit F*.

Ms. Jasso reported on Water Line Replacement Phase 3B. She stated that Texkota is claiming a total of 26 excluded days. She reported that after reading the contract and Texkota's letter, she believes the substantial completion date was June 7, 2024. She noted that the Board will need to determine whether to accept any of the 26 days Texkota claims as excluded.

Ms. Jasso reported on Water Line Replacement Phase 4. She stated that Texkota has installed approximately 4,200 feet of pipe, six fire hydrants and 13 gate valves. She noted that they have run into six de-watering areas, which has slightly delayed progress. She stated the contractor has experienced four instances where an unmarked gas line was hit by an excavator or a bore machine.

Ms. Jasso provided an update on the damaged fire hydrant and stated that Inframark has fixed the hydrant and is currently waiting for a clean-up crew to come and restore the ground surrounding the hydrant. She stated that the work order has been placed.

Ms. Jasso reported on District drainage issues. She stated that Lone Star Erosion Control has finished televising and cleaning out the Golf Villas storm drain lines on July 24.

Ms. Jasso reported on the HydroAx Update. She stated that HydroAx began work on Monday, August 5, 2024 and were complete by Friday, August 9, 2024. She noted that the work was strictly for storm damage repair. She noted that HydroAx removed the trees and debris that was agreed upon, however, in order not to damage the golf course cart paths, they did not remove the root balls. She reported that HydroAx and another contractor are investigating ways to remove or demolish the root balls without having to use large equipment.

Ms. Jasso reported on Phase 3A G&A Insurance Indemnity Claim. She stated that everything has been to submitted to the representatives and we are waiting to hear back from the representatives.

Ms. Jasso reported on resident issues. She stated that 20007 Fawn Hollow is requesting a bill adjustment and plumber bill reimbursement. She reported that the homeowner called about a leak he suspected was due to the contractors digging near his house. She stated that she and a Texkota representative checked his toilets and determined that two of the homeowner's toilets were leaking. It was the consensus of the Board to decline the reimbursement request. She

discussed other resident issues at 19515 Sandy Shores Dr., 20131 Sunny Shores, 8314 Bunker Bend, 19910 & 19918 Sweetgum Forest Dr.

Upon motion by Director Mielke, seconded by Director Jackson, after full discussion and the question being put to the Board, the Board voted 4-0 to approve the Owner's Representative Monthly Report. Director Whitaker abstained.

8. Determine appropriate economic disincentives against contractor, Texkota Enterprises, with respect to Waterline Replacement Contract Phase 3B. Mr. Bailey reviewed the Texkota letter. Discussion ensued. The President suggested assessing four days of economic disincentives of \$2,000 per day against Texkota and forgoing the liquidated damages. Discussion ensued. He also discussed paying Texkota for their extra work providing water service to the three customers in Harris County Municipal Utility District No. 151. Further discussion ensued concerning whether Texkota had a 3 or 4 day overrun and the Board asked Mr. Bailey to confirm the days allowed for completion of the contract.

Upon motion by Director Mielke, seconded by Director Jackson, after full discussion and the question being put to the Board, the Board voted unanimously to assess economic disincentives against Texkota of \$2,000 per day for four days (subject to verification of contract days), to forego the liquidated damages against Texkota, and to approve a change order to the contract to pay Texkota for extra time providing water service to the three customers in Harris County Municipal Utility District No. 151.

9. **Discuss and take action on Amended and Restated Contract with Hybrid Inspection Services.** The President recognized Ms. Ellison, who presented to and reviewed with the Board the Agreement for Owner's Representative and Community Liaison Services (the "Agreement"), a copy of which is attached hereto as *Exhibit G*. She stated that the Agreement is similar to the contract that was in place for Waterline Replacement, Phase 3B, except the Agreement is for Phase 4 and Ms. Jasso will provide community liaison services concerning both the construction contract and other matters in the District. She noted that additional construction projects can be added to the scope of the Agreement by a motion in the minutes. She reported that the Agreement goes through 2029 and has a 60 days' notice for termination.

Upon motion by Director Mielke, seconded by Director Jackson, after full discussion and the question being put to the Board, the Board voted four in favor and Director Whitaker abstaining, to approve the Agreement.

- 10. **Discuss drainage issues and take any appropriate action.** The President recognized Ms. Jasso, who reviewed televising and drainage maps, copies of which are attached to the Owner's Representative Monthly Report. Mr. Bailey discussed the possibility of building a detention pond near tee box 9 and/or directing storm water flow from the area of The Golf Villas to the Harris County Municipal Utility District No. 151 ditch. He stated that BGE will attempt to meet with Harris County Precinct No. 3 regarding sharing costs.
- 11. Review Engineer's Report, authorize necessary capital projects, authorize capacity commitments, review bids and award construction contracts. The President

recognized Mr. Bailey, who presented to and reviewed with the Board the Engineer's Report, a copy of which is attached hereto as *Exhibit H*.

Mr. Bailey reported on the Annual Tank Evaluations and stated that BGE will start the 2024 annual tank inspections this month. He noted that the galvanized, bolted ground storage tanks at both water plants will likely need to be replaced in the next five years.

Mr. Bailey reported on Waterline Replacement, Phase 3. He stated that the contractor, G&A Boring Direccional, LLC is substantially complete with construction of the revised scope on the project. He presented Pay Estimate No. 11 & Final, which credits against the final payment to the contractor the economic disincentives and the District's cost to finish the project.

Mr. Bailey reported on the Waterline Replacement, Phase 3B, stating that the contractor, Texkota, is complete with work on the project. He noted that there is no pay estimate this month. He presented and recommended for approval Change Order No. 5 in the amount of \$3,860.52 for additional work required to restore water service to the three houses on Pinehurst Trail Drive that are in Harris County Municipal Utility District No. 151 ("No. 151"). He also presented approval of an invoice from Ninyo & Moore in the amount of \$1,977.50 for construction materials testing services.

Mr. Bailey reported on the Waterline Replacement, Phase 4 project, stating that the contractor, Texkota Enterprises, LLC, continues work on the project. He presented and recommended for approval Pay Estimate No. 1 in the amount of \$170,342.10. He also presented Change Order No. 1 and Change Order No. 2 in the amounts of \$25,541.36 and \$12,770.68 for dewatering of bore pits due to the presence of groundwater in the construction areas.

Mr. Bailey reported on the Waterline Replacement, Phase 5 project. He reviewed a proposal for engineering and surveying services. He stated that once authorized, BGE will get started on the initial topo survey and design work. He noted that the total length of water line replacement in Phase 5 will be approximately 14,500 linear feet. It was the consensus of the Board to defer action on the proposal.

Mr. Bailey reported on the Drainage Channel Improvements near the apartments. He stated that the contractor, Solid Bridge Construction, LLC, is complete with work on the project. He presented Pay Estimate No. 3 and Final in the amount of \$159,575.86. He also presented and recommended approval of an invoice from Ninyo & Moore in the amount of \$121.25 for construction materials testing services.

Mr. Bailey reported on the Rehabilitation of Water Plant Tanks. He stated that BGE is finalizing the plans for the rehabilitation of the interior and exterior of the welded steel ground storage tank at Water Plant No. 1 and the 20,000 gallon hydropnuematic tank at Water Plant No. 2. He requested Board authorization to begin advertising the project for bids. He noted that BGE would like to have bid results ready for board approval at the October meeting in preparation for having the rehab work performed this upcoming winter.

Mr. Bailey reported on the 30-foot Sanitary Sewer Line along W. Lake Houston Parkway. He stated that the District and No. 151 share ownership of a 30" gravity sanitary sewer line along

W. Lake Houston Parkway. He reported that No. 151 has televised the segment within their district but not the segment extending into the District. He stated that the No. 151 engineer recommends moving forward with the rehabilitation of the 30" sanitary sewer line. He reported that the agreement between the District and No. 151 states that the District is responsible for maintenance and repair of the 30" line. He presented a proposal for cleaning, televising and evaluating the segment of the 30" sanitary sewer line that lies within the District in preparation for potentially rehabbing the entire line in both districts. Discussion ensued. Director Whitaker stated that he would like to talk further with Mr. Bailey.

Mr. Bailey discussed the Additional Drainage Areas. He reported on the tree removal in the drainage channels. He stated that following Hurricane Beryl, Stuckey's performed a special inspection of the drainage channel and cleared several trees that had fallen. He noted that this additional work is reflected in their monthly invoice. He stated that afterwards, BGE coordinated with a separate contractor (Hydro Ax) to remove and haul off the trees that had been cleared. He presented and recommended approval of an invoice from Hydro Ax in the amount of \$34,500.00. Discussion ensued regarding the work.

Mr. Bailey reported on Point Hole 8 Drainage Repairs. He reported that BGE picked up some survey topo for the swale that crosses from Point Hole 8 through the Point Hole 2 fairway in order to evaluate options for improving drainage and reducing standing water in the area, including along the cart path.

Mr. Bailey reported on the Drainage Channel Outfall to Atascocita Shores. He stated that BGE is evaluating options for cleaning out and desilting the drainage channel between the overflow weir and the Atascocita Shores culvert crossing.

Mr. Bailey reported on Golf Villas, Point Hole 9. He stated that BGE put together an option for making drainage improvements to the existing storm sewer system around Golf Villas, including a proposed detention pond near the tee box on Point Hole 9. He noted that BGE plans to present this idea in more detail at the next meeting.

Mr. Bailey reported on Pinehurst Hole 8. He stated that BGE received a bid from Resha Corporation/Epic Industries in the amount of \$98,936.09 for the drainage improvements around the Pinehurst Hole 8 tee box. He noted that BGE did receive a bid in a lower amount from another contractor, but it was on an earlier bid form with fewer items. He noted that BGE has requested that they update their bid on the latest bid form. Discussion ensued.

Mr. Bailey reported on the EPA Lead and Copper Rule Revisions. He stated that BGE is almost complete with the service line inventory spreadsheet and has a few remaining areas to coordinate with Inframark as part of the service line inventory for the Lead and Copper Rule Revisions. He noted that the service line inventory is required to be submitted to the Texas Commission on Environmental Quality ("TCEQ") by October 16, 2024.

Mr. Bailey reported on the Atascocita Joint Operations Board ("AJOB"). He stated that AJOB will meet next week. He noted that AJOB will move forward soon with the belt press replacement and the belt press building rehabilitation.

Mr. Bailey reported on Development Plan Reviews. He stated that he has had some recent correspondence with a developer and engineer of a potential retail development (Shoreline Square) on the tract at the NE corner of FM1960 and Atascocita Shores Drive. He noted that a site plan with initial utility layout was provided and they have asked about the possibility of running a public water line through the development.

Upon motion by Director Mielke, seconded by Director Jackson, after full discussion and the question being put to the Board, the Board voted unanimously to (1) approve the Engineer's Report; (2) approve Pay Estimate No. 11 & Final for Waterline Replacement, Phase 3; (3) approve the invoice from Ninyo & Moore in the amount of \$1,977.50 for construction materials testing services for Waterline Replacement, Phase 3B; (4) approve Pay Estimate No. 1 in the amount of \$170,342.10 for Waterline Replacement, Phase 4; (5) approve Change Order Nos. 1 and 2 in the amounts of \$25,541.36 and \$12,770.68 for Waterline Replacement, Phase 4; 6) approve Pay Estimate No. 3 & Final in the amount of \$159,575.86 for the Apartment Culverts Project; 7) approve invoice from Ninyo & Moore for construction materials testing for the Apartments Culverts Project in the amount of \$121.25; 8) authorize BGE to advertise for bids on the Rehabilitation of Water Plant Tanks Project; 9) approve invoice from Hydro Ax for the removal of downed trees along the drainage channels in the amount of \$34,500.00; 10) approve the bid from Resha Corporation in the amount of \$98,936.09 for the drainage improvements around the Pinehurst Hole 8 tee box; and 11) authorize Hydro Ax to perform additional cleanup and removal work from Rebawood to the weir at an amount not to exceed \$12,000.

- 12. Consider FM 1960 Widening issues, including change orders and contractor damages. There was no report.
- 13. Discuss and take action in connection with District communications and website. The President stated that he and Director Lopez will get together to work on the website.
- 14. **Other director and consultant reports.** The President reported on the ACIA election. Director Whitaker provided an update on the filter element for the resident with a sediment issue.

THERE BEING NO FURTHER BUSINESS TO COME BEFORE THE BOARD, the meeting was adjourned.

* *

The above and foregoing minutes were passed and approved by the Board of Directors on September 19, 2024.

President, Board of Directors

ATTEST:

Secretary, Board of Directors

HARRIS COUNTY MUNICIPAL UTILITY DISTRICT NO. 132 NOTICE

In accordance with Chapter 551, Texas Government Code, take notice that the Board of Directors of Harris County Municipal Utility District No. 132 will meet in regular session, open to the public, at the **Atascocita Waste Water Treatment Plant, 5003 Atascocita Road, Humble, Texas 77346**, and by teleconference at 3:00 p.m. on **Thursday, August 15, 2024**. Directors, consultants, and the general public may participate in the meeting by attending the meeting at the location listed or dialing the following number: **1-346-248-7799, Meeting Id: 980 6678 1481.**

videoconference meeting. You can join by computer or any smart device with the Zoom app. Join Zoom Meeting:

https://nortonrosefulbright.zoom.us/j/98066781481

At this meeting, the Board will consider the following matters:

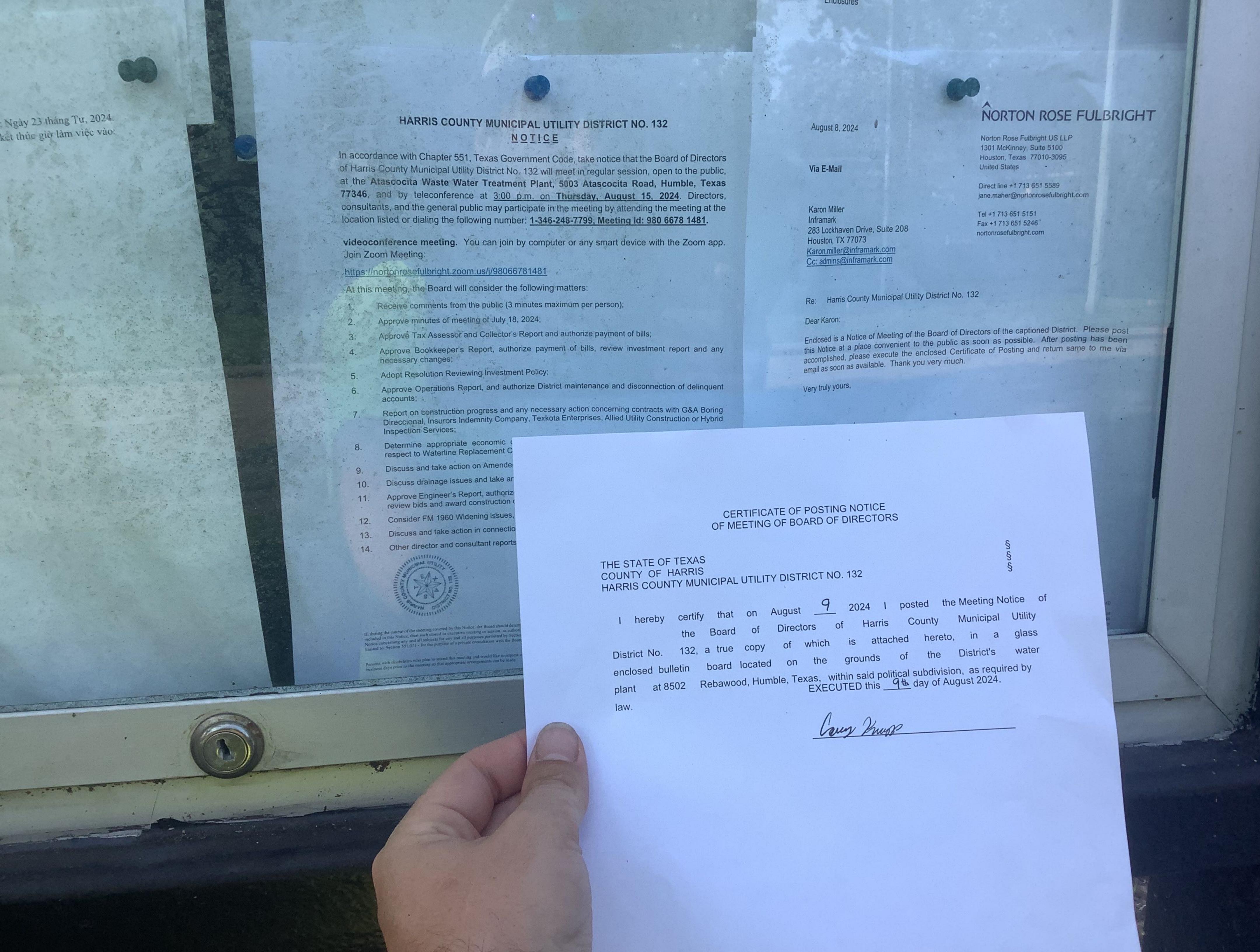
- 1. Receive comments from the public (3 minutes maximum per person);
- 2. Approve minutes of meeting of July 18, 2024;
- 3. Approve Tax Assessor and Collector's Report and authorize payment of bills;
- 4. Approve Bookkeeper's Report, authorize payment of bills, review investment report and any necessary changes;
- 5. Adopt Resolution Reviewing Investment Policy;
- 6. Approve Operations Report, and authorize District maintenance and disconnection of delinquent accounts;
- 7. Report on construction progress and any necessary action concerning contracts with G&A Boring Direccional, Insurors Indemnity Company, Texkota Enterprises, Allied Utility Construction or Hybrid Inspection Services;
- 8. Determine appropriate economic disincentives against contractor, Texkota Enterprises, with respect to Waterline Replacement Contract Phase 3B;
- 9. Discuss and take action on Amended and Restated Contract with Hybrid Inspection Services;
- 10. Discuss drainage issues and take any appropriate action;
- 11. Approve Engineer's Report, authorize necessary capital projects, authorize capacity commitments; review bids and award construction contracts;
- 12. Consider FM 1960 Widening issues, including change orders and contractor damages;
- 13. Discuss and take action in connection with District communications and website;
- 14. Other director and consultant reports; and such other matters as may properly come before it.



If, during the course of the meeting covered by this Notice, the Board should determine that a closed or executive session of the Board should be held or is required in relation to any agenda item included in this Notice, then such closed or executive meeting or session, as authorized by the Texas Open Meetings Act, will be held by the Board at the date, hour, and place given in this Notice concerning any and all subjects for any and all purposes permitted by Sections 551.071-551.084 of the Texas Government Code and the Texas Open Meetings Act, including, but not limited to, Section 551.071 - for the purpose of a private consultation with the Board's attorney on any or all subjects or matters authorized by law.

Persons with disabilities who plan to attend this meeting and would like to request auxiliary aids or services are requested to contact the District's paralegal at (713) 651-5589 at least three business days prior to the meeting so that appropriate arrangements can be made.

Exhibit A 138816586.1



Jane Maher

From: Russell Lambert <russ@texasnetwork.com>

Sent: Thursday, August 8, 2024 5:20 PM

To: Jane Maher

Cc: The Texas Network

Subject: RE: HCMUD No. 132 August Posting

CERTIFICATE OF POSTING OF NOTICE OF PUBLIC MEETING

THE STATE OF TEXAS

8

COUNTY OF HARRIS §

I hereby certify that on the date listed in this email above, that I have posted the notice of public meeting on the website at the following location:

https://www.hcmud132.com/meetings

Russell Lambert

russ@texasnetwork.com

From: Jane Maher < jane.maher@nortonrosefulbright.com>

Sent: Thursday, August 8, 2024 2:48 PM

To: Russell Lambert <russ@texasnetwork.com> **Cc:** The Texas Network <support@texasnetwork.com>

Subject: HCMUD No. 132 August Posting

Hi Russ,

Please post the attached agenda to the website and return the COP at your earliest convenience.

Thanks,

Jane Maher | Senior Paralegal Norton Rose Fulbright US LLP 1550 Lamar Street, Suite 2000, Houston, Texas 77010-4106, United States Tel +1 713 651 5589 | Fax +1 713 651 5246 jane.maher@nortonrosefulbright.com

TAX COLLECTOR'S OATH

Harris County MUD#732
STATE OF TEXAS
COUNTY OF Harris
BRENDA MCLAUGHLIN, BEING duly sworn, states that she is the Tax Collector for the above named taxing unit and that the foregoing contains a true and correct report, accounting for all taxes collected on behalf of said taxing unit during the month therein stated.
Brewallaughlin BRENDA MCLAUGHLIN
SWORN TO AND SUBSCRIBED BEFORE ME, this 12th day of August, 2024. Michelle Guerrero NOTARY PUBLIC, STATE OF TEXAS
(SEAL) MICHELLE GUERRERO Notary ID #11179075 My Commission Expires April 10, 2026
Submitted to Taxing Unit's Governing Body on

HARRIS COUNTY M.U.D. #132 TAX ASSESSOR/COLLECTOR'S REPORT

7/31/2024

Taxes Receivable: 8/31/2023 \$ 62,276.07 Reserve for Uncollectables (34,372.77) Adjustments (<u>2,775.07</u>) \$ <u>25,128.23</u> Original 2023 Tax Levy \$ 541,399.05 Adjustments 28,273.45 569,672.50 Total Taxes Receivable \$ 594,800.73 Prior Years Taxes Collected \$ 3,921.15 2023 Taxes Collected (98.6%) ______561,912.08 565,833.23 Taxes Receivable at: 7/31/2024 \$ 28,967.50 2023 Receivables:

7,760.42

bob leared interests

Debt Service

Maintenance

11111 Katy Freeway, Suite 725 Phone: (713) 932-9011 Houston, Texas 77079-2197 Fax: (713) 932-1150

		Month of 7/2024	Fiscal to Date 6/01/2024 - 7/31/2024
Beginning Cash Balance	\$	67,200.15	70,156.94
Receipts:			
Current & Prior Years Taxes Penalty & Interest Additional Collection Penalty Tax Certificates Refund - due to adjustments Rendition Penalty	_	2,427.34- 33.31 43.68 20.00 2,611.38 1.02	7,354.70- 318.40 278.60 20.00 8,983.24 24.84
TOTAL RECEIPTS	\$	282.05	2,270.38
Disbursements:			
Atty's Fees, Delq. collection CAD Quarterly Assessment Refund - due to adjustments Transfer to General Fund Tax Assessor/Collector Fee Reissue Stale Dated Check Postage/Deliveries Supplies Records Maintenance Copies Mileage Expense Envelopes - May Del Stmts Tax Lien Transfers Positive Pay	_	6,371.86 10,000.00 2,363.76 116.73 276.12 45.00 272.73 56.58 55.80 40.00 25.00	66.93 1,235.00 7,307.70 10,000.00 4,727.52 7.50 371.24 276.12 45.00 272.73 113.16 55.80 40.00 50.00
TOTAL DISBURSEMENTS	(\$	19,623.58)	(24,568.70)
CASH BALANCE AT: 7/31/2024	\$_	47,858.62	47,858.62

Disbursements for month of August, 2024

Check@	Payee	Description	Amount
1365	PBFCM	Atty's Fees, Delq. collection \$	52.79
1366	Ravikrishna LTD Partnership	Refund - due to adjustments	702.14
1367	Verandah Lake Houston LTD	Refund - due to adjustments	1,710.10
1368	Shorey David S & N D	Refund - due to adjustments	58.80
1369	Milburn Denejra L	Refund - due to adjustments	29.86
1370	Robledo Cynthia Jacqueline	Refund - due to adjustments	51.94
1371	Cabrera Pammela N	Refund - due to adjustments	54.53
1372	Bob Leared	Tax Assessor/Collector Fee	2,585.18
TOTAL DIS	BURSEMENTS	\$	5,245.34
Remaining	g Cash Balance	\$	42,613.28

Stellar Bank

HISTORICAL COLLECTIONS DATA

Year	Collections Month Of 7/2024	Adjustments To Collections 7/2024	Total Tax Collections at 7/31/2024	Total Taxes Receivable at 7/31/2024	Collection Percentage
2023	184.04	1,848.98-	561,912.08	7,760.42	98.638
2022		762.40-	547,965.34	3,894.56	99.294
2021			548,424.73	2,877.97	99.478
2020			566,162.50	1,204.87	99.788
019			559,769.74	1,943.37	99.654
018			531,398.56	821.91	99.846
017			566,485.54	453.62	99.920
016			567,764.95	420.21	99.926
015			577,159.26	327.22	99.943
014			596,220.64	336.90	99.944
013			592,701.57	328.57	99.945
012			698,937.26	281.88	99.960
011			987,519.33	554.70	99.944
010 009			1,454,093.59 1,522,906.66	843.09 812.42	99.942 99.947
009				794.53	99.947
007			1,474,164.14 1,439,191.03	619.95	99.946
006			1,280,418.91	618.59	99.952
005			1,774,756.21	688.28	99.961
004			2,007,456.15	164.64	99.992
003			1,898,821.26	786.24	99.959
002			1,765,848.46	170.52	99.990
001			1,702,889.94	176.40	99.990
000			1,606,559.30	191.10	99.988
999			1,508,261.67	199.19	99.987
998			1,418,394.68	202.86	99.986
997			1,439,047.38	211.83	99.985
996			1,404,559.60	219.32	99.984
995			1,351,231.35	223.73	99.983
994			1,272,691.77	214.91	99.983
993			1,190,627.58	212.39	99.982
992			1,118,809.31	211.68	99.981
991			1,064,724.10	199.63	99.981
990			1,010,235.99		100.000
989			1,038,281.57		100.000
988			1,084,280.96		100.000
987			1,084,794.90		100.000
986			1,157,367.54		100.000
985			1,158,289.16		100.000
984			970,629.19		100.000
	(Percentage o	of collections same	period last vear	98.256)

HISTORICAL TAX DATA

Year	Taxable Value	SR/CR	Tax Rate	Adjustments	Reserve for Uncollectibles	Adjusted Levy
2023	802,355,524	11 / 11	.071000	28,273.45		569,672.50
2022	726,131,390	23 / 23	.076000	24,735.00		551,859.90
2021	664,220,047	33 / 33	.083000	71,522.54	20.04	551,302.70
2020	644,779,052	46 / 46	.088000	75,071.78	38.04	567,367.37
2019	624,215,107	50 / 50	.090000	71,004.17	80.31	561,713.11
2018	591,695,143	67 / 67	.090000	36,152.89	305.32	532,220.47
2017	601,697,478	78 / 78	.094300	21,502.73	461.50	566,939.16
2016	591,722,586	85 / 85	.096100	23,844.67	460.36	568,185.16
2015	564,434,011	96/96	.102400	50,432.19	493.84	577,486.48
2014	523,529,946	84 / 84	.114000	68,355.55	266.62	596,557.54
2013	474,682,503	63 / 63	.125000	44,328.86	324.17	593,030.14
2012	451,286,318	56 / 56	.155000	40,300.52	274.77	699,219.14
2011	449,659,888	78 / 78	.220000	131,465.45	1,177.99	988,074.03
2010	434,510,941	01/56	.335000	114,475.12	675.34	1,454,936.68
2009 2008	454,980,097	01 / 51 02 / 67	.335000	132,656.05	464.49 595.67	1,523,719.08
2008	440,463,925		.335000	165,583.65		1,474,958.67
	411,626,399	01/10	.350000	137,381.75	882.02	1,439,810.98
2006 2005	366,374,335	01 / 82 01 / 73	.350000	186,042.05	1,273.32	1,281,037.50
2005	386,345,294 358,713,310	01 / 73	.460000 .560000	149,733.52 196,911.56	1,744.16 1,173.77	1,775,444.49 2,007,620.79
		04/35		257,924.17		
2003 2002	339,570,610	04 / 35	.560000	238,424.45	1,987.94	1,899,607.50
2002	304,739,010 284,211,440	16 / 39	.580000	137,823.36	1,467.17 2,202.30	1,766,018.98 1,703,066.34
2001	247,644,090	15 / 40	.650000	137,023.36	2,202.30	1,703,066.34
2000 1999	223,008,520	11 / 34	.677500	157,047.67	2,457.95	1,508,460.86
1998	206,110,430	32 / 32	.690000	111,247.62		
1996	199,883,920	32 / 32 00 / 00	.720520	68,339.32	3,564.55 944.39	1,418,597.54 1,439,259.21
1996	188,360,160	00 / 00	.746000	99,171.01	387.62	1,404,778.92
1995	177,642,980	00 / 00	.761000	66,551.99	408.58	1,351,455.08
1995 1994	174,220,060	00 / 00	.731000	18,255.63	634.49	1,272,906.68
1993	165,026,400	00 / 00	.722400	1,074.65	1,261.79	1,190,839.97
L993 L992	155,553,340	00 / 00	.722400	197.21	962.10	1,119,020.99
1992	157,621,010	00 / 00	.679000	199.63	1,608.93	1,064,923.73
L990	155,659,125	00 / 00	.650000	199.03	1,547.84	1,004,923.73
L989	159,958,894	16 / 16	.650000	498.61-	952.63	1,010,233.99
L988	155,029,730	18 / 18	.700000	620.55-	306.60	1,084,280.96
1987	155,029,730	00/00	.700000	953.33-	49.21	1,084,794.90
1986	165,338,220	00 / 00	.700000	900.33-	47.41	1,157,367.54
1985	165,336,220	00 / 00	.700000			1,157,367.54
.984	138,661,313	00 / 00	.700000			970,629.19
.984	138,661,313	00/00	. /00000			9/0,629.19

TAX RATE COMPONENTS

Year	Debt Service	Debt Service	Maintenance	Maintenance
	Rate	Levy	Rate	Levy
2023 2022 2021 2020 2019 2018 2017 2016 2015 2014 2013 2012 2011 2010 2009 2008 2007 2006 2005 2004 2003 2002 2001 2000 1999 1998 1997 1996 1999 1989 1989 1988 1987 1986	.009100 .009600 .015900 .027500 .030000 .125000 .240000 .240000 .240000 .250000 .360000 .400000 .400000 .400000 .610000 .637500 .650000 .680000 .710000 .727000 .697000 .699000 .699000 .620000 .670000 .670000	54,709.91 56,759.37 89,668.29 143,906.44 142,327.23 270,665.49 561,405.68 1,091,619.62 1,056,686.79 1,028,436.39 915,026.77 1,389,478.30 1,434,014.82 1,356,862.47 1,217,944.17 1,447,606.39 1,507,873.39 1,419,400.43 1,336,360.02 1,358,319.30 1,336,360.02 1,358,319.30 1,336,987.94 1,213,701.75 1,137,430.20 1,072,395.08 1,017,872.63 963,609.76 990,360.93 1,037,811.82 1,038,303.74 1,107,766.12	.071000 .076000 .083000 .088000 .090000 .090000 .090000 .085200 .086500 .086500 .095000 .095000 .095000 .095000 .100000 .100000 .100000 .160000 .160000 .180000 .040000 .040000 .040000 .040000 .040000 .034000 .034000 .032400 .030000 .030000 .030000 .030000	569,672.50 551,859.90 551,302.70 567,367.37 561,713.11 532,220.47 512,229.25 511,425.79 487,818.19 452,651.10 450,702.91 428,563.65 426,668.35 412,594.00 432,099.46 418,271.88 411,374.59 366,010.73 385,966.19 573,605.97 542,745.03 548,0774.81 255,459.95 98,877.01 89,060.43 82,237.52 80,939.91 67,790.98 60,380,45 59,204.93 53,409.77 46,625.91 47,051.10 46,626.23 47,920.64 46,469.14 46,469.14 49,601.42 49,601.42

Notes:

\$2611.38 - REPORTED AS TAXES COLLECTED ON PRIOR REPORTS.

TRANSFERRED TO REFUND OF ADJUSTMENTS DUE TO CAD
C/R #23, 11. MULTIPLE ACCOUNTS.
2022 762.40

2022 762.40 2023 1848.98

0201-000-0380 4.01 REFUND TO BE ISSUED UPON REQUEST.

Tax Exemptions:	2023	2022	2021
Homestead	.20000	.20000	.20000
Over 65	40,000	40,000	40,000
Disabled	100,000	100,000	100,000

Last Bond Premium Paid:

Payee	Date of Check	Amount
McDonald & Wessendorff	12/13/2023	400.00
01/24/2024 - 01/24/2025		

Adjustment Summary:	2023	
10/2023	/ ROLL 002	34,687.65
11/2023	/ ROLL 003	7,722.49
12/2023	/ ROLL 004	610.81
1/2024	/ ROLL 005	536.11-
2/2024	/ ROLL 006	830.76-
3/2024	/ ROLL 007	2,328.54-
4/2024	/ ROLL 008	2,568.94-
5/2024	/ ROLL 009	689.48-
6/2024	/ ROLL 010	5,944.69-
7/2024	/ ROLL 011	1,848.98-
TOTAL		28,273.45

HARRIS COUNTY M.U.D. #132 Homestead Payment Plans

		Tax	Last Payment	Last Payment	Balance
Account	no.	<u>Year</u>	Amount	<u>Date</u>	<u>Due</u>
*Total	Count 0				
(I) - BLI	Contract	(A) -	- Delinquent	Attorney	Contract

Standard Payment Plans

		Last	Last	
	Tax	Payment	Payment	Balance
Account no.	<u>Year</u>	<u>Amount</u>	<u>Date</u>	<u>Due</u>

*Total Count 0



Myrtle Cruz, Inc.

 $3401\ Louisiana\ St,\ STE\ 400\ . Houston,\ Tx\ 77002-9552\ .\ (713)759-1368\ .\ fax\ 759-1264\ .\ email\ first_last@mcruz.com$

HARRIS CO. MUD # 132

Cash Report for Meeting of August 15th, 2024

GENERAL OPERATING FUND (1620P) : CENTRAL BANK 6009166

Previous cash balance, July 18th, 2024	360,579.51
plus: 1150: water & sewer revenue. plus: 2161: customer meter deposits. plus: 4202: inspection fees. plus: 4300: reg wtr auth revenue. plus: 4330: penalties & interest-svc accts. plus: 06/30 interest. plus: 07/22 HC151 ck 2159. plus: 07/26 HC153 ck 11560. plus: 07/26 City of Houston SPA ck 21091663. plus: 07/30 Accurate Utility ck35815 ref cm195852. plus: 08/15 trf frm Logic TexStar.	3,064.25 2,618.17 112,935.26 4,865.68 690.54 4,161.29 14,159.83 138,345.89
Total Deposits:	675,590.48
less: rev corr 5/24 dep. less: 07/15 dep ret. less: 07/19 dep ret. less: 07/31 serv chrg. less: corr 6/30 rvs dep sb deb.	30,000.00 332.75 802.91 20.00 30,000.00
less checks completed at or after last meeting: 1889 VOID CK 1889 not used 1915 WHCRWA; June billing 1916 Centerpoint Energy; 5 loc 6/21-7/23	
6352 21305 Atascocita 262.30 1917 Hudson Energy; holding	0.00
Beginning cash balance, August 15th, 2024	851,580.40
less checks to be presented at this meeting: 1919 Tim Stine; 07/18,7/16 director fees	408.19
1920 Michael Whitaker; 07/18 director fees	204.09
6514 payroll taxes 16.91- 1921 Gregg Mielke; 07/18 director fees	204.09
1922 Joey Lopez; 07/18 Director fees/exp	204.09
1923 Clifford Jackson; 07/18 director fees	204.09
1924 Norton Rose Fulbright US LLP; 9495547735 thr 07/31	6,092.47 2,991.35

Exhibit C

HARRIS CO. MUD # 132

Cash Report for Meeting of August 15th, 2024 Page: 2	
6340 office expenses 191.35 1926 Inframark LLC; 130993 Oper Jul 2024	16,748.01
6235 r&m-lift station1 12,617.95 6235 r&m-lift stations 2,031.21 6235 r&m - sewer 2,599.05 6135 r&m - water 35,654.21 6135 r&m - water plant 8,405.73 6275 inspections 2,260.47 6342 chemicals WP 2,647.92 6324 laboratory fees 986.70 6332 administrative 493.63	07,030.87
6201 schedule C cost 23,911.05	
1930 BGE Inc; 3130/3615/3899/3900/3901/3911/4755	18,895.12 50,266.94
1931 Ninyo & Moore; inv 290183/184 apt culv repl/wtrln rpl ph3 6335 wtrln repl ph 3 1,977.50 6335 apt culvert repl 121.25	2,098.75
1932 Hybrid Inspection Services; inv 3088-91 wtrln repl ph3B&4 6335 wtrln repl 3B 5,500.00 6335 wtrln repl 3B 4,500.00 6335 wtrln repl 4 4,000.00	19,000.00
1933 McCall Gibson Swedlund Barfoot PLLC; 5/31/24 intrm Audit 1934 Solid Bridge Construction; payest 3-final Apartment culvert. 1935 Texkota Enterprises LLC; payest 1 wtrln rpl ph 4 1936 TXU Energy; 5 acts 6/24-7/24	15,000.00 159,575.86 170,342.10 12,098.40
1938 CenterPoint Energy; act @ 5 locations	
previous cash balance 360,579.51 07/01-07/31 16 receipts 675,590.48 21 current checks < 604,298.88 > other disbursements < 184,589.59 > ending cash balance	247,281.52
TIME DEPOSIT INVESTMENTS: Veritex Bank; 8/20/2023 due 8/20/2024 @5.39% Bank of Brenham; 3/9/24 due 9/7/24 @5.26% Wallis State Bank; 3/8/24 due 3/8/25 @5.25% Independent Bank; 7/4/2024 due 7/4/2025 @5.15% previous balance 237,000.00 interest earned 6,483.38	230,000.00 236,941.63 230,000.00 243,483.38

HARRIS CO. MUD # 132

Cash Report for Meeting of August 15th, 2024 Page: 3

6,695,942.32

7,843,391.27 10,000.00 32,976.06 250,000.00previous investments deposits interest transfers

ending investments 7,636,367.33

GENERAL OPERATING FUNDS AVAILABLE August 15th, 2024 \$7,883,648.85 _____

Operating Budget for Fiscal Year Ending 5/31/2025 Comparison as of 8/15/24 Recap of Revenues and Expenditures

JULY 2024

August 15, 2024 report

						2 months	
	Cı	irrent Period	79	Annual	Fiscal	Year-to-Date	
REVENUES	Actual	Budget	Variance	Budget	Actual	Budget	Variance
Operating Revenue	344,306.86	460,500	(116,193)	5,530,000	844,999.96	905,000	(60,000)
Water Revenue	5,358.05	70,000	(64,642)	840,000	84,677.92	140,000	(55,322)
Sewer Revenue	54,480.86	55,000	(519)	660,000	109,419.36	110,000	(581)
Surface Water Conversion	112,935.26	150,000	(37,065)	1,400,000	213,581.76	270,000	(56,418)
Shared LS(#1)	18,321.12	6,500	11,821	78,000	112,610.96	13,000	99,611
Penalty & Interest	4,865.68	7,000	(2,134)	84,000	10,099.26	14,000	(3,901)
Maintenance Taxes	10,000.00	20,000	(10,000)	545,000	10,000.00	20,000	(10,000)
Strategic Partnership Rev	138,345.89	152,000	(13,654)	1,923,000	304,610.70	338,000	(33,389)
Miscellaneous	0.00	0	0	0	0.00	0	0
Non-Operating Revenue	36,284.77	32,500	3,785	376,000	69,010.12	63 000	
Taps & Inspections	2,618.17	2,500	118	30,000	5,358.17	63,000	6,010
Interest Income	33,666.60	30,000	3,667	346,000	63,651.95	5,000	358
Miscellaneous	0.00	0	3,007	0-0,000	0.00	58,000 0	5,652 0
					0.00		
TOTAL REVENUES	380,591.63	493,000	(112,408)	5,906,000	914,010.08	968,000	(53,990)
	0:	mant Davia d					
EXPENDITURES		rrent Period		Annual		Year-to-Date	
EXPENDITURES	Actual	Budget	Variance	Budget	Actual	Budget	Variance
Operating	245 074 40	400.000					
District Management	345,971.16	402,026	56,055	4,302,512	616,827.35	778,932	162,105
District Management District Consultants	3,276.80 57,900.32	2,300	(977)	78,332	9,356.36	8,580	(776)
District Consultants District Operations	284,794.04	49,300	(8,600)	450,600	93,816.80	84,100	(9,717)
Non-Operating	358,006.65	350,426	65,632	3,773,580	513,654.19	686,252	172,598
rion operating	330,000.03	182,000	(176,007)	4,224,000	417,315.22	316,500	(100,815)
TOTAL EXPENDITURES	703,977.81	584,026	(119,952)	8,526,512	1,034,142.57	1,095,432	61,289
		•	(,,	0,000,000	1,001,112.01	1,000,402	01,209
SURPLUS OR (DEFICIT)	(323,386.18)	(91,026)	(232,360)	(2,620,512)	(120,132.49)	(127,432)	7,300
Net Operating Income	(1,664.30)	58,474	(60,138)	1,227,488	228,172.61	126,068	102,105
Net Non-Operating Income	(321,721.88)	(149,500)	(172,222)	(3,848,000)	(348,305.10)	(253,500)	(94,805)
					,	, , , , , ,	(- 1,2-2)
		() ii	idicates an unfavoi	rable variance			
Beginning Balance	8,203,970.78				7,975,897.09		
Net Surplus or (Deficit)	(323,386.18)				(120,132.49)		
Deposits Received	3,064.25						
Deposits Refunded	0.00				4,114.25		
TxDOT Reimbursement	0.00				(605.00)		
Insurers Indemnity					0.00		
MUD 151/153 Reimb (FM 1960)	0.00				0.00		
	0.00			_	24,375.00		
Ending Balance	7,883,648.85				7,883,648.85		
Cash Report Balance	7 000 040 05		0.00				
Customer Deposits	7,883,648.85		0.00				
	221,741.30						
Operating Reserve	2,000,000.00						
Capital Projects Reserve	2,500,000.00						
Debt Service Reserve	0.00						
Not Funda Available							
Net Funds Available	3,161,907.55						

Operating Budget for Fiscal Year Ending 5/31/2025 Comparison as of 8/15/24 Breakout of Expenditures

						2 months	
	1	urrent Period		Annual		Fiscal	Year-to-Date
EVENDITUES	Actual	Budget	Variance	Budget	Actual	Budget	Variance
EXPENDITURES							
DISTRICT MANAGEMENT Director Fees	3,276.80	2,300.00	(977)	78,332		8,580	(776)
Payroll Tax	1,989.00 -152.17	1,700.00 600.00	(289)	21,100	5,304.00	4,200	(1,104)
Election Expense	0.00	0.00	752 0	1,482 0	236.67	380	143
Travel Expenses/Registration	1,439.97	0.00	(1,440)	10,000	0.00 3,815.69	0 4,000	0
Membership Dues	0.00	0.00	(1,440)	750	0.00	4,000	184 0
Insurance & Bonds	0.00	0.00	0	45,000	0.00	0	0
DISTRICT CONSULTANTS	57,900.32	49,300.00	(9.600)	450,600	02 046 00	04.400	
Legal Fees	6,092.47	11,000.00	(8,600) 4,908	132,000	93,816.80 14,156.79	84,100 22,000	(9,717)
Auditing Fees	15,000.00	14,500.00	(500)	19,000	15,000.00	14,500	7,843 (500)
Engineering - General	21,762.47	9,000.00	(12,762)	122,000	34,821.68	18,000	(16,822)
Accounting Fees	2,800.00	2,800.00	0	33,600	5,700.00	5,600	(100)
Operator	12,245.38	12,000.00	(245)	144,000	24,138.33	24,000.00	(138)
Operator Fees - General	12,245.38	12,000.00	(245)	144,000	24,138.33	24,000	(138)
Operator Fees - Special	0.00	0.00	0	0	0.00	0	0
DISTRICT OPERATIONS	284,794.04	350,426.00	65,632	3,773,580	513,654.19	686,252	172,598
Repairs and Maintenance	61,308.15	85,000.00	23,692	1,020,000	137,660.57	170,000	32,339
R&M - Water Plant	8,405.73	15,000.00	6,594	180,000	19,456.47	30,000	10,544
R&M - Water Distribution	35,654.21	40,000.00	4,346	480,000	76,232.18	80,000	3,768
R&M - Wastewater Collection	17,248.21	25,000.00	7,752	300,000	41,971.92	50,000	8,028
R&M - Storm Water Collection R&M - General	0.00	5,000.00	5,000	60,000	0.00	10,000	10,000
Atascocita Central Plant	0.00	0.00	0	0	0.00	0	0
Purchased Sewer Service "B"	62,268.46	61,491.00	(777)	879,690	124,136.29	122,982	(1,154)
Purchased Sewer Service "C"	38,357.41 23,911.05	38,334.00 23,157.00	(23)	460,000	76,714.82	76,667	(48)
Major Repairs / Adjustments	0.00	0.00	(754) 0	277,890 141,800	47,421.47	46,315	(1,106)
R&M - Shared Lift Stations **	0.00	3,100.00	3,100	37,200	0.00 7,033.04	0	0
Laboratory Fees	986.70	600.00	(387)	7,200	1,745.70	6,200 1,200	(833)
Chemicals	2,647.92	4,500.00	1,852	54,000	2,647.92	9,000	(546) 6,352
Permits & Assessments	0.00	0.00	0	13,900	0.00	0	0,332
WHCRWA	119,250.50	172,000.00	52,750	1,522,000	189,876.50	335,000	145,124
Utilities	14,229.58	11,700.00	(2,530)	131,600	14,474.29	23,400	8,926
Office Expense, Postage	5,207.61	5,000.00	(208)	62,500	9,979.76	10,000	20
District Communications	0.00	330.00	330	3,960	0.00	660	660
Drainage Channel Maint(Stuckey's) Miscellaneous (ww2)	18,895.12 0.00	6,705.00 0.00	(12,190)	41,530	26,100.12	7,810	(18,290)
	0.00	0.00	0	0	0.00	0	0
NON-OPERATING Cost of Taps and Inspections	358,006.65	182,000	(176,007)	4,224,000	417,315	316,500	(100,815)
Major Projects	2,260.47 327,241.71	1,500.00 110,000.00	(760)	18,000	7,391.49	3,000	(4,391)
Waterline Replacement Ph. 3	1,977.50	0.00	(217,242)	3,690,000 0	361,066.26	220,000	(141,066)
Waterline Replacement Ph. 3B	-13,775.00	70,000.00	(1,978) 83,775	140,000	4,903.75 -13,775.00	140,000	(4,904)
Waterline Replacement Ph. 4	179,342.10	0.00	(179,342)	2,750,000	179,342.10	140,000	153,775
San. Swr. Repair (Pine Green Lane)	0.00	0.00	0	2,700,000	0.00	0	(179,342)
Apartment Culvert Pipe Replacement	159,697.11	40,000.00	(119,697)	80,000	159,697.11	80,000	0 (79,697)
Water Plant Rehab	0.00	0.00	0	320,000	5,201.25	0	(5,201)
San. Swr. Repairs (Other)	0.00	0.00	0	200,000	0.00	0	0
FM 1960 Utility Relocation Drainage Channel De-Silt	0.00	0.00	0	0	0.00	0	0
Engineering on Major Projects	0.00	0.00	0	200,000	25,697.05	0	(25,697)
Waterline Replacement Ph. 3	28,504.47 0.00	70,500.00	41,996	516,000	48,857.47	93,500	44,643
Waterline Replacement Ph. 3B	4,051.83	0.00 10,000.00	0	0	0.00	0	0
Waterline Replacement Ph. 4	19,358.08	8,000.00	5,948	20,000	4,051.83	20,000	15,948
Waterline Replacement Ph. 5	0.00	35,000.00	(11,358) 35,000	96,000 215,000	31,172.70	16,000	(15,173)
San. Swr. Repair (Pine Green Lane)	0.00	0.00	33,000	215,000	0.00	35,000 0	35,000
Point Hole 2 Drainage Channel Repair	0.00	0.00	0	Ö	0.00	0	0
Apartment Culvert Pipe Replacement	2,574.56	5,000.00	2,425	10,000	2,574.56	10,000	7,425
Lift Station No. 1 Driveway	0.00	0.00	0	0	0.00	0	0
Water Plant Rehab	2,520.00	7,500.00	4,980	75,000	11,058.38	7,500	(3,558)
San. Swr. Repairs (Other) Drainage Channel De-Silt	0.00	5,000.00	5,000	50,000	0.00	5,000	5,000
Brainage Ghaillei De-Sill	0.00	0.00	0	50,000	0.00	0	0
TOTAL EXPENDITURES	703,977.81	584,026.00	(119,952)	8,526,512	1,034,142.57	1,095,432	Z1 200
	•	,,-	(,)	-,0-0,012	.,007,172.07	1,090,432	61,289

HARRIS COUNTY M.U.D. # 132
Total Actuals for year end 5/31/2025
Recap of Revenues and Expenditures

TOT LANGE CARRIED	Not Funds Available	Debt Service Reserve	Capital Projects Reserve	Operating Reserve	Customer Deposits On File	Cash Report Balance	Ending Cash Report Balance	MUD 151/153 Reimb (FM 1960)	Insurers Indemnity	IXDOI Reimbursement	Deposits Refunded	Deposits Received	SURPLUS OR (DEFICIT)	Beginning Balance	IO AL EXPENDITURES	TOTAL REVENOES	TOTAL REVENUES	Miscellaneous	Interest Income	Taps & Inspections	Non-Operating Revenue	Miscellaneous	Strategic Partnership Rev	Maintenance Taxes	Penalty & Interest	Shared Lift Station (#1)	Surface Water Conversion	Sewer Revenue	Water Revenue	Operating Revenue	REVENUES
3,402,229	3 100 000	0	2 500 000	2 000 000	221,741	8,203,971	8,203,971	24,375	0	0	(605)	1,050	203,254	7,975,897	330,165	233,410	7333	0	280 06	2 740	32.725	0	166,265	0	5,234	94,290	100,647	54,939	79,320	500,693	Actuals
3,161,908	2 2000	000,000	2 500 000	2 000 000	221,741	7,883,649	7,883,649	0	0	0	0	3,064	(323,386)	8,203,971	703,978	380,592	500	0	33 666 60	2618	36 285	0	138,346	10,000	4.866	18,321	112,935	54,481	5,358	344,307	Actuals
3,149,338		1,000,000	2 500 000	2 000 000	234,311	7,883,649	7,883,649						0	7,883,649	0	c	,			•	-									0 Vinguet	
3,159,801		000,000	2,500,000	3 000 000	223.848	7,883,649	7,883,649						0	7,883,649	0	0	,			•	5									סקטיפוויספו	Actuals
3,159,741	c	2,000,000	2,000,000	3 000 000	223,908	7,883,649	7,883,649						0	7,883,649	0	0				c	•									סרוסמפו	Actuals
3,159,086	c	2,300,000	2,000,000	3 000 000	224 563	7,883,649	7,883,649							7,883,649	0	0				C	•									0 INOVERTIBED	
3,158,439	0	2,300,000	2,000,000	1,000	225 210	7.883.649	7,883,649						0	7,883,649	0	0				C	•									December	Actuals
3,158,439	0	2,500,000	2,000,000	000000	225 210	7.883.649	7,883,649						0	7.883.649	0	0				C	,								•	January	Actuals
3,158,830	0	2,500,000	2,000,000	224,019	224 810	7 883 649	7,883,649					,	0	7.883.649	0	0				0	•								6	February	Actuals
3,158,380	0	2,500,000	2,000,000	802,622	225 250	7 883 649	7,883,649					,	0,000,0	7 883 649	0	0				0	•									March	Actuals
3,160,649	0	2,500,000	2,000,000	223,000	222,000	7 883 640	7,883,649					,	0	7 883 640	0	0				0									c	April	Forecast
3,160,649	0	2,500,000	2,000,000	223,000	222,000	7 883 6/0	7,883,649					•	0+0,000,0	7 883 640	0	0				0									6	May	Forecast
3,160,649	0	2,500,000	2,000,000	223,000	7,000,049	7 883 640	7,883,649	24.375	o (0	4, I I I	(120,132)	(130, 133)	7 075 807	1,034,143	914.010		63,652 0	5,358	69,010	c	304,011	304,000	360,01	112,511	213,582	109,418	84,678	845,000	Actuals	Total

Cost of Taps and Inspections Major Projects Waterline Replacement Ph. 3 Waterline Replacement Ph. 3B Waterline Replacement Ph. 4 San. Swr. Repair (Pine Green Lar Apartment Culvert Pipe Replacem Water Plant Rehab San. Swr. Repairs (Other) FM 1960 Utility Relocation Drainage Channel De-Silt	Major Kepairs / Adjustments Shared Lift Stations Operations Laboratory Fees Chemicals Permits & Assessments WHCRWA Utilities Office Expense, Postage District Communications Drainage Channel Maintenenace Miscellaneous* NON-OPERATING	R&M - Water Plant R&M - Water Distribution R&M - Water Distribution R&M - Wastewater Collection R&M - Storm Water Collection R&M - General Atascocita Central Plant Purchased Sewer Service "B" Purchased Sewer Service "C"	Auditing Fees Auditing Fees Engineering Fees Accounting Fees Operator Operator Fees - General Operator Fees - Special DISTRICT OPERATIONS	Director Fees Payroll Tax Election Expenses Travel Expenses/Registration Membership Dues Insurance & Bonds DISTRICT CONSULTANTS	EXPENDITURES DISTRICT MANAGEMENT
5,131 33,825 2,926 0 0 0 0 0 0 5,201 0 5,201 0 0 5,201 0 0 5,201	7,033 759 0 0 70,626 245 4,772 0 7,205 0	11,051 40,578 24,724 0 61,868 38,357 23,510	13,059 2,900 11,893 11,893 0 228,860	3,315 389 0 2,376 0 0 0 35,916	Actuals June 6,080
2,260 327,242 1,978 (13,775) 179,342 0 159,697 0 0 0 0	2,648 0 119,251 14,230 5,208 0 18,895 0	8,406 35,654 17,248 0 0 62,268 38,357 23,911	15,000 21,762 2,800 12,245 12,245 0 0 284,794	1,989 (152) 0 1,440 0 0 0 57,900	Actuals July 3,277
0	•	•	0 0	0	Actuals August
0	•	0 6	0 0	0	Actuals September
0	•	0 0		0	Actuals October
0	•	0		0	Actuals November
	•	•		0	Actuals December
0	0	•		0	Actuals January
0	•			0	Actuals February
0	•	0 6		0	Actuals March
•	•	0 0		0	Forecast April
9		9		0	Forecast May
7,391 361,066 4,904 -13,775 179,342 0 159,697 5,201 0 0 25,697	7,033 1,746 2,648 0 0 189,877 14,474 9,980 0 26,100 0 417,315		40		Total Actuals 9,356

HARRIS COUNTY M.U.D. # 132
Total Actuals for year end 5/31/2025
Breakout of Expenditures

TOTAL EXPENDITURES	Drainage Channel De-Silt	San. Swr. Repairs (Other)	Water Plant Rehab	Lift Station No. 1 Driveway	Apartment Culvert Pipe Replacem	Point Hole 2 Drainage Channel Re	San. Swr. Repair (Pine Green Lar	Waterline Replacement Ph. 5	Waterline Replacement Ph. 4	Waterline Replacement Ph. 3B	Waterline Replacement Ph. 3	Engineering on Major Projects	EXPENDITURES	
330,165	0	0	8,538	0	0	0	0	0	11,815	0	0	20,353	June	Actuals
703,978	0	0	2,520	0	2,575	0	0	0	19,358	4,052	0	28,504	July	Actuals
0												0	August	Actuals
0												0	September	Actuals
0													October	Actuals
0												0	November	Actuals
0													÷	Actuals
0												0	January	Actuals
0											(0	February	Actuals
0											(_	March	
0											(April	
0											C		May	
1,034,143		1,000	11 058	1,010	2 575	.		0,,,,	31 173	4 0 5 2	70,007	48 857	Actuals	Total

HC MUD 132 - City of Houston SPA Revenue

2013-2014	\$1,474,848.66
2014-2015	\$1,371,303.15
2015-2016	\$1,662,643.30
2016-2017	\$1,689,937.27
2017-2018	\$1,789,328.31
2018-2019	\$1,744,214.82
2019-2020	\$1,748,787.95
2020-2021	\$1,782,888,63

2021-2022 2022-2023

				2022-2023			
Report date	Chck date	SPA date	<u>Amount</u>	Report date	Chck date	SPA date	Amount
7/15/2021	6/8/21	Mar 2021	211,645.44	7/21/2022	6/21/22	Mar 2022	187,227,61
8/19/2021	7/12/21	Apr 2021	149,631.07	8/18/2022	7/25/22	Apr 2022	163,776,77
9/16/2021	8/9/21	May 2021	165,594.24	9/15/2022	8/16/22	May 2022	165,059.90
10/21/2021	9/9/21	Jun 2021	192,436.73	10/20/2022	9/20/22	Jun 2022	185,091,56
11/18/2021	10/11/21	Jul 2021	158,767.15	11/17/2022	10/17/22	Jul 2022	157,038.12
12/16/2021	11/3/21	Aug 2021	154,121.05	12/15/2022	11/21/22	Aug 2022	146,781.64
1/20/2022	12/9/21	Sept 2021	185,353.35	1/19/2023	12/21/22	Sep 2022	174,062.53
2/17/2022	1/7/22	Oct 2021	146,207.46	1/19/2023	1/13/23	Oct 2022	146,675.28
3/17/2022	2/9/22	Nov 2021	169,434.08	3/16/2023	2/14/23	Nov 2022	154,223.00
3/17/2022	3/8/22	Dec 2021	223,561.46	4/20/2023	3/21/23	Dec 2022	215,015.95
4/21/2022	4/7/22	Jan 2022	136,107.46	5/18/2023	4/18/23	Jan 2023	137,843.06
6/16/2022	5/27/22	Feb 2022	140,032.35	6/15/2023	5/30/23	Feb 2023	140,758.23
	Total		\$2,032,891.84		Total		\$1,973,553.65

2023-2024				2024-202	25			
Report date	Chck date	SPA date	<u>Amount</u>	Report o	late	Chck date	SPA date	Amount
7/20/2023	6/14/23	Mar 2023	184,962.12	7/18/2	024	6/13/24	Mar 2024	166,264.81
8/17/2023	7/14/23	Apr 2023	140,186.61	8/15/2	024	7/26/24	Apr 2024	138,345,89
9/21/2023	8/17/23	May 2023	157,713.50					100,010.00
10/19/2023	9/18/23	June 2023	174,805.56					
11/16/2023	10/17/23	July 2023	146,198.41					
12/21/2023	11/21/23	Aug 2023	149,911.73					
1/18/2024	12/21/23	Sep 2023	159,318,39					
2/15/2024	1/12/24	Oct 2023	138,877.26					
3/21/2024	2/20/24	Nov 2023	148,995.19					
4/18/2024	3/13/24	Dec 2023	202,335,51					
4/18/2024	4/10/24	Jan 2024	127,869.03					
6/20/2024	5/15/24	Feb 2024	138,309.02					
	Total		\$1,869,482.33		•	Total		\$304,610.70

Total Collected \$19,444,490.61

HC MUD #132 Utility Costs

Fiscal Year 2024

Electric Hudson Energy

Period	Total Usage kwh	Distribution Pass Through	Total Due Amount
5/24/23 - 6/23/23	100,807	5,159.93	9,558.23
6/23/23 - 7/25/23	127,023	5,705.22	11,871.11
7/25/23 - 8/23/23	139,642	5,763.96	12,107.87
8/23/23 - 9/22/23	133,370	6,266.39	12,978.36
9/22/23 - 10/23/23	118,140	6,351.55	12,870.70
10/23/23 - 11/21/23	89,536	5,816.22	9,734.42
11/21/23 - 12/26/23	103,833	6,221.73	10,712.55
12/26/23-1/26/24	95,722	6,369.51	10,507.70
1/26/24-2/26/24	84,160	6,226.69	9,866.11
2/26-3/26/24	82,749	5,798.72	9,423.51
3/26-4/25/24	90,784	6,594.45	10,594.86
4/25-5/24/24	93,515	6,598.95	10,629.50
	1,259,281	72,873.32	130,854.92

		Annual Cost \$		(Cents / kwh	
kWh	Energy	Distribution	Total	Energy	Distribut	Total
1,259,281	\$57,982	\$72,873	\$130,855	4.60	5.79	10.39



Water District Bookkeeping

8/15/2024

Billing JULY 2024

HARRIS COUNTY MUNICIPAL UTILITY DISTRICT # 132

PRORATA SHARE OF COSTS FOR 8411 FM 1960 E LIFT STATION #1

Billing for invoices p	aid through cash reports for:	HC #132	HC #151	HC #153	Total	1
JULY 2024				•		•
End of Fiscal Year 5/31/25		2,058	380	1,292	3,729	Connections
		55.18%	10.18%	34.64%	100.00%	
	<u>UTILITIES</u>					CK#
	Hudson Energy @8411 FM1960E	0.00	0.00	0.00	0.00	
6/24-7/24/24	TXU Energy @8411 FM1960E	1,301.71	240.15	817.17	2,359.03	1936
6/21-7/23/24	CenterPoint @8411 FM1960E 6989363-4	149.86	27.65	94.08	271.58	
	CenterPoint @8411 FM1960E 6989363-4	0.00	0.00	0.00	0.00	
	<u>OPERATIONS</u>					
JULY	Repairs and Maintenance LS1/ST	6,962.58	1,284.51	4,370.86	12,617.95	1927
	Repairs and Maintenance LS1/ST	0.00	0.00	0.00	0.00	
		0.00	0.00	0.00	0.00	
	LIFT STATION 1 SITE IMPR PROJECT					
	Ninyo & Moore	0.00	0.00	0.00	0.00	
	C3 Constructors	0.00	0.00	0.00	0.00	
	BGE Inc - Engineering	0.00	0.00	0.00	0.00	
	BGE Inc - Engineering	0.00	0.00	0.00	0.00	
	Brick Restoration Inc	0.00	0.00	0.00	0.00	
		0.00	0.00	0.00	0.00	
	CURRENT BALANCE DUE	8,414.16	1,552.30	5,282.10	15,248.56	
	PRIOR BALANCE DUE		0.00	0.00		
	TOTAL BALANCE DUE	[1,552.30	5,282.10		

Please make your check payable to: Harris County MUD #132 c/o Myrtle Cruz, Inc 3401 Louisiana Street Ste 400 Houston, TX 77002-9552

If you have any questions, please don't hesitate to call or email: Karrie Kay, bookkeeper for the district 713-759-1368 x125 karrie kay@mcruz.com

HC MUD 132 TexStar Logic Rate Sheet

	\sim	^	10	-		_
L	u	u	IC.	u	ĸ	G

Report date	Rate	Net.Asset.Value.	Interest	Deposits	Withdrawals	Account Balance	Market Balance
2016 AVG/Total	0.6951	1.000280	\$0.00	\$2,157,027.62	-\$377,981.89	\$1,779,045,73	\$1,779,492.27
2017 AVG/Total	1.1643	1.020593	\$0.00	\$1,544,156.21	\$0.00	\$3,323,201.94	\$3,908,750.12
2018 AVG/Total	2.0575	1.275583	\$0.00	\$2,303,394.52	\$0.00	\$5,626,596.46	\$7,314,575.40
2019 AVG/Total	2.3387	1.150061	\$0.00	\$1,149,687.06	\$1,546,381.64	\$8,322,665.16	\$8,323,214.46
2020 AVG/Total	0.7475	1.000779	\$0.00	\$569,625.62	-\$2,524,678.87	\$6,367,611.91	\$8,323,214,46
2021 AVG/Total	0.0570	1.000075	\$0.00	\$3,883.21	-\$1,260,000.00	\$5,111,495.12	\$5,111,878.48
2022 AVG/Total	1.7105	0.999612	\$81,072.64	\$1,507,344.61	-\$225,000.00	\$6,474,912.37	\$6,474,575.67
Current Year							
1/31/2023	4.5538	1.000115	\$48,017.52	\$200,000.00	\$0.00	\$6,722,929.89	\$6,723,703.03
2/28/2023	4.7387	1.000222	\$0.00	\$205,000.00	\$0.00	\$6,927,929.89	\$6,929,467.89
3/31/2023	4.8163	0.999851	\$24,794.96	\$30,000.00	\$0.00	\$6,982,724.85	\$6,981,684,42
4/30/2023	4.9970	0.999911	\$57,271.74	\$10,000.00	\$0.00	\$7,049,996.59	\$7,049,369,14
5/31/2023	5.1866	0.999755	-\$4,931.95	\$0.00	-\$300,000.00	\$6,745,064.64	\$6,743,412.10
6/30/2023	5.2554	0.999836	\$31,033.80	\$10,000.00	-\$260,000.00	\$6,526,098,44	\$6,525,028.16
7/31/2023	5.2985	0.999922	\$29,943.53	\$0.00	-\$600,000.00	\$5,956,041.97	\$5,955,577.40
8/31/2023	5.4721	1.000032	\$30,358.22	\$27,444.14	\$0.00	\$6,013,844,33	\$6,014,036.77
9/30/2023	5.5168	1.000053	\$29,302.81	\$0.00	\$0.00	\$6,043,147,14	\$6,043,467.43
10/31/2023	5.5432	1.000208	\$27,401.89	\$0.00	\$0.00	\$6,070,549.03	\$6,071,811.70
11/30/2023	5.5598	1.000490	\$28,575.28	\$0.00	\$0.00	\$6,099,124.31	\$6,102,112.88
12/31/2023	5.5541	1.000512	\$27,871.35	\$40,000.00	\$0.00	\$6,166,995,66	\$6,170,153.16
1/31/2024	5.5102	1.000240	\$28,919.70	\$130,000.00	\$0.00	\$6,325,915.36	\$6,327,433.58
2/29/2024	5.4812	1.000100	\$29,285.88	\$285,000.00	\$0.00	\$6,640,201.24	\$6,640,865.26
3/31/2024	5.4733	0.999964	\$28,105.02	\$40,000.00	\$0.00	\$6,708,306.26	\$6,708,064,76
4/30/2024	5.4544	0.999930	\$31,082.19	\$10,000.00	-\$850,000,00	\$5,899,388.45	\$5,898,975,49
5/31/2024	5.4208	0.999941	\$30,237.16	\$0.00	\$0.00	\$5,929,625.61	\$5,929,275.76
6/30/2024	5.4105	1.000030	\$29,824.03	\$950,000.00	\$0.00	\$6,909,449.64	\$6,909,656.92
7/31/2024	5.4031	1.000275	\$26,492.68	\$10,000.00	-\$250,000.00	\$6,695,942.32	\$6,697,783.70
						+-,,0 12.02	40,00.,.00.70

13

6,697,783.7(6,695,942.32	(213,507.32)	0.00	6,909,656.92		6,909,449.64	5.4031%	
6,697,783.70	1.000275	6,695,942.32	(213,507.32)	0.00	0,909,656.92	1.00003	0,909,449.04	5.405170	or rogic (revotal)
MAINEL	N.7. V.	DOON	(,,,,,,,,,,,,,,,,,,,,,,,,,,,,,,,,,,,,,,		0 000 050 00		6 000 440 64	E 10310/	OP Logic (TeySter)
Morko+	200	Rook	(Withdrawals)	Market Value	Market	N.A.V.	Book		Tund
riod	Ending Value for Period	Ending	Deposits or	Gain (Loss) to		Beginning value for Period	Beginni	Nate	ווואפטווופות ריסטוט
								Deta	Invoctment Deale
	113112024	5		•		0	•		AAAm
1	712412024	\$	7/1/2024	3	Prepared for the reporting period ("Period") from	reportina pe	Prepared for the		Harris County MUD #132
2			į						Report for

total investments 5.3614%	5.1281%	A Independent Bank 5.15%		Edesendent Best	Lone Star Capital Book	OA Wallis State Rank	OA Bank of Brenham 5.26%		Vocitor Book	Certificates of Deposits
8,329,874.65	1,420,425.01	243,483.38	240,000.00	240,000.00	240,000.00	230,000,00	236,941.63	230,000.00	Value	Purchase
366	366	365	182	366	000	305	182	366	Days	Term in
8,117,024.07	1,207,367.15	0.00	246,401.10	245,594.63	233,604.45	222 004 45	240.834.22	240,732.75	for Period	Begin Value
5,214.90	5,214.90	964.51	183.40	930.03	1,025.55	1,000	1 058 51	1,052.90	this period	Interest accrued
(216,608.44)	(3,101.12)	243,483.38	(246,584.50)	0.00	0.00	0.00	000	0.00	(Withdrawals)	Deposits or
7,905,423.24	1,209,480.92	244,447.89	0.00	246,524.66 12/27/2023	234,830.00	241,092.74		241.785.64	for Period	Ending Value
wam:		7/4/2024	1/6/2024	12/27/2023	3/8/2024	4207/8/0	3/0/2024	8/20/2023	Purchase	Date of
24	153	7/4/2025	7/6/2024	12/27/2024	3/8/2025	9///2024	0/7/201	8/20/2024	Maturity	Date of

Compliance Statement.

The investments (reported on above) for the Period are in compliance with the investment strategy expressed

in the District's Investment Policy and the Public Funds Investment Act.

Review.

thereto as determined by the Board to be necessary and prudent for the management of District funds. This report and the District's Investment Policy are submitted to the Board for its review and to make any changes

Signatures.

Myrtle Cruz, Inc. \invest.xls version 2.4

Investment Officer

Mary Jarmon - Recent PFIA Training Date: 10/20/23 (please sign & date)

Bookkeeper (Myrtle Cruz, Karrie Kay

RESOLUTION REVIEWING INVESTMENT POLICY AND MAKING ANY DESIRABLE CHANGES THERETO

WHEREAS, the Board of Directors of HARRIS COUNTY MUNICIPAL UTILITY DISTRICT NO. 132 (the "Government Entity") has adopted an investment policy, as amended; and

WHEREAS, the Board of Directors (the "Board") now wishes to review its Amended and Restated Investment Policy, as adopted by the Board on August 20, 2020, and make any desirable changes thereto; and

WHEREAS, the Board has previously designated its Bookkeeper to be the District's investment officer and to exercise responsibility for the investment of District Funds;

NOW, THEREFORE, BE IT RESOLVED by the Board that:

The Board has reviewed its investment policy and investment strategies.

The Board adopts the following changes to its investment policy and investment strategies:

None

The Board has reviewed its methods of purchasing investments and hereby adopts the brokers listed on *Exhibit B* attached hereto as those brokers that are authorized to engage in investment transactions with the Government Entity.

DATED THIS 15th day of August, 2024.

	HARRIS COUNTY MUNICIPAL UTILITY DISTRICT NO. 132
	By: Name: Title:
ATTEST:	
By: Name:	
Title:	

EXHIBIT A

INVESTMENT POLICY

SECTION 1. *Purpose*. The purpose of this Investment Policy is to adopt rules and regulations which clearly set forth the District's investment strategy for each of the accounts under its control, emphasize safety of principal and liquidity, address investment diversification, investment limitations, and the quality and capability of investment management, to specify the scope of authority of those officers or employees of the District designated to invest District Funds (defined herein as those funds in the custody of the District that the District has the legal authority to invest), to designate one or more officers or employees of the District to be responsible for the investment of such District Funds, and to provide for periodic review of the investment of District Funds.

SECTION 2. *Investment Rules*. The Board of Directors of the District adopts the rules attached to this Policy as Exhibits 1 through 6 to govern the investment of District Funds and to specify the scope of authority of those officers and employees of the District designated to invest District Funds, which rules shall supersede any investment rules previously adopted by the District. The Board of Directors directs that its Investment Officer, the Bookkeeper for the District, and the Tax Assessor/Collector for the District maintain the investments of the District in a manner consistent with those rules and regulations, and with the Public Funds Investment Act, Chapter 2256, Government Code.

SECTION 3. Review of District Investments. The Bookkeeper for the District will report to the Board of Directors of the District at each of their regular meetings concerning the status of District investments.

SECTION 4. Review of Policy. The Board shall review this Investment Policy and its investment strategies at least on an annual basis. In conjunction with its annual financial audit, the Board shall cause to be performed a compliance audit of management controls on investments and adherence to the District's established investment policies.

General

The following rules shall apply to those funds in the custody of the District that the District has the legal authority to invest ("District Funds").

A. General Principles.

The investment policy of the District is to invest District Funds only in instruments which maintain the principal and liquidity of District Funds, to the extent necessary for District activities. Yield earned on District Funds is a secondary consideration compared to safety of principal and liquidity; however, if safety of principal and liquidity needs are met, the District will invest in instruments which give it the highest yield.

B. Diversification.

The District will continuously attempt to diversify its portfolio to reduce risk. The portion of its investment portfolio invested in direct obligations of the U.S. Government or certificates of deposit insured by the Federal Deposit Insurance Corporation will be diversified in terms of maturity. If the portion of the District's portfolio invested in obligations of federal agencies and instrumentalities exceeds \$500,000, the District will attempt to invest in instruments issued by more than one agency or instrumentality and in instruments of various maturities. The District will not invest more than \$500,000 in a certificate of deposit or deposits issued by the same financial institution. The District recognizes that by investing District Funds in investment pools, it can diversify its portfolio because each participant in the pool has a pro rata share of a number of instruments, such as repurchase agreements with various providers.

C. Maturity.

The District will not invest in an obligation which matures more than two years from the date of purchase.

D. Quality and Capability of Investment Management.

The District will employ a Bookkeeper who is experienced in investing public funds and will consult with the Bookkeeper on investment opportunities. The District will consult with its financial adviser before investing in any investments which are new to it. The Board also recognizes that it may take advantage of professional investment advice by investing in investment pools.

E. <u>Depositories</u>.

All uninvested District Funds shall be deposited in the District's depository bank or banks unless otherwise required by orders or resolutions authorizing the issuance of the District's bonds. To the extent such District Funds in the depository bank or banks are not insured by the Federal Deposit Insurance Corporation, they shall be secured in the manner provided by law for the security of District funds and each depository shall report the market value of such collateral

on its reports to the District. The District shall enter into a depository pledge agreement meeting the standards of the Financial Institutions Reform and Recovery Act with each of its depositories in which it invests more than the Federal Deposit Insurance Corporation insured amount.

F. Disbursements.

Any transfer of District Funds for the benefit of a third person shall, after approval by the Board, be made by a draft executed by at least three directors or by wire transfer pursuant to the District's Wire Transfer Agreement with its depository bank.

G. Amendment.

In the event State law changes and the District cannot invest in the investments described in this policy, this policy shall automatically be conformed to existing law.

Authorized Investments.

District Funds may be invested in any category of investments authorized under the Public Funds Investment Act, which has been approved by the Board. The following categories are approved:

- 1. Obligations, including letters of credit, of the United States or its agencies and instrumentalities, including the Federal Home Loan Banks;
- 2. Other obligations, the principal and interest of which are unconditionally guaranteed or insured by, or backed by the full faith and credit of, this state or the United States or their respective agencies and instrumentalities, including obligations that are fully guaranteed or insured by the Federal Deposit Insurance Corporation or by the explicit full faith and credit of the United States;
- 3. Certificates of deposit issued by a depository institution that has its main office or a branch office in this state which are (1) guaranteed or insured by the Federal Deposit Insurance Corporation or its successor or the National Credit Union Share Insurance Fund or its successor, or (2) secured by (a) obligations described in sub caption 1 or 2 above, or (b) obligations of states, agencies, counties, cities, and other political subdivisions of any state rated as to investment quality by a nationally recognized investment rating firm not less than A or its equivalent, or (c) secured in accordance with the Public Funds Collateral Act or any other manner and amount provided by law for deposits of the District; provided such obligations are marked to market at least monthly, have a market value at least equal to the deposit and are pledged to the District only and held by a third-party custodian;
- 4. An investment pool that meets the requirements of the Public Funds Investment Act, including the maintenance of an AAA, AAA-m or an equivalent rating by at least one nationally recognized rating service;
- 5. Other investments authorized by law and approved by the Board by resolution or minute entry.
- 6. Interest-bearing banking deposits that are guaranteed or insured by (1) the Federal Deposit Insurance Corporation or its successor; or (2) the National Credit Union Share Insurance Fund or its successors; and
- 7. Interest-bearing banking deposits other than those described by sub caption 6 above if:
- a. the funds invested in the banking deposits are invested through: (a) a broker with a main office or branch office in this state that the Board selects from the list required by the Public Funds Investment Act; or (b) a depository institution with a main office or branch office in this state that the Board selects;
 - b. the broker or depository institution selected as described above arranges

for the deposit of the funds in the banking deposits in one or more federally insured depository institutions, regardless of where located, for the District's account;

- c. the full amount of the principal and accrued interest of the banking deposits is insured by the United States or an instrumentality of the United States; and
- d. the Board appoints as the District's custodian of the banking deposits issued for the District's account: (a) the depository institution selected as described in sub caption a above; (b) an entity qualified to serve as a custodian under the Public Funds Collateral Act; or (c) a clearing broker dealer registered with the Securities and Exchange Commission and operating under SEC Rule 15c3-3 (the Customer Protection Rule).

All transactions, except investments in investment pools and mutual funds (to the extent authorized), shall be settled on a delivery versus payment basis.

<u>Investment Strategies.</u>

The District's investment strategy for each of its accounts follows:

- 1. Operating Account. The Operating Account is used for all operations and maintenance needs of the District. The highest priority for this account is safety of principal and liquidity; when these are met, yield is considered. An amount equal to two months of normal operational costs must be kept extremely liquid for normal uses; the amount in excess of two months of normal operational costs should be kept in investments that may be liquidated easily if the need arises. The District's general guidelines for diversification and maturity apply to this account.
- 2. <u>Debt Service Account.</u> The Debt Service Account is used to pay the District's debt service. The highest priority for this account is safety of principal. Since the District knows the amount of its debt service and when it becomes due, investments for this account should be structured so that they match debt service needs. When safety of principal and liquidity to match debt service are assured, yield is considered. Since District Funds in this account may not be needed for a year or more, longer term instruments should be considered, within the general guideline for maturity set forth in this investment policy, to increase yield. Since the amount of District Funds in this account will probably be quite large, diversification of investments may be necessary and the District's general policy on diversification should be used.
- 3. <u>Capital Projects Account.</u> The Capital Projects Account is used to pay for capital projects of the District. The highest priority for this account is safety of principal. The District believes that it will know ahead of time when disbursements need to be made from this account. Therefore, investments in this account should be structured so they mature or can be liquidated on the dates disbursements must be made. When safety of principal and liquidity to match disbursement dates are assured, yield is considered. Since District Funds in this account may not be needed for a year or more, longer term instruments should be considered, within the general guideline for maturity set forth in the investment policy, to increase yield. Alternatively, bond proceeds which will reimburse the developer may only be in the account for a day or two; in this case, an investment pool should be utilized. Investment diversification for the large amount of District Funds that may be deposited to this account for a day or two can be achieved through use of an investment pool. In cases where the District has a large amount of District Funds in this account for longer periods, the District's general policy on diversification should be used.

Authority and Duties of Officers and Employees.

The following rules shall apply to the officers and employees of the District designated to invest District Funds.

- 1. No person may deposit, withdraw, invest, transfer, or otherwise manage District Funds without express written authority of the Board of Directors of the District (the "Board").
- 2. The bookkeeper for the District, under the supervision of the Board, shall invest and reinvest District Funds only in those investments authorized under this investment policy or by the Board.
- 3. The bookkeeper for the District, under the supervision of the Board, shall prepare a written report concerning the District's investment transactions for each quarter which describes in detail the investment position of the District as of the date of the report. The report shall contain a summary statement, of each fund that states the beginning market value for the reporting period, ending market value for the period, and fully accrued interest for the reporting period. The report shall also state (a) the book value and market value of each separately invested asset at the end of the reporting period by the type of asset and fund type invested, (b) the maturity date of each separately invested asset that has a maturity date, (c) the account for which each individual investment was acquired, and (d) whether the investment portfolio complies with the investment strategy expressed in these investment policies and the Public Funds Investment Act. The report shall be presented to the Board at least quarterly within a reasonable time after the end of the period.
- 4. In the event District Funds are invested in certificates of deposit, the bookkeeper shall solicit bids from at least two bidders. Bids may be obtained orally, in writing, electronically, or in any combination of those methods.
- 5. The bookkeeper for the District shall secure an executed copy of the form attached as Exhibit 5 from any business organization offering to engage in an investment transaction with the District. For purposes of this paragraph, a business organization is defined as an investment pool or investment management firm under contract with the District to invest or manage the District's investment portfolio that has accepted authority granted by the Board under the contract to exercise investment discretion in regard to the District's funds.

51159500.3 - 8 -

ACKNOWLEDGEMENT OF RECEIPT OF INVESTMENT POLICY

the "Pool").	I am a qualified representative of	
2.	I am a qualified representative of	
(the "Advisor	r'').	
3. investment po	I acknowledge that the Pool/Advisor has received	ved and reviewed the Government's
controls in a transactions of the Governman an analysis of subjective invented the	I acknowledge that the Pool/Advisor has imple an effort to preclude imprudent investment acconducted between the Government and the Pool ent's investment policy, except to the extent that of the makeup of the Government's entire port vestment standards, or relates to investment transprough accounts or other contractual arrang has accepted discretionary investment authority.	ctivities arising out of investment I/Advisor that are not authorized by at this authorization is dependent on tfolio, requires an interpretation of sactions of the Government that are ements over which the business
Da	ted this day of	, 20
Tit	:le:	
Bu	siness:	

51159500.3

Monitoring Market Price and Ratings of Investments

The bookkeeper will monitor the market price of the District's investments at least quarterly and such information shall be included on each investment report. The following methods of monitoring investments shall be utilized:

- 1. Certificates of deposit may be valued at their face value plus any accrued but unpaid interest.
- 2. Shares in money market funds and investment pools may be valued at the current share price.
- 3. Other investment securities may be valued in any of the following ways, at the discretion of the bookkeeper:
 - a. the lower of two bids for such investment securities from securities dealers:
 - b. the average of the bid and asked prices for such investment securities as published in The Wall Street Journal or The New York Times;
 - c. the bid price published by a nationally recognized pricing service; or
 - d. such other method as may be approved by the Board.

The bookkeeper shall monitor credit ratings of the District's investments and will take all prudent measures consistent with this Investment Policy to liquidate any of the District's investments that fail to meet the minimum required rating for such investment as set forth in the Public Funds Investment Act or Exhibit 2 hereof.

51159500.3 - 10 -

LIST OF AUTHORIZED BROKERS MYRTLE CRUZ,INC. REVISED 3/11/2024

AMEGY BANK A DIVISION OF ZIONS BANCORP. AMERICAN BANK OF COMMERCE (ABC BANK) AMERICAN NATIONAL BANK OF TEXAS AMERANT BANK AUSTIN BANK (7/1/23) AUSTIN CAPITAL BANK **B1 BANK** BANK OF AMERICA BANK OF BRENHAM BANK OF HOUSTON BANK OF NEW YORK MELLON BANK OF TEXAS DIVISION OF BOKF NA **BOK FINANCIAL SECURITIES** BANK OZK BANK OF THE WEST BEAL BANK CADENCE BANK CAPITAL ONE CAPITAL BANK OF TEXAS CENTRAL BANK CHASEWOOD BANK CITIZENS STATE BANK CITIBANK N.A. CITY BANK (3/11/2024) COMERICA BANK COMMERCIAL STATE BANK EAST WEST BANK FAYETTEVILL BANK FEDERATED IHERMES INC FIRST COMMUNITY CREDIT UNION FIRST AMERICAN BANK FIRST FINANCIAL BANK FIRST CITIZENS BANK FIRST NAT'L. BANK TEXAS / FIRST CONVENIENCE BANK THE FIRST NATIONAL BANK BASTROP THE FIRST NATIONAL BANK OF BELLVILLE FIRST NATIONAL BANK OF SHINER FIRST HORIZON BANK FIRST TEXAS BANK

FIRST STATE BANK OF TEXAS 1/24/24

FIRST UNITED BANK FRONTIER BANK FROST BANK GULF CAPITAL BANK (5/5/22) GUARANTY BANK & TRUST N.A. HANCOCK WHITNEY BANK HERRING BANK HILLTOP SECURITIES HOME BANK HOMETOWN BANK N.A. INDEPENDENT BANK INDUSTRY STATE BANK INTERNATIONAL BANK OF COMMERCE JP MORGAN CHASE LOGIC LONE STAR BANK

LONE STAR CAPITAL BANK

LONE STAR INVESTMENT POOL THE MINT NATIONAL BANK MOODY NATIONAL BANK MORGAN STANLEY NEW FIRST NATIONAL BANK ORIGIN BANK PIONEER BANK - NOW SUNFLOWER BANK PLAINS CAPITAL BANK PLAINS STATE BANK PNC BANK PRIMEBANK OF TEXAS PROSPERITY BANK PFM ASSET MANAGEMENT LLC R BANK OF TEXAS RAYMOND JAMES FINANCIAL **RBC CAPITAL MARKETS REGIONS BANK** ROBERT BAIRD SIMMONS BANK SOUTHSIDE BANK SOUTHWESTERN NATIONAL BANK SOUTHSTAR BANK, SSB STATE BANK OF TEXAS STELLAR BANK SUNFLOWER BANK SUSSER BANK **TEXAS CLASS TEXPOOL** TEXSTAR INVESTMENT POOL TEXAS CAPITAL BANK TEXAS FIRST BANK TEXAS EXCHANGE BANK TEXAS GULF BANK **TEXAS REGIONAL BANK** TIB - THE INDEPENDENT BANKERS BANK TEXAS CITIZENS BANK TEXAS REGIONAL BANK TEXAS TRADITIONS BANK (8/31/22) TEXAS-RANGE INVESTMENT POOL THE FIRST STATE BANK THIRD COAST BANK TRUIST FINANCIAL CORP TRUSTMARK NATIONAL BANK **UBANK UBS FINANCIAL SERVICES** UNITED TEXAS BANK UNITY NATIONAL BANK **US BANK** VANTAGE BANK TEXAS VERITEX COMMUNITY BANK WALLIS BANK **WELLS FARGO** WELLS FARGO ADVISORS WELLS FARGO SECURITIES WESTSTAR BANK

WOODFOREST NATIONAL BANK





Harris County MUD 132 Operations Report for the month of July 8/15/2024

> Allen Jenkins Senior Account Manager

alla Jahis

Executive Summary

Previous Meeting Action Item Status

Item	Location	Description	Status
Repair LP # 2	LS # 1	Repair LP	Pending
Valve Survey	Dist. Area		Pending

Current Items Requiring Board Approval

Request	Location	Description	Est. Cost

Compliance Summary

- Water Distribution -- Monthly Bacteriological Samples were taken throughout the district. All came back compliant (no coliform found; no E. coli found).
- Current Annual Avg. CL2 Res. = 2.17 Mg/l
- Wastewater Collection compliant

Operations Summary:

- Potable Water Production
- Total water Billed for the month 33,335,000
- Total water Pumped for the month 31,160,000
- Accountability 103.6%
- Eye on Water users = 417 / 21% 7 new users signed up in July.

- Potable Water Distribution
- Performed and completed the fire hydrant PMs
- Repaired the fire hydrant at 7355 FM 1960
- Replaced the lugs on the fire hydrant at 8019 17th green
- Monitored the Water Plants during the Hurricane
- Sanitary Sewer Collection
- Purchased degreaser to put in the sewer line throughout the district
- Pulled and cleaned LP # 1 at LS #1
- Cleaned LS #1 Wet well per the PM schedule
- Builder Services / Inspection
- Customer Care
- Delinquent letters mailed 125 on 7/5
- Delinquent Tags Hung 75 on 7/22
- Disconnects for non-Payment 20 on 7/29
- There are no accounts for Consideration to write offs this month.
- There are no accounts for Consideration to send to Collections this month.



OPERATIONS EXPENSES:			July 2024	2 MONTHS YTD
BASIC OPERATIONS			\$11,725.00	\$23,395.00
POSTAGE, MAILING, COPIES, ETC			4,475.54	9,006.08
WATER TAPS NO.	0 RESIDENTIAL, 0 (COMMERCIAL	0.00	0.00
SEWER TAPS NO.	0 RESIDENTIAL, 0 (COMMERCIAL	0.00	50.00
WATER PLANT MAINTENANCE			11,053.65	22,104.39
WATER LINE MAINTENANCE			36,640.91	78,032.88
SEWER LINE MAINTENANCE/DRAI	NAGE DITCH		4,859.53	20,470.40
TEMPORARY METER			0.00	0.00
BUILDER LOT INSPECTION			0.00	0.00
LIFT STATION MAINTENANCE			14,649.15	28,788.01
ADMINISTRATIVE			493.63	690.70
CREDIT MEMO			0.00	0.00
TOTAL AMOUNT INVOICED			\$83,897.41	\$182,537.46
MAINTENANCE COSTS FOR LIFT S	STATION NUMBER 1		\$12,617.95	\$25,949.61
Į .			• •	
BUILDER DAMAGES	CURRENT	30-60 DAYS	60-90 DAYS	OVER 90 DY
A 4 NDT OILEIELD SEDVICES	\$0.00	00.00	20.00	¢4 420 27
A-1 NDT OILFIELD SERVICES AMERICAN UTILITY COMPANY	\$0.00 \$0.00	\$0.00 \$0.00	\$0.00	\$4,139.37
AMERICAN UTILITY COMPANY		·	\$0.00	\$3,593.23
C & A DODING DIDECTIONAL	\$0.00	\$0.00 \$0.00	\$0.00	\$0.00
G&A BORING DIRECTIONAL HEARTLAND DENTAL	\$0.00	\$0.00 \$0.00	\$0.00	\$7,259.99
JOSLIN CONSTRUCTION	\$0.00 \$0.00	\$0.00 \$0.00	\$0.00	\$125.94 \$2.675.63
OSCAR GUZMAN	\$0.00 \$0.00	\$0.00 \$0.00	\$0.00 \$0.00	\$3,675.63 \$1,793.02
STORM-TEK	\$0.00 \$0.00	\$0.00 \$0.00		\$1,793.02 \$20,157.51
TACHUS	\$0.00 \$0.00	\$0.00 \$0.00	\$0.00 \$0.00	\$5,349.61
TACHUS	φ0.00	φυ.υυ	\$0.00	\$ 5,349.61
TAP ACTIVITES				
WATER TAP FEES	0 RESIDENTIAL, 0 (COMMERCIAL	\$0.00	\$0.00
SEWER TAP FEES	0 RESIDENTIAL, 0 (COMMERCIAL	0.00	\$0.00
OTHER FEES/TEMP MTR	0 RESIDENTIAL, 0 (COMMERCIAL	0.00	\$0.00
ASSESSMENT FEES/BUILDER DEF	POSIT		0.00	\$0.00
ENDING NUMBER OF WATER CON				1746
ENDING NUMBER OF WATER CON		RCIAL		209
ENDING NUMBER OF SEWER CON	INECTIONS			1858
WATER BILL RECEIVABLES				
30 DAY				\$26,225.16
60 DAY				8,126.15
90 DAY				50,729.17

WATER PLANT OPERATIONS:

	BEGINNING	ENDING	GALLONS	GALLONS
TOTAL WATER PUMPED	6/26/2024	7/23/2024	31,160,000	64,038,000
AMOUNT FLUSHED & WATER BRE	AKS & 151 Interconn	nect	973,077	3,179,862
AMOUNT BILLED			31,335,000	61,827,000
ESTIMATED INTERCONNECTION L	ISAGE THIS PERIO	D FROM 152	0	0
PERCENT BILLED VS. PUMPED (IN	CLUDES INTERCO	NN)	103.68%	101.51%
GALLONS COMMERCIAL, APARTM	ENTS, IRRIGATION		14,937,000	29,180,000
GALLONS RESIDENTAIL			16,398,000	32,647,000

HARRIS COUNTY MUNICIPAL UTILITY DISTRICT NO. 132 MAJOR MAINTENANCE SUMMARY July 2024

LIFT STATION MAINTENANCE

1. Pulled and cleaned all three lift pumps at Lift Station 1 on June 10, 2024.

Cost: \$2,889.05

2. Cleaned Lift Station 1 on June 25, 2024 per preventative maintenance schedule.

Cost: \$6,970.54



SEWER LINE MAINTENANCE

1. Purchased degreaser for the sanitary sewer mains in the district on July 31, 2024.

Cost: \$2,599.06



WATER LINE MAINTENANCE

1. Performed and completed fire hydrant survey on July 24, 2024.

Cost: \$10,892.89

2. Repaired the fire hydrant at 7355 FM 1960 East on July 15, 2024.

Cost: \$1,698.72

3. Exposed, removed and replaced the lugs on the fire hydrant valve at 8019 Seventeenth Green on July 22, 2024. Backfilled and cleaned the area.

Cost: \$4,609.75



WATER PLANT MAINTENANCE

1. Monitored Water Plant 2 through July 10, 2024 during storm.

Cost: \$1,289.66



1. There are no major maintenance items to report this month.

1. There are no major maintenance items to report this month.

HARRIS COUNTY MUNICIPAL UTILITY DISTRICT NO. 132 HISTORICAL MAJOR MAINTENANCE SUMMARY Jul-24

REPAIR	WATER PLANT #1	
DATE	DESCRIPTION	COST
Jan-15	INSTALLED SECURITY SYSTEM	\$1,680.12
Feb-15 Mar-15	REPAIR LEAK ON PO4 PUMP REPLACED BP3 OVERLOAD RELAY	\$685.36 \$740.74
Jun-15	REPLACED MERCOID SWITCH	\$975.83
Jul-15	REPLACED AIR LINE INSTALLED WELL LOANER MOTOR	\$600.45 \$1,320.25
Jun-15 Nov. 16	REPAIRED WELL 1	\$1,320.2 \$53.468.6
Oct.15	WASHED AND CLEANED HPT	\$1,007.26
Feb-16	INSTALLED WIRELESS PHONE SERVICE	\$741.00
Feb-16	WIRED IN BOOSTER PUMP 1	\$549.8 \$591.7
Jun-16	INSTALLED ALTITUDE GAUGE REPLACED 12" CHECK VALVE	\$591.72
Aug-16	INSTALL AUTO DIALER LOANER	\$3,424.14 \$942.38
Sep-16	CLEAN GST 1	\$15,892.5
Sep-16 Nov-16	REPAIRED ATS ANNIAL WELL TEST	\$4,949.33
Jan-17	ANNUAL WELL TEST REPAIRED AUTO DIALER	\$1,615.31
Jan-17	REPLACED SOIL AND SEED	\$1,354.60
Feb-17	REMOVED MANWAY CLEANED THE GST AND HPT	\$546.8I \$2,254.5I
Anr.17	REPAIRED BLEACH TANK DISPLAY	\$727.5
Apr-17	CONNECTED AIR COMPRESSOR TO HPT	\$1.504.7
Sep-17	REMOVED MANWAY	\$559.5
Oct-17	REPAIRED BLEACH LINE CLEANED THE GST	\$667.10 \$4,770.40
Aug-17	REINSTALLED MANWAY	\$4,770.45 \$769.9
Sep. 17	CLEANED GST AND HPT	\$6,234.45
Aug-17	REPLACED BP CONTACTS & WP2	\$6,923.54
Nov-17	REMOVED MANWAY CLEANED THE GST	\$671.65 \$1,782.73
Ucs-17 Ren.17	REPLACED WELL MOTOR	\$1,782.73
3en 17	REMOVED MANWAY	\$559.82
Dec-17	CLEANED GST 1, HPT 1 AND 3	\$3,054.38
Feb-18	CLEANED WELL CONTACT REPAIRED HOA BP3	\$908.26 \$624.86
	REINSTALLED MANWAY	\$624.8I \$873.74
Apr-18	REPLACED GASKET, REINSTALLED MANWAY	\$1,357.9
Apr-18	REPLACED BATTERIES	\$585.43
day-18	REINSTALLED MANWAY	\$891.83 \$858.36
hay-18	REPLACED MANWAY GASKET REMOVED MANWAY GST 2	\$858.3t \$836.65
Jun-18	CLEANED GST 2	\$5,101,70
Jun-18	REINSTALLED MANWAY	\$582.67
Aug-18	REPLACED AIR CONDITIONER REPLACED AIR COMPRESSOR BELT	\$1,117.29 \$2,257.20
Nug-18	REPLACED BP2 PACKING	\$2,257.20
40y-18	REPAIRED LEAKING AIR RELEASE VALVE	\$613.6
Dec-18	REPLACED SOFT START	\$10,621.02
Jan-19	REPLACED AIR RELEASE VALVE REPAIRED WELL MOTOR	\$579.31 \$29.801.20
Jan-19 450-10	REPLACED HOA SWITCH	\$29,801.20
Jun-19	REPLACED BLEACH PUMP	\$2,400.00
Jun-19	REPLACED AC PRESSURE SWITCH	\$1,031.91
Jul-19	INSTALLED BACKUP BLEACH PUMP REPLACED SOIL FROM BLEACH LEAK	\$2,400.00
Aug-19 Oct-10	ADJUST A/C BELT	\$2,453.95 \$732.33
Oct-19	CALIBRATE PLC	\$2.878.74
Oct-19	REPLACE A/C BELT	\$1,274.38 \$1,210.00
Oct-19	WELL TESTING	\$1,210.00
Mar-20	REPLACED GENERATOR BATTERIES REPLACED BP4MOTOR	\$1,147.01
May-20	REPAIRED GENERATOR EXHAUST	\$17,385.50 \$3,755.30
May-20	PURCHASED BLEACH PUMP ROLLER	\$1,949.24
May-20	SEALED WELL BASE	\$617.1
	REPAIRED BULK HEAD BYPASSED CONTROLS AND ADJUSTED SOFT START	\$508.83 \$1,923.82
Mar.21	REPAIR LANSCAPE/SPRINKLER	\$1,923.8
May-21	REPLACED HPT 3 PROBE ENCLOSURE	\$1,263.7
Sep-21	REPLACED AIC PRESSURE SWITCH	\$1.014.23
Oct-21	REPLACED WELL TIMER REPLACED HPT1 AIR LINE	\$1,652.0 \$1,344.5
Oct-21 Nov-21	REPLACED HPT1 AIR LINE REPLACED JACKET HEATER	\$1,344.5 \$1,918.1
Feb-22	INSTALL TEMP AIR LINE TO HPT2 WELL TESTING	
May-22 May-22	WELL TESTING PRESSURE WASH AND CLEAN	\$1,430.0
Aug-22	REPLACED PHASE MONITOR REPLACED BLEACH TANK METER	\$3,244.1 \$1,218.2 \$1,660.0
Aug-22	REPLACED BLEACH TANK METER	\$1,660.08
Sep-22	REPAIRED THE GATE REPLACED THE AIC SOLENOID VALVE	\$3,003.0
Oct-22	WELL TESTING	\$660.00
Aug-22	REPLACED AIR LINES	\$3,410.00
Dec-22	REPAIRED EJECTION PUMP LEAK REPLACED GENERATOR STARTER	\$1,198.00 \$1,563.4
Feb. 22	REPLACED GENERATOR STARTER REPAIRED THE AUTO DIALER	\$1,563.4I \$1,397.9
Mar-23	CLEANED HPT1	\$1,999.25
Mar-23	CLOSED HPT2	\$1.074.99
	CLEAN AND MULCH	\$1.501.50
	ISOLATED BLEACH LEAK	\$1,265.49
Dec-23	DISPOSED OF BLEACH IMPACTED SPOIL	
Dec-23 Feb-24	DISPOSED OF BLEACH IMPACTED SPOIL REPLACED TOPSOIL REPLACED WATER LINE TO RESTROOM	\$15,599.65 \$2,145.00 \$3,162.50

	WATER PLANT #2	
REPAIR DATE	DESCRIPTION	COST
Jan-15	INSTALLED SECURITY SYSTEM	\$1,321.6
Jan-15	REPLACED HPT PRESSURE SWITCH REPLACE VENT SCREEN ON GST 2	\$716.8 \$523.3
	TIGHTENED WELL PHASE CONNECTIONS	\$566.7
Jun-15	RESET SOFT START REPLACED BOOSTER PUMP 2 BREAKER	\$1,287.4 \$5,977.5
Jun-15	REPLACED BOOSTER PUMP 2 BREAKER REPLACED WELL MOTOR	\$5,977.9 \$32,302.6
Sep. 15	REMOVED MANWAY	\$538.6
Oct-15	REPAIRED WELL METER CLEANED HPT	\$4,364.8
Oct-15	CLEANED HPT REPAIRED BOOSTER PUMP MOTOR 1	\$815.3 \$4,199.5
Nov-15	REPLACED GENERATOR TRANSFER SWITCH REPLACED OVERLOAD BLOCK	\$18,063.2
Apr-16	REPLACED OVERLOAD BLOCK ANNUAL WELL TEST	\$1,039.5 \$550.0
Nov-16	PULLED BOOSTER PUMP MOTOR 3 DEWIRED AND WIRED BP MOTOR 3	\$517.2
Dec-16	DEWIRED AND WIRED BP MOTOR 3	\$1,493.6
Dec-16	REPAIRED BP MOTOR 3 REPLACED HPT PROBES	\$5,696.2 \$967.5
Jan-17	PULLED BP2 MOTOR REINSTALLED BP MOTOR 1	\$1,196.5
Feb-17	REINSTALLED BP MOTOR 1	\$3,631.5
May-17	INVESTIGATED GENERATOR TRANSFER CHECKED IN WATER PLANT 1 AND 2	\$559.1 \$509.7
Sep-17	REINSTALLED MANWAY	\$615.1
Nov-17	CLEANED AND REINSTALL MANWAY GST 2	\$1,103.2
Sep-17	VACTORED AND CLEANED GST INSTALL/REMOVE TEMP WIRING	\$3,995.0 \$577.6
Feb.18	REPLACE CHEMICAL ROOM BREAKER	\$716.3
Apr-18	INSTALLED LOANER BREAKER	\$1,742.5
Apr-18	REPLACED BOLTS ON SECURITY LIGHT POLE PUCHASED CONTROL TRANSFORMER	\$846.7
May-18 May-18	REPLACED BOOSTER PUMP 3 STARTER	\$4,790.7 \$4,232.1
Aug-18	REPLACED SITE GLASS AND SUPPORTS	\$736.2
Sep-18	REPLACED BP MOTOR 1	\$5,992.5
Sep-18 Nov-18	REPAIR BP2 REPLACED 12" GATE VALVE	\$5,041.6 \$3,749.1
Dec-18	INSTALLED LEVEL TRANSDUCER	\$1,146.4
	REINSTALLED MANWAY	\$1,063.4
Feb-19	SET GST CONTROLS REPLACED WELL MOTOR CONTACTS	\$612.6 \$1,637.4
Feb-19	PURCHASED AIR RELEASE VALVE	\$2,490.4
Mar-19	REINSTALLED GST 2 MANWAY	\$859.6
Mar-19 Apr-19	GLEANED GST 2 CLEANED AIR RELEASE VALVE	\$4,950.0 \$951.3
May-19	REPLACED TIMER	\$1,015.8
Jun-19	REPLACED BLEACH PUMP	\$2,400.0
Jun-19	REPLACED LEAKING BLEACH PIPE INSTALLED BACKUP BLEACH PUMP	\$617.1 \$2,400.0
Jul-19	INSTALLED BACKUP BLEACH PUMP	\$2,400.0
Jun-19	ADJUSTED MILTRONICS REPAIR AIR RELEASE VALVE	\$1,123.2 \$543.1
Nov-19	REPAIR AIR RELEASE VALVE REPAIRED LIGHTS/SECURITY	\$543.1 \$840.0
Feb-20	REPAIRED AIR RELEASE VALVE	\$3,462.1
Mar-20	REPLACED BLEACH PUMP TUBE INSTALL SURGE PROTECTION	\$873.5 \$2,964.0
Mar-20 Mar-20	REPAIR LIGHTS	\$2,964.0
Mar-20	REPLACED GST LEVEL GAUGE	\$3,365.6
Apr-20	REPLACED GENERATOR BATTERIES	\$698.3
Apr-20 Enh-21	REPLACED LED LIGHTS INSTALL ISOLATION VALVE HPT	\$1,452.5 \$1,182.5
Apr-21	INSTALL DRAIN LINE/REPAIR PACKING	\$1,363,2
May-21	PRESSURE WASHED HPT 2 REPLACED GATE VALVE BOLTS BP2	\$1,565.3 \$2,066.6
Sep-21	REPLACED GATE VALVE BOLTS BP2 REPLACED AIR CONDITIONER	\$2,066.6
Sep-21	PULLED BP2	\$1,441.3
Apr-22	REPLACED BOOSTER PUMP 2 REPLACED AIR RELEASE VALVE	\$34,199.0 \$6,532.0
May-22	REPLACED AIR RELEASE VALVE REPAIRED GENERATOR	\$6,532.0 \$2,701.6
Oct-22	REPLACED BOOSTER PUMP 2 MOTOR	\$1,568.9
Oct-22	WELL TESTING	\$660.0
Enh. 22	REPLACED PO4 PUMP REPLACED TRANSFORMER BP ROOM	\$1,819.6 \$4,244.0
Mar. 23	CLEANED OUT GST	\$1,700.4
	REPLACED BLEACH LINE REMOVED VENT FROM BUILDING	\$4,539.5
Aug-23	REPLACED EXHAUST FAN IN BLEACH ROOM REPLACED STARTER CONTACTS	\$1,925.0 \$1,340.2
Sep-23 Nov-23	REPLACED STARTER CONTACTS CLEANED GST	\$1,963.5 \$11,369.4
Oct.23	REPLACED RP2 STARTER	\$4.428.4
Jan-24	REPLACED BLEACH SUPPLY LINE REPAIRED HPT LEAK	\$2,754.0 \$1,796.6
Apr-24	CONNECTED NEW AIR LINE TO HPTS	\$5,665.0
Apr. 24	CLEANED BLEACH SYSTEM	\$1,446.0
May-24	REPLACED THE PO4 PUMP TUBING REPLACED THE HPT SENSOR LINE	\$1,696.6 \$1,042.2
Jun-24	REPLACED THE HY I SENSOR LINE REPLACED BROKEN SIDEWALK	\$2,739.0

	TOTAL	\$325,121.95
	LIFT STATION #1	
REPAIR DATE	DESCRIPTION	COST
Jan-15 Jan-15	INSTALLED SECURITY SYSTEM REPLACED GENERATOR BATTERES RESET GENERATOR ANNUCATOR RESET LET PUMP 3 MONITORED LIFT STATION	\$1,288.0 \$667.0
Jan-15 Mar-15 Jan-16	RESET GENERATOR ANNUCIATOR	\$610.5 \$610.5 \$1,482.4 \$3,005.5
Mar-15 Jan-16	RESET LIFT PUMP 3 MONITORED LIFT STATION	\$1,482.4 \$3,005.9
Feb-16 Apr-16	FABRICATED PANEL	
Apr-16	DERAGGED LIFT PUMPS	\$2,080.8
Apr-16 May-16 Jun-16	PAGRICATED PAREL INSTALLED BATTERY CHARGER DERAGGED LIFT PUMPS REPLACED NATURAL GAS LINE MODIFIED CHECK VALVE	\$555.1 \$2,080.8 \$1,130.4 \$756.5
Jun-16	MODIFIED CHECK VALVE REINSTALLED LP3 CLEANED LP1 CLEANED LP1 CLEANED BOTH LPS PURCHASE LIFT PUMPS	\$1,629.1 \$28,429.5 \$1,402.6 \$2,012.4 \$85,987.5
Aug-16	CLEANED LP 1	\$1,402.6
Aug-16 Jun-16	CLEANED BOTH LPS PURCHASE LIFT PUMPS	\$2,012.4 \$85.987.5
Aug-16	PURCAGE EFF I UNES PULL AND CLEIN LIFT PUMPS INSTALL IP 3 REPLACED BREAKERS AND OVERLOADS PULL AND CLEIN IP 1 AND 2 CLEIN ID 11 STATION AFTER HURRICANE REPLACED RELAYS REPLACED RELAYS	\$1,903.7 \$1,280.7 \$6,292.4 \$918.1
Sep-16	PULL AND CLEME LIFT PUMPS INSTALL IP 3 REPLACED SEEMERS AND OVERLOADS PULL AND CLEME IP 3 AND 2 CLEMED LIFT STATION AFTER HURRICANE REPLACED RECED SENT REPLACED CONTROL REPLACED SENT REPLACED GENERATOR BATTERES PULLED AND CLEMED LIFT PUMPS	\$6,292.4
Jul-17	PULL AND CLEAN LP 1 AND 2	\$918.1
Aug-17	REPLACED RELAYS	\$9,682.8 \$601.4
Sep-17	REPLACED GENERATOR BATTERES	\$2,133.5 \$1,091.7 \$1,112.5
Feb-18	PULLED AND CLEANED LIFT PUMPS PULLED AND CLEANED LIFT PUMPS	\$1,112.3
hd.10	BUILTED AND CLEANED LIST BUILDING	\$847.0
		\$1,067.0
Sep-18	REAPRED QUIDE RALS PULL LIP REPLACE DAMPENER CLEANED LIPE STATION REPLACED SURGE PROTECTION INSTALLED CONTROL PAREL EXHAUST FAN	\$955.0 \$1,067.0 \$1,102.0 \$916.2
Oct-18	CLEANED LIFT STATION	\$5,459.6 \$1,088.4
Nov-18 Oct-18	REPLACED SURGE PROTECTION INSTALLED CONTROL PANEL EXHAUST FAN	\$1,088.4
Nov-18	REPARED RALS	\$2,303.5 \$2,661.5 \$2,792.4 \$17,500.5
Nov-18 Nov-18 Jan-19	REPARED RALS INSTALLED SOFT START REPARED LIFT PUMP 2	\$17,500.5
Jan-19	REPARED LET PUMP 2 WIRED N AND TESTED LP2 PULLED LP 1 PURCHASED GUIDE RAL BRACKET REPARED LP 1 REPARED MIXER PUMPS PULL LP 3	\$566.8
Dec-18	PURCHASED GUIDE RAIL BRACKET	\$825.0 \$18,168.4 \$1,531.6 \$516.4
Apr-19 Apr-18	REPARED UP 1 REPARED MIXER PUMPS	\$18,168.4 \$1.531.6
Apr-19 May-19	PULL LP 3	\$516.4
httey-19	CLEANED LET STATION DUE TO GREASE REPLACED GENERATOR BATTERES REPLACED LP3 CONTACTS	\$25,808.1
Aug-19 Oct-19 Oct-19	REPLACED LP3 CONTACTS	\$1,722.8
Oct-19	PULL LP 2 WIRE IN AND TEST LP2	\$25,808.1 \$643.8 \$1,722.8 \$1,053.7 \$1,071.0 \$538.0
Oct-19 Dec-19	PICK UP/DELIVER MIXERS REPARED LP2 CHECK VALVE	\$536.0 \$2.761.3
Dec-19	ADDITIONAL LS CLEANING	\$6,068.0
Mar-20	WHEN AND TEST UP: PICK UPDELIZER MEERS REPARED UP CHECK VALVE ADDITIONAL IS CLEANING REPARED GUIDE RAL. REPLACE AUTO DIALER KEYPAD PURCHGEDING TALLED MIXERS	\$536.6 \$2,761.3 \$6,068.6 \$5,824.3 \$1,622.3 \$22,241.3 \$1,176.3 \$509.3
Apr-20 Apr-20	PURCHASEDINSTALLED MIXERS CLEANED LET PLIMPS	\$22,241.9
Apr-20	REPARED 2" AR RELEASE VALVE	\$509.
May-20 May-20	DEWIRED LP 1 PULL AND CLEAN LP 1 AND 2	\$1,186.2 \$1,182.5 \$1,075.5 \$1,279.0 \$24,109.3 \$10,441.8
May-20	INSTALL SPARE LP	\$1,075.1
Aug-20	REPARED LP 1	\$24,109.3
Aug-20 Sep-20	INSTALLED RENTAL GENERATOR BEDLACED FLOATS	\$10,441.8
Oct-20	REPLACED MISSING GENERATOR CABLES	\$1,703.3
Dec-20	CLEANED LS	\$1,184.2 \$1,703.3 \$1,587.5 \$8,764.3 \$9,026.5
Jan-21	MENDATE DUCKE NA. MENUCE AUTO DUCKE NA. MENUCE AUTO DUCKE NEMPO MENU	\$9,026.5
Feb-21 Apr-21 Mar-21	CLEANED LS SET UPTAKE DOWN GENERATOR GENERATOR RENTAL CLEANED LS CLEANED LS ANNUAL ELECTRICAL PM	\$1,386.5
Mar-21	CLEANED LS	\$10,369.0 \$1,386.5 \$15,552.5 \$17,577.5
May-21 Apr-21	CLEANED LS ANNUAL ELECTRICAL PM	\$9,294.5
	GENERATOR RENTAL GENERATOR RENTAL GENERATOR RENTAL INSTALLED NEW WOLFS	\$1,059.4 \$8,023.4 \$4,011.7 \$8,023.4 \$5,473.6 \$1,014.6 \$9,270.7
Jun-21 Mar-21 Jul-21	GENERATOR RENTAL	\$8,023.4
Jul-21	INSTALLED NEW WFD LP 3	\$5,473.6
Jul-21 Jul-21	DEWIRE AND PULL LP3 CLEANED LS	\$9,270.7
Aug-21 Aug-21	GENERATOR RENTAL CLEANED AND REPARED GUIDE RALS	\$8,023.4
Sep-21 Sep-21	GENERATOR RENTAL	\$4,217.5
	REPLACED LIGHT BULBS	\$1,770.1
Sep-21 Oct-21 Nov-21	REPLACED LIGHT BULBS CLEANED LS CLEANED LS CLEANED LS CLEANED LS	\$6,050.8 \$5,678.6
Nov-21	CLEANEDLS	\$1,632.9
Oct-21 Nov-21	CHECK ATS AND WIRE UP GENERATOR	\$4,217.5
Nov-21	GENERATOR RENTAL	\$2,367.1
Nov-21 Nov-21 Nov-21 Oct-21	CLEANED LS GENERATOR RENTAL CHECK ATS AND WIRE UP GENERATOR GENERATOR RENTAL CLEANED CHECK WALVE 1 REBULT CENERATOR GENERATOR RENTAL	\$9,276. \$8,023. \$2,750. \$4,217.3 \$1,457.3 \$1,457.3 \$1,770. \$6,050.3 \$5,678.3 \$1,619.3 \$2,367. \$1,055. \$33,643.3 \$4,011. \$1,264.3 \$1,264.3 \$1,264.3 \$2,387.3 \$3,843.3
Oct-21 Mar-22	GENERATOR RENTA. REPARED AUTO DALER PURCHAGED TRACK MATS CLEAMED LET STATION PULL NIC CERNITOR REPLACE GENERATOR BATTERES REPLACE GENERATOR BATTERES	\$4,011.7
Mar-22 Mar-22 Apr-22 Jul-22	PURCHASED TRACK MATS	\$6,628.6
Jul-22	PULL AND CLEANED LP2	\$2,899.
Jun-22 Nov-22	CLEANED LIFT STATION PULLED AND CLEAN LIFT PLIMP 2	\$8,849. \$3,802.
Nov-22 Dec-22 Feb-23	PULL AND CLEAN TRANSDUCER BEEN ACE GENERATOR BATTERES	\$1,403.
Feb-23	REPLACE GENERATOR BATTERES REPARED LP2	\$1,099.
Feb-23 Mar-23	CLEANED LS INVESTIGATE LP1 TREPPING INVESTIGATE LP1 TREPPING INSTALLED DIX NICH BOLLARD REINSTALLED LP2	\$1,403. \$1,093. \$23,884. \$6,556. \$1,374. \$1,210. \$1,174. \$12,575. \$7,658. \$5,707. \$5,457. \$3,246. \$1,174. \$1,338. \$3,004.
Apr-23	INSTALLED SIX INCH BOLLARD	\$1,210.0
Apr-23 Jul-23	REINSTALLED LP2 PURCHASE AND INSTALL SOFT START LP1	\$1,174.0 \$12.575
	PURCHASE AND INSTALL SOFT START LP1 REPLACED PUMP1 GUIDE RALS CLEANED LS	\$7,658
Aug-23 Sep-23 Oct-23 Nov-23	CLEANED LS	\$5,457.
Oct-23 Nov-23	CLEANED LS CLEANED LS REMOVED RAGS FROM LP1	\$3,246.
Nov-23	REPLACED ANCHOR BOLTS IN LP1 RAIL CLEANED LS	\$1,339
Nov-23 Dec-23	CLEANED LS CLEANED LS	\$3,004. \$2,740.
Feb-24	CLEANED LS REPLACED LP1 CLEANED LS CLEANED LS	\$2,740. \$64,461. \$3,598.
Feb-24	CLEANEDLS	\$2,566.
Mar-24 Apr-24	CLEANED CHECKK VALVE AND LIFT PUMP 1 AND 2 REPLACED JUNCTION BOX BLOCK	\$1,085. \$1,160
Apr-24	PULLED AND CLEAN LIFT PUMPS	\$3,862.
Apr-24 Apr-24 May-24	CLEANED LS CLEANED CHECKY VALVE AND LIFT PUMP 1 AND 2 REPLACED JUNCTION BOX BLOCK PULLED AND CLEAN LIFT PUMPS CLEANED LS CLEANED LFT PUMPS	\$13,753. \$1,084.
		\$1,789.2
May-24	PULLED AND CHECKED LIFT PUMPS PULLED AND CLEANED LIFT PUMPS PULLED AND CLEANED LIFT PUMPS PULL AND CHECK OPERATION OF LP2	\$3,598.8 \$2,566.1 \$1,085.5 \$1,160.1 \$3,862.9 \$13,753.5 \$1,084.9 \$1,789.2 \$10,586.1 \$1,150.9 \$3,520.0 \$1,242.4
Jun-24 Jun-24	PULLED AND CLEANED LIFT PUMPS PULL AND CHECK OPERATION OF LP2	\$3,520.3
Juir 24		
	TOTAL	\$748,509.7

	IUIAL	9200,029.17
	LIFT STATION #2	
REPAIR		
DATE	DESCRIPTION	COST
Apr-16 E	DERAGGED PUMPS	\$1,392.91
	NSTALLED NEW CABLE HOLDERS	\$1,073.97
	CLEANED LIFT STATION	\$859.60
	NO POWER/TRANSFER SWITCH GLITCH	\$1,463.09
	CLEANED ATS AFTER HURRICANE	\$582.88
	PULLED LP3	\$715.18
	REPLACED LP3	\$12,164.02
	CLEANED LIFT STATION	\$2,246.24
	REPLACED GENERATOR	\$37,950.00
	REPLACED LP2 IMPELLER	\$3,968.13
	REPLACED LP1 IMPELLER	\$3,982.48
	REPLACED LP 1 HANDLE	\$715.74
	CLEANED LIFT STATION	\$2,020.88
	PULL AND CLEAN LP1	\$563.98
	JPDATE DIALER	\$537.73
	CLEANED LIFT STATION	\$1,573.39
	REPLACED FLOAT	\$1,375.22
	NVESTIGATE CONTROLLER	\$1,666.30
	REPLACED FLOATS	\$2,129.48
May-22 C	CLEANED LIFT STATION	\$1,377.42
	REPLACED HYDRO RANGER	\$3,583.75
Oct-23 0	CLEANED LS	\$1,626.71
	TOTAL	\$83,569.10

WATER LINE REPAIRS REPAIR DATE ADDRESS	COST		Jan-19 20 Jan-19 85 Jan-19 20
Jan-15 8627 PINES PLACE - C Jan-15 ATASCOCITA TRACE;ATASCOCITA RD	\$4,328.75 \$1,863.59		Jan-19 20 Jan-19 20 Feb-19 88
Feb-15 20350 ALLEGRO SHORES - I Mar-15 8338 ATASCOCITA LAKE WAY - C	\$1,883.59 \$1,736.47 \$1,148.67 \$2,408.44 \$2,491.30 \$2,135.64 \$4,643.85 \$2,467.00 \$57,350.34 \$3,480.62 \$2,881.71 \$3,915.68 \$3,967.68 \$6,44.08		Mar-19 88 Mar-19 19 May-10 19
Jun-15 21222 ATASCOCITA PLACE - I Jun-15 PINE ECHO, PINE SHORES - C Jun-15 KINGS RIVER: ATASCOCITA SHORES - I	\$2,135.64 \$4,643.85 \$2,467.00		Mar-19 78 Mar-19 83 Apr-19 83
Jun-15 7803 LAKE MIST - C Jun-15 20422 PERRYOAK - C Jun-15 8203 MAGNOLIA GLEN - I	\$57,350.34 \$3,480.62 \$2,861.71		Apr-19 KI May-19 83 May-19 83
Jun-15 20315 ARROW COVE - C Jun-15 PINE ECHO, PINE SHORES - I Jul-15 20339 ATASCOCITA SHORES - C	\$3,915.68 \$3,967.68 \$6,434.08		May-19 Di Jun-19 77 Jun-19 80
Jul-15 19611 PINE CLUSTER - C Sep-15 7903 DEATON - C	\$3,967.68 \$6,434.08 \$10,293.06 \$1,263.90 \$2,727.43 \$993.98		Jun-19 72 Jun-19 66 Jun-19 85
Aug-15 19711 HURSTWOOD - C Oct-15 20510 SUNNY SHORES - C Oct-15 20206 ATASCOCITA LAKE	\$993.98 \$993.98 \$3,199.05 \$1,366.75 \$7,911.10 \$1,788.86 \$514.21 \$3,394.63 \$3,747.85 \$3,661.3 \$11,368.97 \$1,182.14 \$4,325.7 \$1,691.54		Jul-19 75 Jul-19 84 Jul-19 KI
Oct-15 8334 BUNKER BEND - C Oct-15 7802 HURST FOREST - C Aug-15 8315 SHORE GROVE - C Oct-16 30543 ATASCOCKTA SHORES - C	\$7,911.10 \$1,788.86 \$514.21 \$2,204.62		Aug-19 85 Aug-19 85 Aug-19 86
Oct-15 8723 PINES PLACE - C Oct-15 20506 ATASCOCITA SHORES - C Sep-15 20310 SPOONWOOD - C	\$3,747.85 \$3,661.83 \$11,368.97		Aug-19 20 Aug-19 83 Sep-19 86
Sep-15 7065 FM 1960 - I Oct-15 7710 HURST FOREST - C Oct-15 8906 SHOREWIW - I	\$1,182.14 \$4,325.73 \$1,691.54		Oct-19 19 Oct-19 20 Oct-19 80
Oct-15 19807 ADTOWN CREEK - C Oct-15 8931 LAUREL LEAF - C Oct-15 19523 AUTUMN CREEK - C Oct-15 6930 FM 1980	\$3,068.52 \$5,227.53 \$5,442.06		Oct-19 St Oct-19 St Oct-19 19
Oct-15 20319 ATASCOCITA SHORES Oct-15 19606 HURSTWOOD - C Oct-15 7807 BEAVER LAKE - C	\$1,091.54 \$2,081.85 \$2,081.85 \$2,081.85 \$3,042.05 \$3,045.70 \$2,883.62 \$1,034.95 \$1,034.95 \$1,034.95 \$1,191.93 \$2,556.33 \$1,568.42 \$4,049.35 \$1,902.17 \$1,902.17 \$1,903.76 \$1,903		Oct-19 Pl Oct-19 Pl Nov-19 70
Oct-15 8930 SHOREVIEW - C Oct-15 8218 AMBER COVE - C Oct-15 8022 TWELFTH FARWAY - C Oct-15 8022 TWELFTH FARWAY - C	\$1,034.92 \$1,171.50 \$12,269.95 \$1,010.30		Dec-19 20 Dec-19 19 Dec-19 19
Nov-15 20407 SUNNY SHORES - C Nov-15 19515 GAMBLE OAK - C Nov-15 20006 LEGEND OAK - C	\$2,556.33 \$1,568.42 \$4,049.35		Jan-20 84 Jan-20 20 Jan-20 83
Nov-15 20339 ALLEGRO SHORES - C Dec-15 20411 PERRYOAK - I Nov-15 20115 MAGNOLIA BEND - C	\$4,935.76 \$1,902.17 \$1,644.72		Jan-20 87 Jan-20 75 Jan-20 77
Jan-16 8218 AMBER COVE - I Nov-15 20014 EIGHTEENTH FAIRWAY - I Dec-15 20115 ATASCOCITA SHORES - I Ion-16 9007 SEVENTEENTH (SEEE) - C	\$1,903.00 \$6,256.40 \$4,903.00 \$2,036.21		Feb-20 20 Feb-20 80
Jain-16 19511 SWEETGUM FOREST - C Nov-15 8602 PINE SHORES - I Aug-15 20015 PINEHURST BEND - I	\$2,225.98 \$2,102.09 \$556.01		Mar-20 19 Mar-20 20 Mar-20 88
Feb-16 8230 MAGNOLIA GLEN - C Feb-16 20510 RIVERSIDE PINES - C Feb-16 8003 HURST FOREST - C	\$1,959.73 \$6,046.17 \$4,834.19		Feb-20 20 Apr-20 20 Apr-20 19
Jan-16 8014 PINE CUP - I Mar-16 20315A SUNNY SHORES - C Dan-15 8300 FM 1960 FAST - C	\$2,097.78 \$3,048.30 \$2,444.82		Apr-20 85 May-20 78 May-20 19
Mar-16 19619 GAMBLE OAK - C Apr-16 8202 SHOREGROVE - C Apr-16 19726 SWEET FOREST - I	\$4,834.19 \$3,280.48 \$2,097.78 \$3,048.30 \$2,444.82 \$3,442.58 \$1,601.23 \$940.57 \$716.40		May-20 20 May-20 87 May-20 20
May-16 8322 SHOREGROVE - I May-16 ATASCA OAKS FV - C May-16 20323 ATASCOCITA SHORES - C	\$716.40 \$2,986.82 \$3,146.90		May-18 1 May-20 84 May-20 20
May-16 21222 ATASCOCITA PINES - C Jun-16 8202 ARROW COVE - C Jul-16 8015 SEVENTEENTH GREEN - C	98,421.19 \$1,603.25 \$5,925.15 \$2,039.27		Jul-20 78 Jul-20 20 Aug-20 19 Jul-20 20
SAME OF SAME O	\$718.4 9.98 82 83,146.00 83 84,21.00 83 84,21.00 83 84,21.00 83 84,21.00 83 84,21.00 83 85,21.00 84,21.00 85,20 85,10 85,20 85		141-151
Jul-16 7807 CHERRY PLACE CT - I May-16 7815 LAKE MIST COURT - I Jul-16 19307 AUTUMN CREEK - C	\$2,037.52 \$6,193.83 \$2,703.02 \$2,793.50		Aug-20 19 Aug-20 20 Sep-20 20
Aug-16 7707 PINE CUP - I Sep-16 8906 SHOREVIEW - I Sep-16 8319 SHOREVIEW - I	\$1,962.85 \$2,270.74 \$1,115.74		Sep-20 20 Sep-20 83 Oct-20 19
Sep-16 8523 PINES PLACE - C Oct-16 19619 AUTUMN CREEK - I Oct-16 8115 PINE GREEN - C	\$3,078.73 \$1,015.41 \$1,997.90		Oct-20 80 Oct-20 80 Oct-20 83
Oct-16 20103 MAGNOLDS BEND - C Oct-16 8322 SHOREGROVE - I Nov-16 8122 TWELFTH FARWAY - C Nov-16 20018 PINEHURST PLACE - C	\$2,416.66 \$2,382.16 \$969.47		Nov-20 83 Dec-20 20 Jan-21 20
Oct-16 6725 ATASCOCITA ROAD - C Nov-16 8010 TWELFTH FAIRWAY - C Nov-16 19918 SWEETGUM FOREST - C	\$3,655.78 \$3,400.30 \$2,748.21		Feb-21 18 Feb-21 80 Feb-21 80
Nov-16 8626 FM 1980 EAST - C Nov-16 8111 PINE GREEN - C Dec-16 7910 SEVENTEENTH GREEN - C	\$3,603.76 \$2,748.21 \$1,653.26 \$3,515.75 \$2,094.02 \$4,720.61 \$4,653.77 \$4,723.76 \$2,488.99 \$2,094.11 \$23,597.73 \$2,046.02 \$2,705.39 \$735.54		Mar-21 76 Mar-21 84 Mar-21 77
Dec-16 20331 ACAPULCO COVE - C Dec-16 20342 ALLEGRO SHORES - C Jan-17 7514 PINEHURST TRAIL - C	\$4,653.77 \$4,723.76 \$2,468.99		Mar-21 83 Mar-21 19 Apr-21 73
Dec-16 7501 FM 1960 EAST - C Feb-17 20006 LUCIA - I Jan-17 20266 IVY POINT - C	\$23,597.73 \$2,046.02 \$2,705.39		May-21 75 May-21 75 May-21 74
Feb-17 8102 TWELFTH FAIRWAY - C Mar-17 8319 LAUREL LEAF - C Mar-17 20010 FAWN HOLLOW - C	\$735.54 \$4,390.59 \$2,341.45		May-21 78 May-21 74 Jun-21 FI
Apr-17 8/39 PINES PLACE - C Apr-17 19926 EIGHTEENTH FAIRWAY - I Apr-17 19510 SUNCOVE - C May-17 8619 PINES PLACE - C	\$4,390.59 \$2,341.45 \$6,007.08 \$2,120.55 \$2,603.08 \$2,353.85 \$2,286.13 \$3,258.79 \$2,803.37 \$913.13 \$768.65 \$2,153.64 \$3,545.23		Jul-21 20 Jul-21 71 Jun-21 FI
May-17 20335 ACAPULCO COVE - I May-17 8323 LAUREL LEAF - C May-17 7815 MAGNOLIA COVE CT	\$2,286.13 \$3,258.79 \$2,803.37		Jul-21 77 Jul-21 63 Jun-21 FI
Jun-17 8750 FM 1960 E Jun-17 8811 PINE SHORES DR Jun-17 20411 SPOONWOOD DR	\$913.13 \$768.65 \$2,153.64		Jun-21 FI Jun-21 FI Jul-21 FI
Jun-17 6135 PINES PLACE DR - C Jun-17 7411 FM 1980 E Jul-17 20323 SUNNY SHORES - I Jul-17 REPAIRED 7 COMMERCIAL METERS	\$3,545.23 \$1,822.43 \$1,118.25 \$2,794.00 \$577.50 \$17,811.55 \$11,438.25 \$999.10 \$955.98 \$1,038.75 \$10,216.71 \$2,266.92 \$9,872.10 \$1,493.69 \$2,599.85		Aug-21 66 Aug-21 66 Jul-21 65
Jul-17 REPAIRED 5 COMMERCIAL METERS May-17 MATERIALS FOR 16 VALVES Jul-17 INSTALLED INTERCONNECT VALVE	\$577.50 \$17,811.55 \$11,438.22		Aug-21 87 Sep-21 71 Oct-21 19
Jul-17 7915 DEATON - I Aug-17 8018 PINE CUP DR Aug-17 20310 Arrow Cove Dr Son-17 9929 PER MY COD - C	\$999.10 \$955.98 \$1,036.75		Sep-21 19 Sep-21 81 Oct-21 79 Nov-21 79
Sep-17 8026 SEVENTEENTH GREEN - I Sep-17 7807 CHERRY PLACE CT - C Oct-17 8930 SHORE VIEW - C	\$2,266.92 \$9,872.10 \$1,493.69		Nov-21 81 Nov-21 81 Oct-21 70
Oct-17 8723 PINES PLACE - C Oct-17 8030 TWELFTH FAIRWAY - C Oct-17 20422 WOODSONG - C	\$2,539.85 \$3,143.95 \$1,668.37		Nov-21 KI Jan-22 83 Jan-22 20
Oct-17 19611 PINE ECHO - C Oct-17 20510 PERRYOAK - C Jul-17 88300 FM 1960 METER Oct-17 8810 TIMBER VIEW - C	\$7,316.28 \$1,507.52 \$9,362.10 \$2,079.00 \$2,578.62 \$8,210.09 \$2,139.33 \$748.31 \$3,731.55 \$4,573.32 \$2,359.29 \$3,666.96 \$605.33 \$3,448.57		Feb-22 20 Feb-22 20 Feb-22 70
Oct-17 8410 BUNKER BEND - C Nov-17 20430 PERRYOAK-C Dec-17 KINGS PARKWAY - HYDRANT -	\$2,578.62 \$8,210.09 \$2,139.33		Feb-22 20 Mar-22 88 Feb-22 88
Dec-17 ATASCA OAKSIKINGS PARKWAY - HYDRANTS Dec-17 8423 REBAWOOD - C Dec-17 20419 ATASCOCITA SHORES	\$3,731.55 \$4,573.32 \$2,359.29		Mar-22 80 Mar-22 68 Mar-22 75
Jan-18 ATASCA OAKS HYDRANT Jan-18 20015 LEGEND OAKS - C Jan-18 8726 TIMBER VIEW - C	\$3,000.90 \$605.33 \$3,448.57 \$2,375.25 \$3,106.23 \$2,019.63		Mar-22 20 Apr-22 74 Mar-22 20
Feb-18 8718 PINE GREEN - C Feb-18 8603 SUMMIT PINES - C Mar-18 8338 ATASCOCITA LAKE WAY - C Mar-18 8731 PINES PLACE - C	\$3,106.23 \$2,019.63 \$4,431.94 \$3,431.57		Apr-22 20 Apr-22 10 Apr-22 10 Apr-22 20
Apr-18 8214 SHOREGROVE - C Apr-18 20503 ATASCOCITA SHORES - C Apr-18 8019 REBAWOOD - C	\$8,804.99 \$6,436.23 \$2,935.94		Apr-22 81 May-22 16 May-22 76
Apr-18 19918 EIGHTEENTH FAIRWAY - C Apr-18 20419 SPOONWOOD - C Apr-18 7814 TWELFTH FAIRWAY - C	\$1,130.34 \$3,145.69 \$4,227.35		Jun-22 20 Jun-22 84 Jun-22 34
May-18 8014 PINE CUP - C May-18 19520 PINEHURST TRAIL - C May-18 ATASCA OAKS; FM 1960-C	\$3,106,22 \$2,019,63 \$4,431,34 \$3,431,75 \$6,004,39 \$1,522,935,54 \$1,522,935,		Jun-22 87 Jul-22 84 Aug-22 86
Jun-18 20007 PINEHURST BEND - I Jun-18 8211 LAKE SHORE VILLA - I Jun-18 8710 FM 1960	\$2,164.48 \$1,868.61 \$4,686.21		Aug-22 80 Sep-22 84 Sep-22 21
Jun-18 20263 ATASCOCITA SHORES - I Jun-18 8735 PINES PLACE - I Jun-18 8734 PINES PLACE - C	\$1,517.70 \$1,389.46 \$2,538.19		Sep-22 80 Sep-22 19 Jun-22 60
Jun-18 8750 FM 1960 E Aug-18 20019 SWEETGUM FOREST - I Jul-18 8739 PINES PLACE - C			Oct-22 19 Oct-22 20
Aug-18 20228 SUNNY SHORES - C Aug-18 20607 ATASCOCITA SHORES - C Aug-18 7806 PINE GREEN - C	\$2,620,43 \$4,672,74 \$1,502,12 \$2,125,90 \$12,704,48 \$2,266,60 \$2,579,92 \$4,867,77 \$4,297,22		Oct-22 20 Nov-22 19 Nov-22 20
Aug-18 ATASCOCITA SHORES Aug-18 8306 BUNKER BEND - C Aug-18 20015 LEGEN OAKS - C	\$12,704.48 \$2,266.60 \$2,579.92		Nov-22 20 Dec-22 80 Dec-22 83
Jan 18 STA PRES TA LOCE - C. July 18 20015 SWAY PRES TA LOCE - C. July 18 20015 SWAY PRES TA LOCE - C. Augh 18 20005 SWAY PRES TA LOCE - C. Augh 18 20005 ATTA SCOOTTA BARRES - C. Augh 18 20005 ATTA SCOOTTA SWAY PRES TA LOCE - C. Augh 18 20005 ATTA SCOOTTA SWAY PRES TA LOCE - C. Bay 18 2000 ATTA SCOOTTA SWAY PRES TA LOCE - C. SWAY 18 20005 ATTA SCOOTTA SWAY PRES TA LOCE - C. COL 18 20005 ATTA SCOOTTA SWAY COLO - C.	\$4,867.77 \$4,297.22 \$756.73 \$4,589.81		Jan-23 19 Jan-23 19 Jan-23 20
Oct-18 20330 ATASCOCITA SHORES - I Oct-18 20320 ATSCOCITA SHORES - C Sep-18 8203 AMBER COVE - C Dec-18 18918 TOWN CENTER - C	\$4,589.81 \$5,149.74 \$5,654.12 \$3,281.84 \$8,337.57		Feb-23 78 Jan-23 69 Feb-23 77
Dec-18 18918 TOWN CENTER - C	\$8,337.57		Mar-23 78 Mar-23 21 Mar-23 19
			Apr-23 20 Jul-23 20 Jun-23 75
			Jul-23 20 Aug-23 78 Aug-23 80
			Aug-23 34 Sep-23 15 Sep-23 46
			Oct-23 20 Oct-23 L/ Oct-23 19
			Dec-23 19 Dec-23 20 Jan-24 80
			Jan-24 19 Jan-24 84 Jan-24 84
			Feb-24 84 Feb-24 20 Jan-24 66
			Mar-24 19 Mar-24 80 Mar-24 78 Are-24 77
			Fig. 22 2 6 6 7 7 Feb. 22 2 6 7 7 Feb. 22 2 6 7 7 Feb. 22 2 7 7 7 Feb. 22 2 7 7 7 Feb. 22 2 7 7 7 7 7 7 7 7 7 7 7 7 7 7 7 7 7
			May-24 75 Jul-24 80 Jul-24 73
i		1	

Jan-19 Jan-19 Jan-19		
Jan-19 Jan-19 Jan-19		
Jan-19	20323 ALLEGRO SHORES - C	\$1,426.5
	2003 ALLEGO BURGES - C 2000 SERVINGEN - C 2000 SERV	\$1,426.5 \$3,133.2 \$4,308.3 \$4,679.6 \$2,197.7 \$2,681.7 \$4,981.6
Jan-19 Jan-19	20014 ETHGEENTH FAIRWAY - C 20515 RIVERSIDE PINES - C	\$2,197.7
Feb-19 Feb-19	8523 ATSCOCITA LAKE - I 6909 ATASCOCITA RD - I	\$2,681.7
Mar-19 Mar-19	8510 PINES PLACE - C 19511 SHOREVIEW - I	\$2,932.6 \$2,347.5 \$767.2
Mar-19	18915 ATASCA DAKS - C	\$767.2
Mar-19	8247 MAGNOLIA GLEN - I	\$1,271.5
Apr-19 Apr-19	KINGS PARKWAY;FM 1960	\$4,448.3
May-19 May-19	8303 ACAPULCO COVE - I 8346 ATASCOCITA LAKE WAY - C	\$2,789.5
May-19	DISTRICT AREA - METER TESTING 77:11 PINE CLIP C	\$12,111.0
Jun-19	8019 SEVENTEENTH GREEN - C	\$8,023.6
Jun-19 Jun-19	20007 EIGHTEENTH FAIRWAY - I 7211 ATASCOCITA ROAD - I	\$2,741.9
Jun-19	6603 ATASCOCITA ROAD - I	\$1,401.1
Jul-19	7525 FM 1960 - I	\$2,832.2
Jul-19	KINGS PARKWAY FV - C	\$2,641.5
Aug-19 Aug-19	8502 FM 1960 - C 8300 FM 1960 - C	\$3,212.5
Aug-19	8742 TIMBER VIEW - C 9614 DINES DI ACE - C	\$10,641.3
Aug-19	20111 EIGHTEENTH FAIRWAY - I	\$1,941.1
Sep-19	8603 PINES PLACE - C	\$5,173.7
Oct-19	19/03 SWEETGUM FOREST - I 20403 WOODSONG - I	\$1,468.2
Oct-19	8026 TWEFLTH FAIRWAY - C 20700 ATASCOCITA SHORES - I	\$4,164.8
Oct-19	SUNNY SHORES - C	\$2,476.5
Oct-19	19619 PINE CLUSTER - C	\$3,702.6
Oct-19	PINE ECHO - C PINES PLACE - C	\$2,893.0
Nov-19 Dec-19	7011 FM 1960 - C 20266 IVY POINT - C	\$8,828.3 \$3,246.3
Dec-19	20123 SUNN Y SHORES - C	\$4,088.1
Dec-19	20914 ATASCOCITA POINT - C	\$4,932.7
Jan-20	20415 WOODSONG - I	\$2,375.3
Jan-20 Jan-20	8318 BUNKER BEND - C 8727 PINES PLACE - C	\$5,074.1
Jan-20 Jan-20	7503 KINGS RIVER - C 7702 PINEHURST SHADOW - C	\$3,475.1
Mar-20	8247 MAGNOLIA GLEN - i	\$1,407.8
Feb-20	8015 SEVENTEENTH GREEN - C	\$8,899.1
Mar-20	19907 PINEHURST TRAIL - I	\$4,387.8
Mar-20 Mar-20	20220 ATASCOCITA SHURES - C 8503 PINES PLACE - c	\$2,887.0
Feb-20 Apr-20	20226 ATASCOCITS SHORES - C 20507 FOREST STREAM - I	\$1,131.4 \$1,533.4
Apr-20	19623 HURSTWOOD - I 8114 PINE GREEN - n	33.390.491.391.391.391.391.391.391.391.391.391.3
Apr-20	8502 PINES PLACE - I 7811 TAMARRON COURT - C	\$1,961.9
May-20	19510 SWEETGLIM FOREST - C	\$3,317.3
may-20 May-20	8707 PINES PLACE - I	\$2,152.2
May-20 May-18	20119 AFASCOCITA SHORES - I 1 NOBLE RUN - I	\$3,768.7 \$513.8
May-20 May-20	8407 PINE SHORES - C 20080 SUNNY SHORES - C	\$1,706.4
Jun-20	7821 FM 1960 E - C 20246 ATASCOCITA LAKE - C	\$1,207.6 \$3,052.9 \$3,219.1
Aug-20	19710 SWEET FOREST - I	\$3,219.1
Jul-20 Aug-20	20102 ATASCOCITA PINES - C	\$1,600.8 \$3,048.7
Aug-20 Aug-20	20510 RIVERSIDE PINES - C 8007 TWFI FTH FAIRWAY - C	\$2,261.2
Aug-20	19298 W LAKE HOUSTON - I	\$3,330.5
Sep-20	20338 ATASCOCITA SHORES - C	\$9,314.3
Sep-20	20518 FOREST STREAM - C	\$9,852.5
Sep-20 Oct-20	8338 BUNKER BEND - I 19818 SWEETGUM FOREST - C	\$2,255.0
Oct-20	8003 SEVENTEENTH GREEN - C 8002 TWELFTH FAIRWAY - I	\$4,457.9
Oct-20	8300 FM 1960 - C	\$2,290.0
Nov-20	8311 ATASCOCITA LAKE - I	\$3,494.1
Jan-21	20110 ATASCOCITA LAKE - I	\$2,994.3
Feb-21 Feb-21	18918 TOWN CENTER - C 8722 TIMBER VIEW - C	\$1,893.5 \$4,492.5
Feb-21 Feb-21	8019 SEVENTEENTH GREEN - C 7806 MAGNOU A COVE - I	\$5,775.2 \$1,442.5
Mar-21 Mar-21	7625 FM 1960 E - C	\$14,305.9
Mar-21	7710 LAGO VISTA - I	\$3,425.6
Mar-21 Mar-21	8215 AMBER COVE - C 19240 W LAKE HOUSTON	\$2,836.1
Apr-21 Apr-21	7214 FM 1960 FM 1960	\$6,558.3 \$15,726.2
May-21 May-21	19211 W LAKE HOUSTON 7501 FM 1960	\$10,233.3
May-21 May-21	7417 FM 1960 7811 LAKE MIST - C	\$1,704.5
May-21	7417 FM 1960 FM 1960	\$1,112.5
Jul-21	20307 SUNNY SHORES - I	\$2,598.1
Jun-21	FM 1960 - 2585563	\$1,266.7
Jul-21	7711 LAGO VISTA - C	\$1,193.9
Jul-21 Jun-21	6300 KINGS PARKWAY FM 1960 - BURGER KING	\$1,430.0
Jun-21	FM 1960 - PANDA EXPRESS FM 1960 - MCDONALDS	\$2,648.9
Jul-21	FM 1960 - 2594541 20214 ATARCOCITA LAVE - I	\$21,794.2
Aug-21		\$3,337.8
	6924 FM 1960 C	\$3,337.8
Aug-21 Jul-21	6924 FM 1960 C 6721 FM 1960 - C 6300 FM 1960 - C	\$3,337.8 \$5,161.8 \$3,075.5 \$1,148.5
Aug-21 Aug-21 Sep-21	6924 FM 1980 C 6721 FM 1980 C 6300 FM 1980 C 8727 FM 1980 C 7130 FM 1980 C	\$3,337.8 \$5,161.8 \$3,075.5 \$1,148.5 \$1,867.6 \$1,019.7
Aug-21 Jul-21 Aug-21 Sep-21 Oct-21 Sep-21	6924 FM 1990 . C 6204 FM 1990 - C 6300 FM 1990 - C 7130 FM 1990 - C 7130 FM 1990 - C 19300 W LAKE HOUSTON - C 19911 SWEETQUM FORET - C	\$3,337.8 \$5,161.8 \$3,075.5 \$1,148.5 \$1,867.6 \$1,019.7 \$5,678.5 \$4,143.9
Aug-21 Jul-21 Aug-21 Sep-21 Oct-21 Sep-21 Sep-21	6924 FM 1990 C 6721 FM 1990 C 6300 FM 1990 C 6300 FM 1990 C 7130 FM 1990 C 7130 FM 1990 C 1991 1 80VEETGUM FORET C 1991 1 80VEETGUM FORET C	\$3,337.8 \$5,161.8 \$3,075.5 \$1,148.5 \$1,867.6 \$1,019.7 \$5,678.5 \$4,143.9 \$1,877.1
Aug-21 Jul-21 Aug-21 Sep-21 Oct-21 Sep-21 Sep-21 Oct-21 Nov-21	9024 FM 1990 C 6300 FM 1990 - C 6300 FM 1990 - C 6300 FM 1990 - C 7130 FM 1990 - C 7130 FM 1990 - C 7130 FM 1990 - C 1991 SWEETGUM FORET - C 1991 SWEETGUM FORET - C 1921 FM 1990 EAST - C	\$3,337.8 \$5,161.8 \$3,075.5 \$1,148.5 \$1,867.6 \$1,019.7 \$5,678.5 \$4,143.9 \$1,870.5 \$4,477.1 \$5,720.8
Aug-21 Jul-21 Aug-21 Sep-21 Oct-21 Sep-21 Oct-21 Nov-21 Nov-21 Nov-21	9024 FM 1960 C 5721 FM 1960 L 6721 FM 1960 L 6727 F	\$3,337.8 \$5,161.8 \$3,075.5 \$1,148.5 \$1,019.7 \$5,678.5 \$4,143.9 \$1,870.5 \$4,477.1 \$5,62.9 \$1,692.9 \$1,055.2
Aug-21 Jul-21 Aug-21 Sep-21 Oct-21 Sep-21 Oct-21 Nov-21 Nov-21 Nov-21 Nov-21	9032 FM 1980 C 5002 FM 1980 C 5727 FM 1980 C 5728 FM 1980 C 5728 FM 1980 C 5728 FM 1980 FM 1 5728 FM 1980 FM 1 5738 FM 1	33,4048,78 \$2,281,20,30,30,30,30,30,30,30,30,30,30,30,30,30
Aug-21 Jul-21 Aug-21 Sep-21 Oct-21 Sep-21 Sep-21 Oct-21 Nov-21 Nov-21 Nov-21 Not-21 Jan-22 Jan-22	9024 FM 1980 C 9024 FM 1980 C 5727 FM 1980 C 5727 FM 1980 C 19300 FM 19800 C 193	\$3,337.8 \$5,161.8 \$3,075.5 \$1,148.5 \$1,867.6 \$1,019.7 \$5,678.5 \$4,143.9 \$1,870.5 \$4,477.1 \$5,720.8 \$1,692.9 \$1,055.2 \$1,963.9 \$17,056.3 \$2,877.3 \$4,541.0
Aug-21 Jul-21 Aug-21 Sep-21 Oct-21 Sep-21 Oct-21 Nov-21 Nov-21 Nov-21 Jan-22 Jan-22 Jan-22	962-FE HI 1496 C C S C S C C C C C C C C C C C C C C	\$3,337.8 \$5,161.8 \$3,075.5 \$1,148.5 \$1,867.6 \$1,019.7 \$5,678.5 \$4,174.1 \$5,678.5 \$4,477.1 \$5,720.8 \$1,662.9 \$1,065.2 \$1,066.3 \$2,877.3 \$2,877.3 \$2,877.3 \$4,541.0 \$20,965.9 \$4,075.0
Aug-21 Jul-21 Aug-21 Oct-21 Sep-21 Oct-21 Nov-21 Nov-21 Nov-21 Jan-22 Jan-22 Feb-22 Feb-22	BOOS PM 1980 C C C C C C C C C C C C C C C C C C C	\$3,337.8 \$5,161.8 \$3,075.5 \$1,148.5 \$1,887.6 \$1,1019.7 \$1,019.7 \$1,019.7 \$1,019.7 \$1,019.7 \$1,019.7 \$1,019.7 \$1,055.2 \$1,065.2 \$1
Aug-21 Jul-21 Sep-21 Oct-21 Sep-21 Oct-21 Nov-21 Nov-21 Nov-21 Jan-22 Jan-22 Jan-22 Feb-22 Feb-22 Feb-22	BOSE PRI 1880 C C C C C C C C C C C C C C C C C C	\$3,337.8 \$5,161.8 \$3,075.5 \$1,148.5 \$1,867.6 \$1,019.7 \$5,678.5 \$4,143.9 \$1,870.5 \$4,477.1 \$5,720.8 \$1,692.9 \$17,066.3 \$2,877.3 \$4,541.0 \$2,877.3 \$4,078.9 \$4,078.9 \$4,078.9 \$6,328.6 \$1,250.4 \$1,250.4
Aug-21 Jul-21 Sep-21 Oct-21 Sep-21 Oct-21 Nov-21 Nov-21 Nov-21 Nov-21 Jan-22 Jan-22 Feb-22 Feb-22 Feb-22 Feb-22 Feb-22	BOOS PM 1980 C C BOOT PM 1980 C C BOOT PM 1980 C C TO STORY THE CONTROL C C THE CONTROL C C C C C C C C C C C C C C C C C C C	\$3,337.8 \$5,161.8 \$3,075.5 \$1,148.5 \$1,867.6 \$1,697.8 \$1,692.9 \$1,963.9 \$17,066.3 \$2,877.3 \$4,541.0 \$2,877.3 \$4,541.0 \$2,877.3 \$4,541.0 \$2,877.3 \$4,078.9 \$1,066.3 \$2,877.3 \$4,078.9 \$1,066.3 \$2,877.3 \$4,078.9 \$1,066.3 \$2,877.3 \$4,078.9 \$1,066.3 \$2,066.9 \$1,066.3 \$2,078.9 \$1,066.3 \$2,078.9 \$1,066.3 \$2,078.9 \$2
Aug-21 Jul-21 Sep-21 Oct-21 Sep-21 Oct-21 Nov-21 Nov-21 Nov-21 Jan-22 Jan-22 Jan-22 Feb-22 Feb-22 Feb-22 Feb-22 Mar-22 Mar-22 Mar-22 Mar-22 Mar-22 Mar-22	BOSE PRI 1880 C C C C C C C C C C C C C C C C C C	\$3,337.8 \$5,161.8 \$3,075.5 \$1,148.5 \$1,148.5 \$1,148.5 \$1,148.5 \$4,143.9 \$1,
Aug-21 Jul-21 Aug-21 Sep-21 Sep-21 Sep-21 Sep-21 Nov-21 Nov-21 Oct-21 Oct-21 Oct-21 Jan-22 Jan-22 Feb-22 Feb-22 Feb-22 Mar-22 Ma	600-FH 1980 C C C C C C C C C C C C C C C C C C C	\$3,337.8 \$5,161.8 \$3,075.5 \$1,148.5 \$1,148.5 \$1,019.7 \$1,
Aug-21 Jul-21 Aug-21 Sep-21 Sep-21 Sep-21 Nov-21 Nov-21 Oct-21 Oct-21 Oct-21 Jan-22 Jan-22 Jan-22 Jan-22 Jan-22 Mar-22 Ma	BOSE PIN 1880 C C C C C C C C C C C C C C C C C C	\$3,337.8 \$5,161.8 \$5,161.8 \$1,148.5 \$1,148.5 \$1,148.5 \$1,049.7 \$4,143.9 \$1,602.9 \$1,065.2 \$1,963.9 \$1,065.2 \$1,963.9 \$1,065.2 \$1,963.9 \$1,065.2 \$1,
Aug-21 Jul-21 Aug-21 Sep-21 Sep-21 Sep-21 Sep-21 Nov-21 Nov-21 Nov-21 Nov-21 Jan-22 Ja	600 FM 1980 C C C C C C C C C C C C C C C C C C C	\$2,877.3 \$4,541.0 \$20,955.9 \$6,328.6 \$1,655.0 \$1,655.0 \$1,751.4 \$9,852.6 \$1,751.4 \$3,559.6 \$1,052.5 \$2,332.2 \$3,796.3
Aug. 21 Jul. 22 Jul. 21 Jul. 21 Jul. 22 Jul. 21 Jul. 2	BOSE PRI 1880 C C C C C C C C C C C C C C C C C C	\$2,877.3 \$4,541.0 \$20,955.9 \$6,328.6 \$1,655.0 \$1,655.0 \$1,751.4 \$9,852.6 \$1,751.4 \$3,559.6 \$1,052.5 \$2,332.2 \$3,796.3
Aug. 21 Jul. 22 Jul. 21 Jul. 22 Jul. 2	SEGO PRESE FALCE: -6	\$2,877.3 \$4,541.0 \$20,955.9 \$6,328.6 \$1,655.0 \$1,655.0 \$1,751.4 \$9,852.6 \$1,751.4 \$3,559.6 \$1,052.5 \$2,332.2 \$3,796.3
Aug. 21 Aug. 2	800 FM 1980 C C C C C C C C C C C C C C C C C C C	\$2,877.3 \$4,541.0 \$20,955.9 \$6,328.6 \$1,655.0 \$1,655.0 \$1,751.4 \$9,852.6 \$1,751.4 \$3,559.6 \$1,052.5 \$2,332.2 \$3,796.3
Aug. 21 Aug. 22 Aug. 21 Aug. 22 Aug. 2	800 PM 1980 C C C C C C C C C C C C C C C C C C C	\$2,877.3 \$4,541.0 \$20,955.9 \$6,328.6 \$1,655.0 \$1,655.0 \$1,751.4 \$9,852.6 \$1,751.4 \$3,559.6 \$1,052.5 \$2,332.2 \$3,796.3
Aug. 21 Aug. 2	BOSE PRI 1880 C C C C C C C C C C C C C C C C C C	\$2,877.3 \$4,541.0 \$20,955.9 \$6,328.6 \$1,655.0 \$1,655.0 \$1,751.4 \$9,852.6 \$1,751.4 \$3,559.6 \$1,052.5 \$2,332.2 \$3,796.3
Aug. 21 Aug. 2	800 PM 1980 C C C C C C C C C C C C C C C C C C C	\$2,877.3 \$4,541.0 \$20,955.9 \$6,328.6 \$1,655.0 \$1,655.0 \$1,751.4 \$9,852.6 \$1,751.4 \$3,559.6 \$1,052.5 \$2,332.2 \$3,796.3
Aug. 21 Aug. 2	800 FM 1980 C C C C C C C C C C C C C C C C C C C	\$2,877.3 \$4,541.0 \$20,955.9 \$6,328.6 \$1,655.0 \$1,655.0 \$1,751.4 \$9,852.6 \$1,751.4 \$3,559.6 \$1,052.5 \$2,332.2 \$3,796.3
Aug. 21 Jul. 22 Jul. 24 Jul. 2	800 FM 1980 C C C C C C C C C C C C C C C C C C C	\$2,877.3 \$4,541.0 \$20,955.9 \$6,328.6 \$1,655.0 \$1,655.0 \$1,751.4 \$9,852.6 \$1,751.4 \$3,559.6 \$1,052.5 \$2,332.2 \$3,796.3
Aug. 21 Aug. 2	800 FM 1980 C C C C C C C C C C C C C C C C C C C	\$2,877.3 \$4,541.0 \$20,955.9 \$6,328.6 \$1,655.0 \$1,655.0 \$1,751.4 \$9,852.6 \$1,751.4 \$3,559.6 \$1,052.5 \$2,332.2 \$3,796.3
Aug. 21 Aug. 2	BOOS PH 1980. C SOOT PH 1980. C SOOT PH 1980. C THE SOOT PH 1980. C	317,987.3 \$2,874.3 \$2,874.3 \$4,675.0 \$1,655.0 \$1
Aug. 21 Aug. 2	800 FM 1980 C C C C C C C C C C C C C C C C C C C	317,987.3 \$2,874.3 \$2,874.3 \$4,675.0 \$1,655.0 \$1
Aug. 21 Aug. 2	800 FM 1980 C C C C C C C C C C C C C C C C C C C	317,987.3 \$2,874.3 \$2,874.3 \$4,675.0 \$1,655.0 \$1
Aug. 21 Aug. 2	BOSE PIN 1880 C C C C C C C C C C C C C C C C C C	317,987.3 \$2,874.3 \$2,874.3 \$4,675.0 \$1,655.0 \$1
Aug. 21 Aug. 2	800 PM 1980 C C C C C C C C C C C C C C C C C C C	317,987.3 \$2,874.3 \$2,874.3 \$4,675.0 \$1,655.0 \$1
Aug. 21 Jul. 22 Jul. 2	800 FM 1980 C C C C C C C C C C C C C C C C C C C	317,987.3 \$2,874.3 \$2,874.3 \$4,675.0 \$1,655.0 \$1
Aug. 21 Jul. 22 Jul. 2	800 FM 1980 C 500 FM 1980 C 71 FM 1980 C 72 FM 1980 C 73 FM 1980 C 74 FM 1980 C 75 FM 1980 C	317,987.3 \$2,874.3 \$2,874.3 \$4,675.0 \$1,655.0 \$1
Aug. 21 Jul. 21 Jul. 22 Jul. 2	800 FM 1980 C C C C C C C C C C C C C C C C C C C	317,987.3 \$2,874.3 \$2,874.3 \$4,675.0 \$1,655.0 \$1
Aug. 21 Jul. 22 Jul. 2	800 FM 1980 C	\$2,277,345,451,000,000,000,000,000,000,000,000,000,0
Aug. 21 Jun. 22 Jun. 2	800 FM 1980 C 500 FM 1980 C 500 FM 1980 C 500 FM 1980 C 500 FM 1980 C 500 FM 1980 C 500 FM 1980 C 500 FM 1980 C 500 FM 1980 C 500 FM 1980 C 500 FM 1980 C 500 FM 1980 C 500 FM 1980 C 500	\$2,277,345,451,000,000,000,000,000,000,000,000,000,0
Aug. 21 Jun. 22 Jun. 2	800 FM 1980 C 800 FM 1980 C 7 100 FM 1980 C 7 10 FM 1980 C 800 FM 1980 C 7 10 FM 1980 C 800 FM 1980 FM 1980 C 800 FM 1980 C 800 FM 1980 C 800 FM 1980 C 800 FM 1980 C 800 FM 1980 C 800 FM 1980 C 800 FM 1980 C 800 FM 1980 C 800 FM 1980 C 800 FM 1980 C 800 FM 1980 C 800 FM 1980 C 800 FM 1980 C 800 FM 1980 C 800 FM 1980 C 800 FM 1980 C 800 FM 1980 C 800 FM 1980 C 800 FM 1980 C 800 FM 1980 C 800 FM 1980 C 800 FM 1980 C 800 FM 1980 C 800 FM 1980 C 800 FM 1980 C	\$2,277,345,451,000,000,000,000,000,000,000,000,000,0
Aug. 24 July 25 Sep. 24 July 25 Sep. 24 July 26 July 2	## 600 FM 1980 C ## 600 FM 1980 C ## 600 FM 1980 C ## 600 FM 1980 C ## 600 FM 1980 C	\$2,277,345,451,000,000,000,000,000,000,000,000,000,0
Aug. 21 Aug. 2	BOOS PM 1980 C C BOOS PM 1980 C C THE STATE OF THE STAT	\$2,277,345,451,000,000,000,000,000,000,000,000,000,0
Aug. 21 Jun. 22 Jun. 2	800 FM 1980 C C C C C C C C C C C C C C C C C C C	\$2,277,345,451,000,000,000,000,000,000,000,000,000,0
Aug. 21 Jun 22 22 Jun	800 FM 1980 C C C C C C C C C C C C C C C C C C C	\$2,277,345,451,000,000,000,000,000,000,000,000,000,0
Aug. 21 Sep. 22 Sep. 21 Sep. 22 Sep. 2	## 1000 ENT 1000 C ## 1000 C	\$2,277,345,451,000,000,000,000,000,000,000,000,000,0
Aug. 21 Jun. 22 Jun. 2	800 FM 1980 C C C C C C C C C C C C C C C C C C C	\$2,277,345,451,000,000,000,000,000,000,000,000,000,0
Aug. 41 Aug. 21 Aug. 22 Aug. 2	## 600 FM 1980 C ## 600	\$2,277,345,451,000,000,000,000,000,000,000,000,000,0
Aug. 24 1 4 1 4 1 4 1 4 1 4 1 4 1 4 1 4 1 4	BOOS PM 1980 C C BOOS PM 1980 C C THOSE OF M 1980	\$2,277,345,451,000,000,000,000,000,000,000,000,000,0
Aug 21 4 1 4 1 4 1 4 1 4 1 4 1 4 1 4 1 4 1	## 600 FM 1980 C ## 600	\$2,277,345,451,000,000,000,000,000,000,000,000,000,0
Aug 21 4 1 1 1 1 1 1 1 1 1 1 1 1 1 1 1 1 1	BOOS PM 1980 C C BOOS PM 1980 C C THOSE OF M 1980	\$2,277,345,451,000,000,000,000,000,000,000,000,000,0
Aug 21 A Aug 22 A Aug 22 A Aug 23 A Aug 24 A A A A A A A A A A A A A A A A A A	800 FM 1980 C 800 FM 1980 C 900 FM 1980 C 900 FM 1980 C	\$2,277,345,451,000,000,000,000,000,000,000,000,000,0
Aug 21 Aug 22 Aug 22 Aug 23 Aug 24 Au	BOOS PIL 1980 C C BOOS PIL 1980 C C TO THE 1980 C C TO THE 1980 C C TH	\$2,277,345,451,000,000,000,000,000,000,000,000,000,0
Aug 21 A Aug 22 A Aug 22 A Aug 23 A Aug 24 A Aug	800 PM 1980 C	\$2,277,345,451,000,000,000,000,000,000,000,000,000,0
Aug 21 Aug 22 Aug 22 Aug 24 Aug 25 Aug 25 Aug 25 Aug 25 Aug 26 Au	BOOS PM 1980 C C BOOS PM 1980 C C THE 1980 C	\$2,277,345,451,000,000,000,000,000,000,000,000,000,0
Aug 21 Aug 22 Au	800 PM 1980 C	\$2,277,345,451,000,000,000,000,000,000,000,000,000,0
Aug 21 2 3 4 4 4 4 4 4 4 4 4 4 4 4 4 4 4 4 4 4	BOSEPH MISS C. BOST PHISS C. THOSE	\$2,277,345,451,000,000,000,000,000,000,000,000,000,0
Aug 21 Aug 22 Au	800 FM 1980 C C C C C C C C C C C C C C C C C C C	\$2,277,345,451,000,000,000,000,000,000,000,000,000,0
Aug 21 1 2 2 2 2 2 2 2 2 2 2 2 2 2 2 2 2 2	BOSEPH MISS C. BOST PHISS C. THOSE	\$2,277,345,451,000,000,000,000,000,000,000,000,000,0
Aug. 21 Aug. 22 Aug. 22 Aug. 23 Aug. 24 Aug. 24 Aug. 24 Aug. 24 Aug. 25 Aug. 25 Aug. 25 Aug. 26 Aug. 27 Aug. 2	## # # # # # # # # # # # # # # # # # #	12277 2 4 4 6 5 3 6 7 6 7 6 7 6 7 6 7 6 7 6 7 6 7 6 7 6
Aug 21 A Sept. 1 Aug 21 A Sept. 2 Aug 21	## 100 EM 100 C ## 100 C ## 100 C ## 100 C ## 100 C ## 100 C	\$2,824,325,455,055,055,055,055,055,055,055,055,05

HARRIS COUNTY MUNICIPAL UTILITY DISTRICT NO. 132 HISTORICAL MAJOR MAINTENANCE SUMMARY Expenses \$2000 and Over Jul-24

WATER PLANT #1						
REPAIR						
DATE	DESCRIPTION	COST				
Jun-15 REPLA	CED MERCOID SWITCH	\$975.87				
Jul-15 REPLA	CED AIR LINE	\$600.49				
Jun-15 INSTAL	LED WELL LOANER MOTOR	\$1,320.23				
Nov-15 REPAIR	ED WELL 1	\$53,468.64				
	CED 12" CHECK VALVE	\$3,424.14				
Sep-16 CLEAN		\$15,892.56				
Sep-16 REPAIR		\$4,949.32				
Aug-17 CLEAN		\$4,770.49				
	ED GST AND HPT	\$6,234.49				
	CED BP CONTACTS & WP2	\$6,923.54				
	CED WELL MOTOR	\$42,445.70				
	ED GST 1, HPT 1 AND 3	\$3,054.39				
Jun-18 CLEAN		\$5,101.70				
	CED AIR COMPRESSOR BELT	\$2,257.20				
	CED SOFT START	\$10,621.02				
Jan-19 REPAIR	ED WELL MOTOR	\$29,801.20				
Jan-19 REPAIR	ED WELL MOTOR	\$29,801.20				
Jun-19 REPLA	CED BLEACH PUMP	\$2,400.00				
Jul-19 INSTAL	LED BACKUP BLEACH PUMP	\$2,400.00				
Aug-19 REPLA	CED SOIL FROM BLEACH LEAK	\$2,453.95				
Oct-19 CALIBR	ATE PLC	\$2,878.74				
May-20 REPAIR	BP 4	\$17,385.50				
May-20 REPAIR	GENERATOR EXHAUST	\$3,755.30				
Jan-21 GENER	ATOR RENTAL	\$9,026.56				
May-22 PRESS	URE WASH AND CLEAN	\$3,244.13				
Sep-22 REPAIR		\$3,003.00				
Aug-22 REPLA		\$3,410.00				
	SED OF BLEACH IMPACTED SPOIL	\$15,599.65				
Feb-24 REPLA		\$2,145.00				
May-24 REPLA	CED WATER LINE TO RESTROOM	\$3,162.50				
TOTAL		\$271.599.36				

	WATER PLANT #2	
REPAIR		
DATE	DESCRIPTION	COST
	PLACED BOOSTER PUMP 2 BREAKER	\$5,977.91
	PLACED WELL MOTOR	\$32,302.60
	PAIRED WELL METER	\$4,364.80
	PAIRED BOOSTER PUMP MOTOR 1	\$4,199.53
	PLACED GENERATOR TRANSFER SWITC	\$18,063.27
	PAIRED BP MOTOR 3	\$5,696.21
	INSTALLED BP MOTOR 1	\$3,631.57
	ACTORED AND CLEANED GST	\$3,995.07
	JCHASED CONTROL TRANSFORMER	\$4,790.72
	PLACED BOOSTER PUMP 3 STARTER	\$4,232.10
	PLACED BP MOTOR 1	\$5,992.59
	PAIR BP2	\$5,041.69
	PLACED 12" GATE VALVE	\$3,749.19
	JRCHASED AIR RELEASE VALVE	\$2,490.40
	EANED GST 2	\$4,950.00
	PLACED BLEACH PUMP	\$2,400.00
	STALLED BACKUP BLEACH PUMP	\$2,400.00
Feb-20 RE	PAIR AIR RELEASE VALVE	\$3,462.13
Mar-20 IN	STALL SURGE PROTECTION	\$2,964.07
Mar-20 RE	PLACED GST LEVEL GAUGE	\$3,365.61
Sep-21 RE	PLACED GATE VALVE BOLTS BP2	\$2,066,60
Apr-22 RE	PLACED BOOSTER PUMP 2	\$34,199.04
May-22 RE	PLACED AIR RELEASE VALVE	\$6,532.09
Aug-22 RE	PAIRED GENERATOR	\$2,701.60
	PLACED BP ROOM TRANSFORMER	\$4,244.09
	PLACED BLEACH LINE	\$4,539.55
Nov-23 CL	EANED GST	\$11,369.47
	PLACED BP2 STARTER	\$4,428.40
	PLACED BLEACH SUPPLY LINE	\$2,754.06
	ONNECTED NEW AIR LINE TO HPTS	\$5,665.00
Jun-24 RE	PLACED BROKEN SIDEWALK	\$2,739.00
тс	DTAL	\$189,721.90

REPAIR	
DATE DESCRIPTION	COST
Apr-16 DERAGGED LIFT PUMPS	\$2,080.85
	28,429.56
	85,987.55
Sep-16 REPLACED BREAKERS AND OVERLOADS	\$6,292.44
Aug-17 CLEANED LIFT STATION AFTER HURRICANE	\$9,682.83
Sep-17 REPLACED VENT	\$2,133.56
Oct-18 CLEANED LIFT STATION	\$5,459.65
Oct-18 INSTALLED CONTROL PANEL EXHAUST FAN	\$2,303.94
Nov-18 REPAIRED RAILS	\$2,661.12
Nov-18 INSTALLED SOFT START	\$2,792.44
	\$17,500.57
	18,168.47
	25,808.13
Aug-19 REMOVE RAGS FROM LP3	\$1,278.65
Aug-19 CLEANED GREASE FROM LIFT STATION \$ Aug-19 REPLACED LP3 CONTACTS	\$13,191.49 \$1,722.82
Dec-19 REPAIRED LP2 CHECK VALVE	\$2,761.35
Dec-19 ADDITIONAL LS CLEANING	\$6.068.09
	\$22.241.95
	24,109.38
Aug-20 INSTALLED RENTAL GENERATOR 5	\$10,441.80
Nov-20 CLEANED LS	\$8,764.38
	\$15,552.90
May-21 GENERATOR RENTAL	\$8,023.40
Jun-21 GENERATOR RENTAL	\$3,285.34
Mar-21 GENERATOR RENTAL Jul-21 INSTALLED NEW VFD LP 3	\$8,023.40
Jul-21 INSTALLED NEW VPD LP 3 Jul-21 CLEANED LS	\$5,473.63 \$9,270.77
Aug-21 GENERATOR RENTAL	\$8,023.40
Aug-21 CLEANED AND REPAIRED GUIDE RAILS	\$2,750.00
Sep-21 GENERATOR RENTAL	\$4,217.95
Sep-21 CLEANED LS	\$6,050.84
Oct-21 REPLACED CHECK VALVE 1	\$5,678.55
Oct-21 GENERATOR RENTAL	\$4,217.96
Nov-21 GENERATOR RENTAL	\$2,367.19
	33,643.72
Oct-21 GENERATOR RENTAL Mar-22 PURCHASED TRACK MATS	\$4,011.70 \$6,628.60
Jul-22 PULL AND CLEANED LP2	\$2,899.34
Jun-22 CLEANED LIFT STATION	\$8,849.39
Nov-22 PULLED AND CLEAN LIFT PUMP 2	\$3.802.49
Feb-23 REPAIRED LP2 CHECK VALVE	\$23.884.30
Jul-23 PURCHASE AND INSTALL SOFT START LP1 5	12,575.13
Aug-23 REPLACED PUMP 1 GUIDE RAILS	\$7,658.20
Sep-23 CLEANED LS	\$5,457.15
Nov-23 CLEANED LS	\$3,004.33
Dec-23 CLEANED LS	\$2,740.90
Jan-24 CLEANED LS Feb-24 REPLACE LP1	\$3,598.82 \$64.461.54
Feb-24 REPLACE LP1 Feb-24 CLEANED LS	\$2,566,76
Apr-24 PULLED AND CLEAN LIFT PUMPS	\$3,862.58
	\$13,753.20
	10,586.96
Jun-24 PULLED AND CLEANED LIFT PUMPS	\$3,520.37
	586,214.50

	LIFT STATION #2	
REPAIR DATE	DESCRIPTION	COST
		\$5,081.63 \$12,164.02 \$2,246.24 \$37,950.00
	ANED LIFT STATION LACED HYDRO RANGER AL	\$2,020.88 \$3,583.75 \$57,441.89

LIFT STATION #3

REPAIR		
DATE	DESCRIPTION	COST
	REPAIRED LP1	\$5,357.65
	REPLACED ATS	\$5,081.63
Sep-18	REPLACED GENERATOR REPLACED FLOODED EQUIPMENT	\$37,950.00
Jan-19	REPLACED FLOODED EQUIPMENT	\$8,500.00
	TOTAL	\$56,889.28

WATER LINE REPAIRS		May 40 40544 OLIODEWEW	60.047.55
REPAIR DATE ADDRESS	COST	Mar-19 19511 SHOREVIEW - I Mar-19 7806 BEAVER LAKE - C Jan-19 20515 RIVERSIDE PINES - C	\$2,347.55 \$3,399.42 \$2,197.77
Jan-15 8627 PINES PLACE - C	\$4,328.75	Mar-19 8510 PINES PLACE - C Apr-19 8343 ATASCOCITA LAKE WAY - I	\$2,932.66 \$5,779.41
Jun-15 21222 ATASCOCITA PLACE - I	\$2,135.64	Apr-19 KINGS PARKWAY;FM 1960	\$4,448.37
Jun-15 PINE ECHO;PINE SHORES - C	\$4,643.85	May-19 8303 ACAPULCO COVE - I	\$2,789.52
Jun-15 KINGS RIVER;ATASCOCITA SHORES - I	\$2,467.00	May-19 8346 ATASCOCITA LAKE WAY - C	\$4,363.14
Jun-15 7803 LAKE MIST - C Jun-15 20422 PERRYOAK - C	\$57,350.34 \$3,480.62	May-19 5346 ATASOCITA EARE WAT - C May-19 DISTRICT AREA - METER TESTING Jun-19 7711 PINE CUP - C	\$12,111.00 \$3,314.00
Jun-15 8203 MAGNOLIA GLEN - I	\$2,861.71	Jun-19 8019 SEVENTEENTH GREEN - C	\$8,023.69
Jun-15 20315 ARROW COVE - C	\$3,915.68	Jun-19 20007 EIGHTEENTH FAIRWAY - I	\$2,741.94
Jun-15 PINE ECHO; PINE SHORES - I Jul-15 20339 ATASCOCITA SHORES - C	\$3,967.68	Jun-19 8307 LAUREL LEAF - I	\$2,899.79
	\$6,434.08	Jul-19 7525 FM 1960 - I	\$2,832.29
Jul-15 CLEANED AND OPERATED VALVES	\$10,293.06	Jul-19 8419 PINE SHORES - C	\$5,084.61
Mar-15 8406 ATASCOCITA LAKE WAY - C	\$2,491.30	Jul-19 KINGS PARKWAY FV - C	\$2,641.50
Sep-15 7903 DEATON - C	\$2,727.43	Aug-19 8742 TIMBER VIEW - C	\$10,641.36
Oct-15 7710 HURST FOREST - C	\$4,325.73	Sep-19 8603 PINES PLACE - C	\$5,173.78
Oct-15 20510 SUNNY SHORES - C	\$3,199.05	Aug-19 8514 PINES PLACE - C	\$4,298.80
Oct-15 20206 ATASCOCITA LAKE Oct-15 8334 BUNKER BEND - C Oct-15 20543 ATASCOCITA SHORES - C	\$1,366.75 \$7,911.10	Oct-19 8026 TWEFLTH FAIRWAY - C Oct-19 SUNNY SHORES - C Oct-19 PINE ECHO - C	\$4,164.82 \$2,476.59 \$2,893.00
Oct-15 20543 ATASCOCTTA SHORES - C	\$3,394.63	Oct-19 PINES PLACE - C	\$2,893.00
Oct-15 8723 PINES PLACE - C	\$3,747.85	Oct-19 PINES PLACE - C	\$27,052.51
Oct-15 20506 ATASCOCTTA SHORES - C	\$3,661.83	Nov-19 7011 FM 1960 - C	\$8,828.37
Sep-15 20310 SPOONWOOD - C	\$11,368.97	Dec-19 19514 SANDY SHORE - C	\$3,340.57
Oct-15 8331 LAUREL LEAF - C	\$3,068.52	Dec-19 20914 ATASCOCITA POINT - C	\$4,932.70
Oct-15 6300 FM 1960 EAST	\$5,442.06	Dec-19 20123 SUNN Y SHORES - C	\$4,088.15
Oct-15 20319 ATASCOCITA SHORES	\$9,045.70	Jan-20 8423 ATSCOCITA LAKE WAY - C	\$3,494.87
Oct-15 8022 TWELFTH FAIRWAY - C	\$12,269.95	Jan-20 20415 WOODSONG - I	\$2,375.39
Nov-15 20407 SUNNY SHORES - C	\$2,556.33	Jan-20 8727 PINES PLACE - I	\$4,031.01
Oct-15 19523 AUTUMN CREEK - C	\$5,227.53	Jan-20 7503 KINGS RIVER - C	\$3,475.19
Oct-15 19607 AUTUMN CREEK - C	\$2,661.06	Jan-20 7702 PINEHURST SHADOW - C	\$5,211.67
Nov-15 20006 LEGEND OAK - C	\$4,049.35	Feb-20 8015 SEVENTEENTH GREEN - C	\$8,899.16
Nov-15 20339 ALLEGRO SHORES - C	\$4,935.76	Feb-20 19503 ATASCOCITA SHORES - I	\$3,740.17
Nov-15 20014 EIGHTEENTH FAIRWAY - I	\$6,256.40	Jan-20 8318 BUNKER BEND - C	\$3,834.88
Dec-15 20115 ATASCOCITA SHORES - I	\$4,903.00	Dec-19 20266 IVY POINT - C	\$3,246.32
Jan-16 8007 SEVENTEENTH GREEN - I Nov-15 8602 PINE SHORES - I	\$2,083.81 \$2,102.09	Jan-20 8727 PINES PLACE - C Mar-20 20220 ATASCOCITA SHORES - C	\$3,246.32 \$5,074.19 \$2,887.00
Feb-16 20510 RIVERSIDE PINES - C	\$6,046.17	Mar-20 8503 PINES PLACE - c	\$3,289.96
Feb-16 8003 HURST FOREST - C	\$4,834.19	Apr-20 8114 PINE GREEN - c	\$3,466.05
Nov-15 20010 EIGHTEENTH FAIRWAY - I	\$3,280.48	May-20 7811 TAMARRON COURT - C	\$8,874.93
Jan-16 19511 SWEETGUM FOREST - C	\$2,225.98	May-20 19510 SWEETGUM FOREST - C	\$3,317.36
Jan-16 8014 PINE CUP - I	\$2,097.78	May-20 8707 PINES PLACE - I	\$2,152.24
Dec-15 8300 FM 1960 EAST - C	\$2,444.82	May-20 20119 ATASCOCITA SHORES - I	\$3,768.72
Jan-16 8007 SEVENTEENTH GREEN - C	\$2,936.31	May-20 20080 SUNNY SHORES - C	\$3,083.68
Mar-16 19619 GAMBLE OAK - C	\$3,442.58	Jul-20 20246 ATASCOCITA LAKE - C	\$3,052.98
Mar-16 20315A SUNNY SHORES - C	\$3,048.30	Aug-20 19710 SWEET FOREST - I	\$3,219.16
May-16 ATASCA OAKS FV - C	\$2,986.82	Aug-20 21102 ATASCOCITA PINES - C	\$3,048.76
May-16 20323 ATASCOCITA SHORES - C	\$3,146.90	Aug-20 20510 RIVERSIDE PINES - C	\$2,261.27
Mar-16 20003 PINEHURST PLACE - C	\$8,421.19	Aug-20 8007 TWELFTH FAIRWAY - C	\$3,812.63
Jun-16 8202 ARROW COVE - C	\$5,925.15	Aug-20 19298 W LAKE HOUSTON - I	\$3,330.52
Jul-16 7807 CHERRY PLACE CT - I	\$2,037.52	Aug-20 20510 PERRYOAK - C	\$6,813.24
May-16 7815 LAKE MIST COURT - I	\$6,193.83	Sep-20 20338 ATASCOCITA SHORES - C	\$9,314.38
Jul-16 8015 SEVENTEENTH GREEN - C	\$2,039.37	Sep-20 FM 1960	\$5,203.91
Jul-16 19623 ALITUMN CREEK - C	\$7,138.91	Sep-20 20518 FOREST STREAM - C	\$9,852.50
	\$2,703.02	Sep-20 8338 BUNKER BEND - I	\$2,255.06
Jul-16 15507 AUTUMN CREEK - C Oct-16 20347 ACAPULCO COVE - C Sep-16 8523 PINES PLACE - C Oct-16 20103 MAGNOLIA BEND - C	\$3,782.50 \$3,078.73 \$3,567.03	Oct-20 19818 SWEETGUM FOREST - C Oct-20 8003 SEVENTEENTH GREEN - C Oct-20 8002 TWELFTH FAIRWAY - I	\$4,106.41 \$4,457.91 \$2,493.66
Oct-16 20103 MAGNOLIA BEND - C	\$3,567.03	Oct-20 8002 TWELFTH FAIRWAY - I	\$2,493.66
Oct-16 6725 ATASCOCITA ROAD - C	\$3,655.78	Oct-20 8300 FM 1960 - C	\$2,290.03
Nov-16 8010 TWELFTH FAIRWAY - C	\$3,400.30	Oct-20 FM 1960	\$18,984.35
Nov-16 8111 PINE GREEN - C	\$2,094.02	Nov-20 8311 ATASCOCITA LAKE - I	\$3,494.13
Nov-16 19918 SWEETGUM FOREST - C	\$2,748.21	Dec-20 20319 SPOONWOOD - I	\$2,915.18
Nov-16 6626 FM 1960 EAST - C	\$3,515.75	Jan-21 20110 ATASCOCITA LAKE - I	\$2,994.38
Dec-16 7910 SEVENTEENTH GREEN - C	\$4,720.61	Feb-21 8722 TIMBER VIEW - C	\$4,492.50
Dec-16 20331 ACAPULCO COVE - C	\$4,653.77	Mar-21 7625 FM 1960 E - I	\$3,101.73
Dec-16 20342 ALLEGRO SHORES - C	\$4,723.76	Mar-21 7710 LAGO VISTA - I	\$3,425.63
Dec-16 7501 FM 1960 EAST - C	\$23,597.73	Mar-21 8215 AMBER COVE - C	\$4,616.04
Feb-17 20006 LUCIA - I	\$2,046.02	Mar-21 19240 W LAKE HOUSTON	\$2,836.16
Mar-17 8319 LAUREL LEAF - C	\$4,390.59	Apr-21 7214 FM 1960	\$6,558.36
Jan-17 20266 IVY POINT - C	\$2,705.39	Apr-21 FM 1960	\$15,726.20
Mar-17 20010 FAWN HOLLOW - C	\$2,341.45	Feb-21 8019 SEVENTEENTH GREEN - C	\$5,775.22
Mar-17 8739 PINES PLACE - C	\$6,007.08	May-21 19211 W LAKE HOUSTON	\$10,233.38
Apr-17 19510 SUNCOVE -C	\$2,603.08	May-21 7501 FM 1960	\$4,346.71
May-17 20335 ACAPUI CO COVE - I	\$2,286.13	Jul-21 7711 LAGO VISTA - C	\$3,852.26
May-17 8323 LAUREL LEAF - C	\$3,258.79	Aug-21 20214 ATASCOCITA LAKE - I	\$3,337.85
May-17 7815 Magnolia Cove Ct	\$2,803.37	Aug-21 6924 FM 1960 C	\$5,161.89
Jun-17 8735 PINES PLACE DR - C	\$3,545.23	Aug-21 6721 FM 1960 - C	\$3,075.58
Jun-17 20411 Spoonwood Dr	\$2,153.64	May-21 7811 LAKE MIST - C	\$24,526.57
Jul-17 REPAIRED 7 COMMERCIAL METERS	\$2,794.00	Oct-21 19300 W LAKE HOUSTON - C	\$5,678.55
May-17 MATERIALS FOR 16 VALVES	\$17,811.55	Sep-21 19911 SWEETGUM FORET - C	\$4,143.90
Jul-17 INSTALLED INTERCONNECT VALVE	\$11,438.22	Oct-21 7927 FM 1960 EAST - C	\$4,477.16
Jul-17 19611 PINE ECHO DR	\$3,661.53	Nov-21 7811 FM 1960 EAST - C	\$5,720.81
May-17 INSTALLED 16-INCH VALVE 7351 FM 1960	\$8,627.16	Nov-21 KROGER - INSTALL VALVE	\$17,056.33
Jun-17 INSTALLED 16-INCH INSTA-VALVE 72151 FM 1960	\$37,291.88	Jan-22 8306 BUNKER BEND - I	\$2,877.33
Jun-17 INSTALLED 2' IRR SHORT TAP AND METER	\$3,000.00	Jan-22 20015 SWEETGUM FOREST - C	\$4,541.02
Sep-17 8323 REBAWOOD - C	\$10,216.71	Jan-22 20246 ATASCOCITA LAKE - I	\$20,955.95
Sep-17 8026 SEVENTEENTH GREEN - I	\$2,266.92	Feb-22 8323 LAUREL LEAF - I	\$4,076.94
Sep-17 7807 CHERRY PLACE CT - C	\$9,872.10	Feb-22 20246 ATASCOCITA LAKE - I	\$6,328.69
May-17 8619 PINES PLACE - C	\$2,353.85	Feb-22 7927 FM 1960 EAST - C	\$1,655.06
Oct-17 19611 PINE ECHO - C	\$7,316.28	Feb-22 20515 RIVERSIDE PINES - I	\$1,250.47
Jul-17 8300 FM 1960 METER	\$9,362.10	Mar-22 8538 ATASCOCITA LAKE - C	\$7,622.45
Oct-17 8610 TIMBER VIEW - C	\$2,079.00	Feb-22 8514 FM 1960 EAST - C	\$9,852.67
Oct-17 8410 BUNKER BEND - C	\$2,578.62	Mar-22 20007 ATASCA VILLAS - C	\$5,805.67
Oct-17 8030 TWELFTH FAIRWAY - C	\$3,143.95	Mar-22 6811 ATASCOCITA ROAD - I	\$3,559.63
Nov-17 20430 PERRYOAK-C	\$8,210.09	Mar-22 20010 EIGHTEENTH FAIRWAY - I	\$2,332,24
Dec-17 8423 REBAWOOD - C	\$4,573.32	Apr-22 7435 FM 1960 EAST	\$3,796.83
Oct-17 8723 PINES PLACE - C	\$2,539.85	Mar-22 20403 WOODSONG COURT - I	\$6,496.32
Dec-17 20419 ATASCOCITA SHORES	\$2,359.29	Apr-22 8001 FM 1960	\$3,636.70
Jan-18 8010 REBAWOOD - C	\$3,666.96	Apr-22 20927 ATASCOCITA POINT - I	\$2,580.40
Jan-18 20015 LEGEND OAKS - C	\$1,313.40	Apr-22 19511 SANDY SHORE - C	\$9,293.63
Feb-18 8118 PINE GREEN - C	\$3,106.23	Apr-22 20319 ATASCOCITA SHORE - C	\$12,290.99
Feb-18 8603 SUMMIT PINES - C	\$2,019.63	Apr-22 8107 REBAWOOD - C	\$5,303.41
Jan-18 8726 TIMBER VIEW - C	\$2,375.25	May-22 7603 KINGS RIVER CIRLE - I	\$3,145.59
Mar-18 8338 ATASCOCITA LAKE WAY - C	\$4,431.94	May-22 8134 TWELFTH FAIRWAY - C	\$9,969.80
Apr-18 8214 SHOREGROVE - C	\$8,804.99	Jun-22 20004 PINEHURST BEND - I	\$3,075.90
Apr-18 8019 REBAWOOD - C	\$2,935.94	Jun-22 8411 FM 1960 - C	\$10,187.16
Apr-18 20419 SPOONWOOD - C	\$3,145.69	Jun-22 8751 FM 1960 - C	\$10,013.35
Apr-18 7814 TWELFTH FAIRWAY - C	\$4,227.35	Jul-22 8406 ATASCOCITA LAKE WAY - C	\$6,765.95
May-18 8014 PINE CUP - C	\$3,541.21	Aug-22 7914 TWELFTH FAIRWAY - I	\$2,174.74
May-18 19520 PINEHURST TRAIL - C	\$6,334.31	Aug-22 8006 FM 1960 - C	\$8,048.30
May-18 ATASCA OAKS;FM 1960-C	\$3,150.28	Sep-22 21010 KINGS RIVER PT - I	\$4,455.34
Mar-18 8731 PINES PLACE - C	\$3,431.57	Sep-22 19615 HURSTWOOD - C	\$3,526.51
Jun-18 20007 PINEHURST BEND - I	\$2,164.48	Sep-22 8009 FM 1960 - i	\$4,202.40
Jun-18 8710 FM 1960	\$4,686.21	Jun-22 6920 FM 1960 - C	\$8,048.30
Apr-18 20503 ATASCOCITA SHORES - C	\$6,436.23	Jun-22 8751 FM 1960 - C	\$21,423.63
Aug-18 20019 SWEETGUM FOREST - I	\$3,458.34	Oct-22 20218 ATASCOCITA SHORE - I	\$4,351.92
Jul-18 8739 PINES PLACE - C	\$7,779.47	Oct-22 6603 ATASCOCITA ROAD - C	\$7,808.19
Aug-18 20228 SUNNY SHORES - C	\$4,672.74	Oct-22 20014 ATASCA VILLAS - C	\$2,462.50
Aug-18 7806 PINE GREEN - C	\$2,125.90	Oct-22 19515 SANDY SHORE - I	\$2,687.60
Aug-18 ATASCOCITA SHORES	\$12,704.48	Nov-22 20915 ATASCOCITA POINT - I	\$2,145.94
Aug-18 8306 BUNKER BEND - C	\$2,266.60	Dec-22 8010 TWELFTH FAIRWAY - I	\$4,943.21
Aug-18 20015 LEGEN OAKS - C	\$2,579.92	Dec-22 8747 FM 1960 EAST - C	\$4,441.25
Sep-18 8222 AMBER COVE - C	\$4,297.22	Dec-22 7807 BEAVER LAKE CT - C	\$4,419.61
Sep-18 20327 ACAPULCO COVE - C	\$4,867.77	Feb-23 7810 SEVENTEENTH GREEN - c	\$3,999.01
Sep-18 8203 AMBER COVE - C	\$3,181.84	Jan-23 20022 ATASCA VILLAS - C	\$2,308.08
Oct-18 8519 REBAWOOD - C	\$4,589.81	Jan-23 6920 FM 1960 - C	\$12,038.40
Oct-18 20330 ATASCOCITA SHORES - I	\$5,149.74	Feb-23 7722 TWELFTH FAIRWAY - C	\$1,153.30
Oct-18 20320 ATSCOCITA SHORES - C	\$5,654.12	Mar-23 7819 LAKE MIST COURT - C Mar-23 21010 KINGS RIVER PT - I Mar-23 20511 RIVERSIDE PINES - C	\$2,819.59 \$8,195.67 \$3,274.64
		Apr-23 20010 SWEETGUM FOREST - C Aug-23 7814 TWELFTH FAIRWAY - C	\$3,274.64 \$8,643.35 \$3,183.23
		Aug-23 8003 PINEHURST TRAIL - C Aug-23 34 KINGS RIVER COURT - C	\$3,800.19 \$5,359.41
		Aug-23 7402 KINGS RIVER COURT - I Sep-23 19511 SWEETGUM FOREST - C	\$3,359.40 \$8,640.46
		Oct-23 LAKE HOUSTON PARKWAY - C Oct-23 20022 ATASCA VILLAS - C Oct-23 19240 W LAKE HOUSTON	\$12,773.77 \$2,860.90 \$13,739.55
		Jan-24 8003 PINE CUP - C Nov-23 8002 PINE GREEN	\$1,620.04 \$7,720.90
		Jan-24 19510 SWEETGUM FOREST - C Jan-24 8430 BUNKER BEND - C	\$2,534.54 \$5,477.65
		Jan-24 8419 REBAWOOD Feb-24 8415 PINES PLACE - C Feb-24 8602 FM 1960	\$1,463.24 \$4,830.06 \$2,238.50
		Feb-24 20350 ALLEGRO SHORES - C Jan-24 6603 ATASCA OAKS - C	\$7,546.00 \$2,352.35
		Mar-24 19300 W LAKE HOUSTON - C Mar-24 8006 FM 1960 - C	\$12,763.51 \$4,496.99
		Apr-22 8515 PINE SHORES - C Apr-24 7710 LAGO VISTA - C May-24 20522 FOREST STREAM - C	\$2,739.00 \$4,096.22 \$16,602.50
		May-24 70522 FOREST STREAM - C May-24 7525 FM 1960 Apr-24 8019 SEVENTEENTH GREEN - C	\$5,002.25 \$5,223.92
		May-24 7525 FM 1960	\$25,348.55
TOTAL	\$659,898.93	TOTAL	\$1,396,947.95

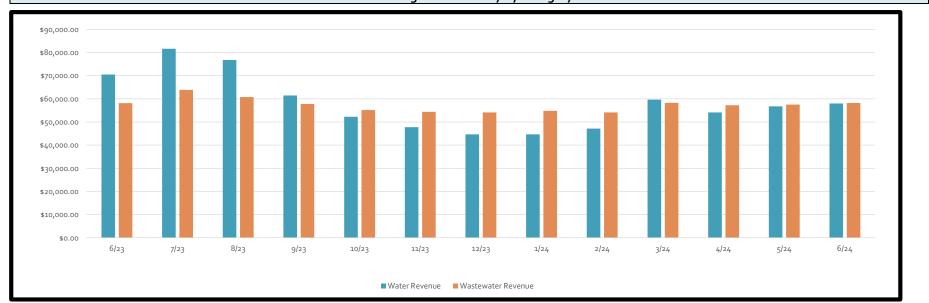
SEWER LINE REPAIRS								
REPAIR								
DATE	ADDRESS	COST						
	19703 FAIRWAY ISLAND - C	\$2,860.0						
	20019 SWEETGUM FOREST - C	\$4,083.2						
	7803 LAKE MIST - C	\$3,085.0						
	GOLF COURSE STORM LINE	\$9,459.6						
	20314 ALLEGRO SHORES - C	\$5,720.3						
	20511 PERRYOAK - C	\$3,025.0						
	3307 REBAWOOD - C	\$8,307.7						
	3218 AMBER COVE - I	\$2,731.4						
	20014 EIGHTEENTH FAIRWAY - C	\$37,580.5						
	20014 EIGHTEENTH FAIRWAY - C	\$3,200.						
	LIFT STATION 1	\$2,453.9						
	PURCHASED 18" CHECK VALVE	\$14,522.						
	3307 REBAWOOD - I	\$3,090.						
	7907 PINE GREEN - I	\$2,223.1						
	GIS Survey	\$5,780.0						
	GIS Survey	\$7,760.0						
	GIS Survey	\$2,760.0						
	3314 BUNKER BEND - C	\$3,502.4						
	20303 SPOONWOOD - C	\$2,626.						
	19706 FAIRWAY ISLAND - C	\$4,876.0						
	20303 SPOONWOOD - I	\$2,531.3						
	B314 BUNKER BEND - C	\$2,750.0						
	20102 ATASCOCITA SHORES - C	\$2,750.0						
	20303 SPOONWOOD - C	\$2,026.2						
	21219 KINGS RIVER POINT	\$6,100.0						
	21219 KINGS RIVER POINT	\$4,535.						
	3318 BUNKER BEND	\$38,222.						
	3731 PINES PLACE	\$9,578.						
	8743 PINES PLACE	\$5,679.0						
	SUNNY SHORES	\$7,579.						
	21219 KINGS RIVER POINT	\$8,863.2						
	SUNNY SHORES; COUNTRY CLUB	\$59,876.						
	COUNTRY CLUB	\$6,291.9						
	TWELFTH FAIRWAY;FAIRWAY ISLAND	\$4,988.						
	DISTRICT AREA - TV STORM LINES	\$3,834.						
	8743 PINES PLACE - SEWER MAIN	\$68,934.4						
	7927 FM 1960 EAST - C	\$4,380.						
	3338 BUNKER BEND	\$2,735.						
	8006 FM 1960	\$3,698.9						
	8415 PINES PLACE	\$4,245.4						
	20402 PERRY OAK - I	\$4,371.						
	3730 TIMBER VIEW - I	\$3,310.6						
	7625 FM 1960 E - C	\$14,305.9						
	7903 PINE GREEN - C	\$7,069.2						
	19903 SWEETGUM FOREST - I	\$2,458.						
	8423 ATASCOCITA LAKE WAY - I	\$2,240.0						
	8423 ATASCOCITA LAKE WAY - I	\$5,445.0						
	8515 PINES PLACE - C	\$7,438.						
	20018 ATASCA VILLAS - I	\$7,847.2						
	18710 ATASCA OAKS - C	\$5,666.						
	8006 FM 1960 - C	\$3,259.						
	7802 TAMARRON - C	\$3,437.						
	7710 LAGO VISTA - I	\$2,440.						
	8019 SEVENTEENTH GREEN - I	\$3,656.4						
	B311 FM 1960 - I	\$2,700.8						
	3322 BUNKER BEND	\$4,437.0						
Jul-24	8019 SEVENTEENTH GREEN - C	\$4,609.7						
	TOTAL	6462 045						
		\$463,945.5						



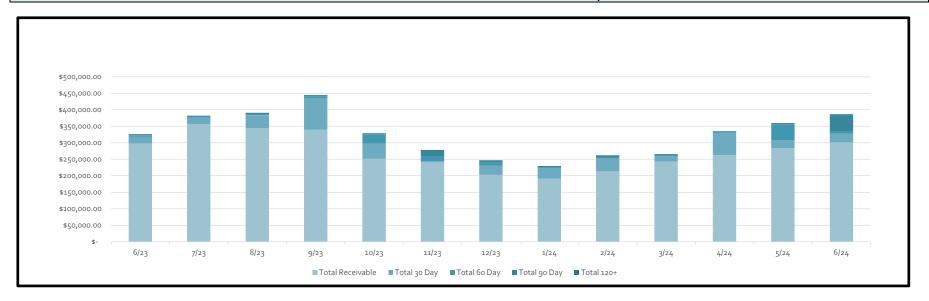
Billing Summary

Description	Jul-23	Jul-24
Number of Accounts Billed	1949	1936
Avg Water Use for Accounts Billed in gallon	21,930	17,236
Total Billed	\$ 295,980	\$ 247,032
Total Aged Receivables	\$ 1,355	\$ 54,328
Total Receivables	\$ 297 , 336	\$ 301,360

12 Billing Month History by Category



12 Month Accounts Receivable and Collections Report



Date	Total Receivable	Total 30 Day	Total 6o Day	Total 90 Day	Total 120+
6/23	\$ 297,335.93	\$ 21,496.78	\$ 2,636.14	\$ 1,626.72	\$ 2,732.12
7/23	\$ 356,227.42	\$ 19,807.04	\$ 2,876.34	\$ 691.05	\$ 2,673.51
8/23	\$ 343,653.61	\$ 39,801.43	\$ 3,547.64	\$ 2,010.24	\$ 1,991.10
9/23	\$ 339,559-33	\$ 96,520.29	\$ 5,165.35	\$ 1,569.29	\$ 1,966.68
10/23	\$ 251,370.60	\$ 46,047.01	\$ 27,329.55	\$ 1,136.42	\$ 3,031.03
11/23	\$ 240,321.82	\$ 4,198.39	\$ 15,498.51	\$ 15,522.11	\$ 2,610.15
12/23	\$ 202,636.80	\$ 27,512.17	\$ 11,410.82	\$ 1,425.26	\$ 3,646.95
1/24	\$ 191,325.16	\$ 31,042.61	\$ 2,368.47	\$ 1,252.27	\$ 3,416.43
2/24	\$ 213,519.54	\$ 39,310.94	\$ 4,128.51	\$ 1,490.69	\$ 3,292.08
3/24	\$ 243,629.22	\$ 15,756.00	\$ 2,181.28	\$ 1,437.28	\$ 2,437.50
4/24	\$ 262,253.79	\$ 67,662.29	\$ 2,223.29	\$ 1,213.38	\$ 1,912.19
5/24	\$ 284,006.01	\$ 23,528.19	\$ 48,160.74	\$ 1,508.74	\$ 2,800.62
6/24	\$ 301,359.81	\$ 26,225.16	\$ 8,126.15	\$ 47,342.00	\$ 3,387.17

Board Consideration to Write Off	\$0.00	
Board Consideration Collections	\$0.00	8/1/2024
Delinquent Letters Mailed	125	7/5/2024
Delinquent Tags Hung	75	7/22/2024
Disconnects for Non Payment	20	7/29/2024



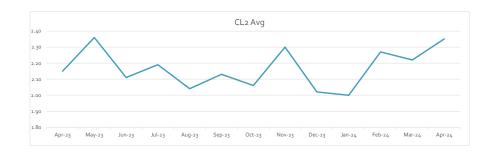
Water Production and Quality

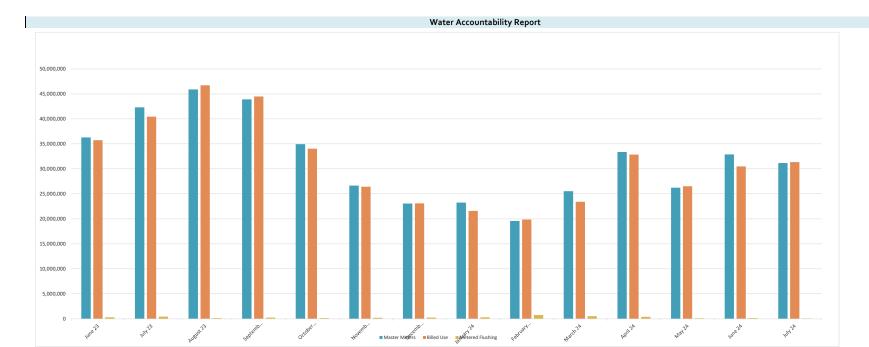
Water Quality Report - Disinfection Monitoring

Current Annual Avg

2.17

Date	CL ₂ Avg
Apr-23	2.15
May-23	2.36
Jun-23	2.11
Jul-23	2.19
Aug-23	2.04
Sep-23	2.13
Oct-23	2.06
Nov-23	2.30
Dec-23	2.02
Jan-24	2.00
Feb-24	2.27
Mar-24	2.22
Apr-24	2.35





	Water Accountability Report Historical											
Month	Read Date	Number of Connections	Calendar Month Pumped	Master Meters	Billed Use	Master Meters - Billed Use,	Master Meters - Billed Use / Billed Use, %	Metered Flushing	Gal.s Loss (-)	Accounted For %	Non Metered Water	Supplied HC151 Interconnect
Jun-23	6/26/23	1953	36,905,000	36,278,000	35,731,000	547,000	1.51%	305,200	241,800	99%	0	
Jul-23	7/27/23	1953	43,583,000	42,304,000	40,439,000	1,865,000	4.41%	436,500	1,428,500	97%	0	
Aug-23	8/24/23	1954	52,734,000	45,896,000	46,711,000	-815,000	-1.78%	131,800	(2,329,500)	105%	1,382,700	
Sep-23	9/25/23	1954	38,097,000	43,908,000	44,480,000	-572,000	-1.30%	225,400	(848,400)	102%	51,000	
Oct-23	10/27/23	1954	33,447,000	34,938,000	34,047,000	891,000	2.55%	155,200	26,300	100%	709,500	
Nov-23	11/27/23	1955	25,666,000	26,651,000	26,414,000	237,000	0.89%	200,000	(109,000)	100%	146,000	
Dec-23	12/26/23	1955	25,593,000	23,051,000	23,079,000	-28,000	0.00	225,000	(379,000)	102%	126,000	
Jan-24	1/26/24	1955	23,230,000	23,263,000	21,595,000	1,668,000	0.07	297,400	1,370,600	94%	0	
Feb-24	2/22/24	1954	22,392,000	19,586,000	19,867,000	-281,000	-1.43%	735,000	(1,046,000)	105%	30,000	
Mar-24	3/22/24	1954	29,142,000	25,510,000	23,403,000	2,107,000	8.26%	514,000	1,593,000	94%	0	
Apr-24	4/25/24	1954	30,819,000	33,367,000	32,842,000	525,000	1.57%	396,000	129,000	100%	0	
May-24	5/23/24	1955	31,824,000	26,217,000	26,509,000	-292,000	-1.11%	111,885	(763,885)	103%	360,000	1
Jun-24	6/25/24	1955	30,450,000	32,878,000	30,492,000	2,386,000	7.26%	139,785	2,219,215	99%	27,000	2,040,000
Jul-24	7/23/24	1954	33,162,000	31,160,000	31,335,000	-175,000	-0.56%	65,577	(248,077)	104%	7,500	900,000

				HC 13:	Pymts for 01/1	/23 - 01/31/23			
Web - CC	CC ACH	CC Instapay	IVR - CC	Web - Eck	Instapay - Eck	Bank ACH	IVR - Eck	Uscan	Ureceivables
245	1/2	42	30	00	/	501	Total Pay	yments	1760
					Pymts for 02/3				
Web - CC 354	179	CC Instapay 42	IVR - CC 35	Web - Eck	Instapay - Eck 10	Bank ACH 498	IVR - Eck	Uscan 102	Ureceivables 372
							Total Pay	yments	1734
Web - CC 266	CC ACH	CC Instapay	IVR - CC		Pymts for 03/2 Instapay - Eck	Bank ACH	IVR - Eck	Uscan	Ureceivables
200	179	53	30	85	9	511	53 Total Pay	93	537
				HC 132	Pymts for 04/3	/23 - 04/30/23	Totalra	yments	1022
Web - CC 256	CC ACH	CC Instapay 65	IVR - CC	Web - Eck 97	Instapay - Eck 8	Bank ACH	IVR - Eck	Uscan 284	Ureceivables 298
					Pymts for o5/1	./23 - 05/31/23	Total Pay	yments	1776
Web - CC 251	CC ACH	CC Instapay 40	IVR - CC	Web - Eck 80	Instapay - Eck	Bank ACH	IVR - Eck	Uscan	Ureceivables
-3-	-/4	40	30	00		3+3	45 Total Pay	305 vments	1796
				HC 132	Pymts for o6/2	/23 - 06/30/23			,,
Web - CC 257	183	CC Instapay	IVR - CC	Web - Eck	Instapay - Eck	Bank ACH	IVR - Eck	Uscan 308	Ureceivables 349
							Total Pay	yments	1852
					Pymts for 07/1				
Web - CC 262	182	CC Instapay 44	IVR - CC 47	Web - Eck 89	Instapay - Eck	Bank ACH 521	IVR - Eck	Uscan 303	Ureceivables 300
				HC 132	Pymts for o8/1	/23 - 08/31/23	Total Pay	yments	1801
Web - CC 267	186	CC Instapay	IVR - CC	Web - Eck	Instapay - Eck	Bank ACH	IVR - Eck	Uscan 368	Ureceivables 291
,		33	<i>J</i> ,		Pymts for 09/1		Total Pay		1863
Web - CC	CC ACH	CC Instapay	IVR - CC		Instapay - Eck	Bank ACH	IVR - Eck	Uscan	Ureceivables
240	186	42	31	97	16	514	41 Total Pay	356	258
				HC 13	Pymts for 10/1	/23 - 10/31/23	Totalra	yments	1/01
Web - CC 254	CC ACH 178	CC Instapay	IVR - CC 53	Web - Eck	Instapay - Eck	Bank ACH	IVR - Eck	Uscan 301	Ureceivables 240
,					2 Pymts for 11/1		Total Pay		1770
Web - CC	CC ACH	CC Instapay	IVR - CC	Web - Eck	Instapay - Eck	Bank ACH	IVR - Eck	Uscan	Ureceivables
273	177	48	48	123	14	518	38	338	258
				HC 132	Pymts for 12/0	1/23 - 12/31/23	Total Pay	yments	1835
Web - CC 250	CC ACH 176	CC Instapay	IVR - CC	Web - Eck	Instapay - Eck	Bank ACH	IVR - Eck	Uscan 370	Ureceivables 226
				HC 132	Pymts for 01/1	/24 - 01/31/24	Total Pay	yments	1775
Web - CC 302	183	CC Instapay	IVR - CC	Web - Eck	Instapay - Eck	Bank ACH	IVR - Eck 46	Uscan 359	Ureceivables 240
		,			Pymts for 02/1		Total Pay		1866
Web - CC	CC ACH	CC Instapay	IVR - CC	Web - Eck	Instapay - Eck	Bank ACH	IVR - Eck	Uscan	Ureceivables
252	181	47	42	100	10	520	Total Pay	379	1840
				HC 132	Pymts for 03/1	/24 - 03/31/24	Totalra	yments	1040
Web - CC 263	CC ACH 178	CC Instapay 45	IVR - CC 37	Web - Eck	Instapay - Eck	Bank ACH 529	IVR - Eck 48	Uscan 326	Ureceivables 242
	,		<i>3</i> ′		Pymts for 04/1		Total Pay		1769
Web - CC	CC ACH	CC Instapay	IVR - CC	Web - Eck	Instapay - Eck	Bank ACH	IVR - Eck	Uscan	Ureceivables
2/4	1/4	50	4/		Pymts for os/1	534 /24 - 05/31/24	Total Pay	341 yments	1814
Web - CC	CC ACH	CC Instapay	IVR - CC		Instapay - Eck	Bank ACH	IVR - Eck	Uscan	Ureceivables
270	179	59	54	97	19	535	40 Total Pay	355	230
				HC 132	Pymts for o6/1	/24 - 06/30/24	TOLATEA	yments	1838
Web - CC 238	CC ACH 178	CC Instapay	IVR - CC 37	Web - Eck	Instapay - Eck	Bank ACH	IVR - Eck	Uscan 312	Ureceivables 211
230	2,0	- 55	5/	74		323	Total Pay		1689
					Pymts for 07/1	/24 - 07/31/24			
Web - CC 268	187	CC Instapay 54	IVR - CC 53	Web - Eck 98	Instapay - Eck	Bank ACH 529	IVR - Eck	Uscan 315	Ureceivables 160
							Total Pay	yments	1720
CC ACH = CC Instapay = IVR - CC = Web - Eck = Instapay Eck Bank ACH = IVR - Eck = Uscan =	Customers Customer Customer Customer Customers Customers Customer Customer Customer	set up for re used the sca made a credi made a payi used the sca set up for re made a payi mailed in pa	it card payminent by checon code on bill corring draft ment by checon yment to PC	t with their c I to make a pent by phone the online I to make a pent with their bent bent bent bent bent bent bent bent	payment with co payment with co ank account	heck			

Go Green! Think before you print.

Cabad#	District	Asset ID	Apost Description	Accet Address	Activity Code	Activity Description			re you print.
Sched#	District	Asset ID HC132-LS1	Asset Description Harris County MUD # 132 - Lift	Asset Address 8411 Fm 1960 Rd	Activity Code	Activity Description One Month Generator	Interval	8/1/2024	
<u>7308</u>	HC132	HC132-LS1	Station # 1	E 1960 Rd	PM1MGENLD	Load Test PM (Mechanical) must verify	1-M	8/1/2024	9/1/2024
2440	HC132	HC132-LS1	Harris County MUD # 132 - Lift Station # 1	8411 Fm 1960 Rd E	PM6MMECHL	Six Month Mechanical Lubrication PM (Mechanical)	12-M	10/20/2023	9/1/2024
7309	HC132	HC132-LS2	Harris County MUD # 132 - Lift Station # 2	7603 Kings River Dr LS2	PM1MGENLD		1-M	7/5/2024	9/1/2024
5353	HC132	HC132-LS2	Harris County MUD # 132 - Lift Station # 2	7603 Kings River Dr LS2	PM6MMECHL	Six Month Mechanical Lubrication PM (Mechanical)	12-M	9/20/2023	9/1/2024
2442	HC132	HC132-LS3	Harris County MUD # 132 - Lift Station # 3	21310 Atascocita Point Dr	PM6MMECHL	Six Month Mechanical Lubrication PM (Mechanical)	12-M	9/20/2023	9/1/2024
<u>7310</u>	HC132	HC132-LS3	Harris County MUD # 132 - Lift Station # 3	21310 Atascocita Point Dr	PM1MGENLD	One Month Generator Load Test PM (Mechanical) must verify	1-M	7/16/2024	9/1/2024
<u>7311</u>	HC132	HC132-WP1	Harris County MUD # 132 - Water Plant # 1	8502 Rebawood Dr	PM1MGENLD		1-M	7/5/2024	9/1/2024
<u>4938</u>	HC132	HC132-WP1	Harris County MUD # 132 - Water Plant # 1	8502 Rebawood Dr	PM6MMECHL	Six Month Mechanical Lubrication PM (Mechanical)	12-M	9/21/2023	9/1/2024
<u>7312</u>	HC132	HC132-WP2	Harris County MUD # 132 - Water Plant # 2	19441 W Lake Houston Pkwy	PM1MGENLD	One Month Generator Load Test PM (Mechanical) must verify	1-M	7/16/2024	9/1/2024
<u>4939</u>	HC132	HC132-WP2	Harris County MUD # 132 - Water Plant # 2	19441 W Lake Houston Pkwy	PM6MMECHL	Six Month Mechanical Lubrication PM (Mechanical)	12-M	9/19/2023	9/1/2024
<u>1546</u>	HC132	HC132-WP1	Harris County MUD # 132 - Water Plant # 1	8502 Rebawood Dr	PM3MMCHL	Three Month Mechanical Lubrication PM (Mechanical)	3-M	6/12/2024	9/3/2024
<u>1547</u>	HC132	HC132-WP2	Harris County MUD # 132 - Water Plant # 2	19441 W Lake Houston Pkwy	PM3MMCHL	Three Month Mechanical Lubrication PM (Mechanical)	3-M	6/12/2024	9/3/2024
<u>6285</u>	HC132	HC132-LS1	Harris County MUD # 132 - Lift Station # 1	8411 Fm 1960 Rd E	PM6MMCKLV	Six Month Check Valve PM (Mechanical) must verify work type	2-M	4/9/2024	10/1/2024
	HC132	HC132-LS2	Harris County MUD # 132 - Lift Station # 2	7603 Kings River Dr LS2	PMLSCLEAN	Lift Station Cleanup	6-M	5/16/2024	10/1/2024
<u>7059</u>	HC132	HC132-LS3	Harris County MUD # 132 - Lift Station # 3	21310 Atascocita Point Dr	PMLSCLEAN	Lift Station Cleanup	6-M	5/16/2024	10/1/2024
<u>11999</u>	HC132	HC132-WP2- WELL1	HC132-WP2-WELL1 is Well # 1 (WELL1) for Water Treatment Plant # 1 (WP1) in Harris County MUD # 132 (HC132)		WPWTR	Winterize a Water Plant	12-M	11/9/2023	10/31/2024
<u>9147</u>	HC132	HC132-WP1- WELL1	HC132-WP1-WELL1 is Well # 1 (WELL1) for Water Treatment Plant # 1 (WP1) in Harris County MUD # 132 (HC132).	8502 Rebawood Dr	WPWTR	Winterize a Water Plant	12-M	11/3/2023	10/31/2024
<u>9146</u>	HC132	HC132-WP1	Harris County MUD # 132 - Water Plant # 1	8502 Rebawood	WPWTR	Winterize a Water Plant	12-M	9/20/2022	10/31/2024
<u>9148</u>	HC132	HC132-WP2	Harris County MUD # 132 - Water Plant # 2	19441 W Lake Houston Pkwy	WPWTR	Winterize a Water Plant	12-M	9/25/2022	10/31/2024
<u>1394</u>	HC132	HC132-LS1	Harris County MUD # 132 - Lift Station # 1	8411 Fm 1960 Rd E	PM3MADLR	Three Month Communication & Alarm System PM (Electrical)	3-M	8/1/2024	11/1/2024
<u>3151</u>	HC132	HC132-LS1	Harris County MUD # 132 - Lift Station # 1	8411 Fm 1960 Rd E	PM1YIFRSRY		12-M	1/24/2024	11/1/2024
<u>1395</u>	HC132	HC132-LS2	Harris County MUD # 132 - Lift Station # 2	7603 Kings River Dr LS2	PM3MADLR	Three Month Communication & Alarm System PM (Electrical)	3-M	5/21/2024	11/1/2024
<u>3152</u>	HC132	HC132-LS2	Harris County MUD # 132 - Lift Station # 2	7603 Kings River Dr LS2	PM1YIFRSRY	Annual Infrared Survey PM (Electrical) must verify work type	12-M	1/24/2024	11/1/2024
<u>1396</u>	HC132	HC132-LS3	Harris County MUD # 132 - Lift Station # 3	21310 Atascocita Point Dr	PM3MADLR	Three Month Communication & Alarm System PM (Electrical)	3-M	5/7/2024	11/1/2024
	HC132	HC132-LS3	Harris County MUD # 132 - Lift Station # 3	21310 Atascocita Point Dr		Annual Infrared Survey PM (Electrical) must verify work type	12-M	1/24/2024	11/1/2024
	HC132	HC132-WP1	Harris County MUD # 132 - Water Plant # 1	8502 Rebawood Dr	PM1YIFRSRY	Annual Infrared Survey PM (Electrical) must verify work type	12-M	1/24/2024	11/1/2024
	HC132	HC132-WP1	Harris County MUD # 132 - Water Plant # 1	8502 Rebawood Dr	PM3MADLR	Three Month Communication & Alarm System PM (Electrical)	3-M	5/2/2024	11/1/2024
	HC132	HC132-WP2	Harris County MUD # 132 - Water Plant # 2	19441 W Lake Houston Pkwy	PM3MADLR	Three Month Communication & Alarm System PM (Electrical)	3-M	5/3/2024	11/1/2024
<u>3155</u>	HC132	HC132-WP2	Harris County MUD # 132 - Water Plant # 2	19441 W Lake Houston Pkwy	PM1YIFRSRY	Annual Infrared Survey PM (Electrical) must verify work type	12-M	1/24/2024	11/1/2024

Go Green! Think before you print.

hed#	District	Asset ID	Asset Description	Asset Address	Activity Code	Activity Description			Next Sched
<u>7958</u>	HC132	HC132-WP1-	HC132-WP1-GST1 is Ground	8502 Rebawood	ENV1YWSIN	1Y Water Storage Unit	12-M	2/9/2024	1/26/202
		GST1	Storage Tank # 1 (GST1) for	Dr	Р	Inspection			
			Water Treatment Plant # 1						
			(WP1) in Harris County MUD # 132 (HC132).						
7959	HC132	HC132-WP1-	HC132-WP1-GST2 is Ground	8502 Rebawood	ENV1YWSIN	1Y Water Storage Unit	12-M	2/9/2024	1/26/202
		GST2	Storage Tank # 2 (GST2) for	Dr	Р	Inspection			
			Water Treatment Plant # 1			<u> </u>			
			(WP1) in Harris County MUD #						
			132 (HC132).						
<u>7960</u>	HC132	HC132-WP1-	HC132-WP1-HPT1 is Hydro-	8502 Rebawood	ENV1YWSIN	1Y Water Storage Unit	12-M	2/9/2024	1/26/202
		HPT1	pneumatic Pressure Tank # 1	Dr	Р	Inspection			
			(HPT1) for Water Treatment						
			Plant # 1 (WP1) in Harris						
7061	HC132	HC132-WP1-	County MUD # 132 (HC132) HC132-WP1-HPT2 is Hydro-	8502 Rebawood	ENV1YWSIN	1Y Water Storage Unit	12-M	2/9/2024	1/26/202
1301	110132	HPT2	pneumatic Pressure Tank # 2	Dr	P	Inspection	12-101	2/9/2024	1/20/202
			(HPT2) for Water Treatment	<u> </u>	ľ				
			Plant # 1 (WP1) in Harris						
			County MUD # 132 (HC132)						
7962	HC132	HC132-WP1-	HC132-WP1-HPT3 is Hydro-	8502 Rebawood	ENV1YWSIN	1Y Water Storage Unit	12-M	2/9/2024	1/26/202
		HPT3	pneumatic Pressure Tank # 3	Dr	P	Inspection			
			(HPT3) for Water Treatment						
			Plant # 1 (WP1) in Harris						
			County MUD # 132 (HC132).						
<u>7954</u>	HC132	HC132-WP2-	HC132-WP2-GST1 is Ground	19441 W Lake	ENV1YWSIN	1Y Water Storage Unit	12-M	2/9/2024	1/26/202
		GST1	Storage Tank # 1 (GST1) for	Houston Pkwy	P	Inspection			
			Water Treatment Plant # 2						
			(WP2) in Harris County MUD #						
7050	110422	HC132-WP2-	132 (HC132).	10111 W Lake	ENV1YWSIN	AV Motor Ctorogo Unit	12-M	2/9/2024	1/26/202
7956	HC132		HC132-WP2-GST2 is Ground	19441 W Lake	P	1Y Water Storage Unit	12-IVI	2/9/2024	1/26/202
		GST2	Storage Tank # 2 (GST2) for	Houston Pkwy	Р	Inspection			
			Water Treatment Plant # 2 (WP2) in Harris County MUD #						
			(WP2) In Harris County MOD #						
7963	HC132	HC132-WP2-	HC132-WP2-HPT1 is Hydro-	19441 W Lake	ENV1YWSIN	1Y Water Storage Unit	12-M	2/9/2024	1/26/202
		HPT1	pneumatic Pressure Tank # 1	Houston Pkwy	P	Inspection		2/0/2021	17207202
			(HPT1) for Water Treatment	. ioudion i kiny	ľ				
			Plant # 2 (WP2) in Harris						
			County MUD # 132 (HC132)						
7957	HC132	HC132-WP2-	HC132-WP2-HPT2 is Hydro-	19441 W Lake	ENV1YWSIN	1Y Water Storage Unit	12-M	2/9/2024	1/26/202
		HPT2	pneumatic Pressure Tank # 2	Houston Pkwy	P	Inspection			
			(HPT2) for Water Treatment	,		·			
			Plant # 2 (WP2) in Harris						
			County MUD # 132 (HC132)						
<u>11943</u>	HC132	HC132	HC132 is Harris County	HC132 District	MWINSPCO	Commercial Water Meter	12-M		2/1/202
			Municipal Utility District # 132	Area	MM	Inspection		- /2/222	
<u>5069</u>	HC132	HC132-LS1	Harris County MUD # 132 - Lift	8411 Fm 1960 Rd	PM1YTRSW	Annual Transfer Switch	12-M	3/6/2024	2/1/202
			Station # 1	E		PM (Electrical) must			
6206	HC132	HC132-LS2	Harris County MUD # 132 - Lift	7603 Kings River	PM6MMCKLV	verify work type	6-M	2/6/2024	2/1/202
0200	IIC 132	ITC 132-L32	Station # 2	Dr LS2	PIVIOIVIIVICKLV	Six Month Check Valve	O-IVI	2/6/2024	2/1/202
			Station # 2	DI LSZ		PM (Mechanical) must verify work type			
5070	HC132	HC132-LS2	Harris County MUD # 132 - Lift	7603 Kings River	PM1YTRSW	Annual Transfer Switch	12-M	3/6/2024	2/1/202
3070	110132	110132-132	Station # 2	Dr LS2	FIMITITION	PM (Electrical) must	12-101	3/0/2024	2/1/202
			Station # 2	DI LOZ		verify work type			
5071	HC132	HC132-LS3	Harris County MUD # 132 - Lift	21310 Atascocita	PM1YTRSW	Annual Transfer Switch	12-M	3/6/2024	2/1/202
			Station # 3	Point Dr		PM (Electrical) must		0,0,00	
			Station ii o			verify work type			
5072	HC132	HC132-WP1	Harris County MUD # 132 -	8502 Rebawood	PM1YTRSW	Annual Transfer Switch	12-M	3/6/2024	2/1/202
			Water Plant # 1	Dr		PM (Electrical) must			
						verify work type			
5073	HC132	HC132-WP2	Harris County MUD # 132 -	19441 W Lake	PM1YTRSW	Annual Transfer Switch	12-M	3/6/2024	2/1/202
			Water Plant # 2	Houston Pkwy		PM (Electrical) must			
						verify work type			
<u>3645</u>	HC132	HC132-LS1	Harris County MUD # 132 - Lift	8411 Fm 1960 Rd	PM1YGNLDE	Annual Generator	12-M	6/4/2024	3/1/202
			Station # 1	E	L	Electrical Load Test for a			
2713	HC132	HC132-LS1	Harris County MUD # 132 - Lift	8411 Fm 1960 Rd	PM1YSUBPM	Annual Submersible	12-M	2/29/2024	3/1/202
			Station # 1	E		Pump PM (Mechanical)			
2025	HC132	HC132-LS1	Harris County MUD # 132 - Lift	0414 Fm 4000 Dd	DM4VMCLII	must verify work type Annual Mechanical	40 M	2/42/2024	3/1/202
3033	IIC 132	ITC 132-LS1			PIVITTIVICAL		12-M	3/13/2024	3/1/202
			Station # 1	E		Lubrication PM (Mechanical)			
3636	HC132	HC132-LS2	Harris County MUD # 132 - Lift	7603 Kings River	PM1YMCHL	Annual Mechanical	12-M	3/20/2024	3/1/202
0000	1	110102-202	Station # 2	Dr LS2	. WITTINGTIE	Lubrication PM		0,20,2024	O, 1/202
	1					(Mechanical)	1		
3646	HC132	HC132-LS2	Harris County MUD # 132 - Lift	7603 Kings River	PM1YGNLDE	Annual Generator	12-M	3/12/2024	3/1/202
	T	1	Station # 2	Dr LS2	L	Electrical Load Test for a	1 1		<u>-</u>
<u>311</u> 5	HC132	HC132-LS2	Harris County MUD # 132 - Lift	7603 Kings River	PM1YSUBPM	Annual Submersible	12-M	3/4/2024	3/1/202
	Ī		Station # 2	Dr LS2		Pump PM (Mechanical)	1		
	<u> </u>					must verify work type	<u> </u>		
3647	HC132	HC132-LS3	Harris County MUD # 132 - Lift	21310 Atascocita	PM1YGNLDE	Annual Generator	12-M	3/12/2024	3/1/202
			Station # 3	Point Dr	L	Electrical Load Test for a			
	HC132	HC132-LS3	Harris County MUD # 132 - Lift	21310 Atascocita	PM1YMCHL	Annual Mechanical	12-M	3/26/2024	3/1/202
3637			1	ID : . D	1	It is because the DM	1		
3637			Station # 3	Point Dr		Lubrication PM (Mechanical)			

HC132 - InfraSMART (Scheduled Maintenance Asset Reliability Tracker)

05 Aug 2024 03:25:05PM CST

Go Green! Think before you print.

Sched#	District	Asset ID	Asset Description	Asset Address	Activity Code	Activity Description	Interval		Next Sched
<u>3118</u>	HC132	HC132-LS3	Harris County MUD # 132 - Lift		PM1YSUBPM	Annual Submersible	12-M	3/7/2024	3/1/2025
			Station # 3	Point Dr		Pump PM (Mechanical)			
						must verify work type			
<u>3638</u>	HC132	HC132-WP1	Harris County MUD # 132 -	8502 Rebawood	PM1YMCHL	Annual Mechanical	12-M	3/25/2024	3/1/2025
			Water Plant # 1	Dr		Lubrication PM			
						(Mechanical)			
<u>3649</u>	HC132	HC132-WP1	Harris County MUD # 132 -	8502 Rebawood	PM1YGNLDE	Annual Generator	12-M	3/20/2024	3/1/2025
			Water Plant # 1	Dr	L	Electrical Load Test for a			
<u>3651</u>	HC132	HC132-WP2	Harris County MUD # 132 -	19441 W Lake	PM1YGNLDE	Annual Generator	12-M	3/19/2024	3/1/2025
			Water Plant # 2	Houston Pkwy	L	Electrical Load Test for a			
<u>3639</u>	HC132	HC132-WP2	Harris County MUD # 132 -	19441 W Lake	PM1YMCHL	Annual Mechanical	12-M	3/13/2024	3/1/2025
			Water Plant # 2	Houston Pkwy		Lubrication PM			
						(Mechanical)			
<u>3101</u>	HC132	HC132-LS1	Harris County MUD # 132 - Lift	8411 Fm 1960 Rd	PM1YESCN	Annual Electrical System	12-M	5/10/2024	4/1/2025
			Station # 1	E		& MCC PM (Electrical)			
3102	HC132	HC132-LS2	Harris County MUD # 132 - Lift	7603 Kings River	PM1YESCN	Annual Electrical System	12-M	4/19/2024	4/1/2025
			Station # 2	Dr LS2		& MCC PM (Electrical)			
3103	HC132	HC132-LS3	Harris County MUD # 132 - Lift	21310 Atascocita	PM1YESCN	Annual Electrical System	12-M	4/19/2024	4/1/2025
			Station # 3	Point Dr		& MCC PM (Electrical)			
3104	HC132	HC132-WP1	Harris County MUD # 132 -	8502 Rebawood	PM1YESCN	Annual Electrical System	12-M	4/15/2024	4/1/2025
			Water Plant # 1	Dr		& MCC PM (Electrical)			
3291	HC132	HC132-WP1	Harris County MUD # 132 -	8502 Rebawood	PM1YBLESY	Annual Bleach System	12-M	4/16/2024	4/1/2025
			Water Plant # 1	Dr	S	PM (Chlorination) must			
						verify work type			
3105	HC132	HC132-WP2	Harris County MUD # 132 -	19441 W Lake	PM1YESCN	Annual Electrical System	12-M	5/8/2024	4/1/2025
			Water Plant # 2	Houston Pkwy		& MCC PM (Electrical)			
3293	HC132	HC132-WP2	Harris County MUD # 132 -	19441 W Lake	PM1YPO4SY	Annual PO4 System PM	12-M	4/23/2024	4/1/2025
			Water Plant # 2	Houston Pkwy	S	(Chlorination) must verify			
				,		work type			
3292	HC132	HC132-WP2	Harris County MUD # 132 -	19441 W Lake	PM1YBLESY	Annual Bleach System	12-M	4/17/2024	4/1/2025
	1		Water Plant # 2	Houston Pkwy	S	PM (Chlorination) must			
	1			1		verify work type			

Harris County Municipal Ut	Harris County Municipal Utility District No. 132 NUMBER OF PERCENTAGE									
DISPOSITION	NUMBER OF CALLS	PERCENTAGE								
Account Updates	61	32.62%								
Adjustment Requests	1	0.53%								
Billing Inquiries/Disputes	39	20.86%								
Board Related Questions	0	0.00%								
Call Back no Answer	0	0.00%								
Cancel Service	9	4.81%								
Delinquency	17	9.09%								
HOA/HOA Inquiry	0	0.00%								
Other Dept	2	1.07%								
Payment	20	10.70%								
Payment Plan	0	0.00%								
Portal Assistance	0	0.00%								
Service Problem	1	0.53%								
Smart Meter Inquiries	0	0.00%								
Start Service	23	12.30%								
Supervisor Escalation	0	0.00%								
ТАР	0	0.00%								
Taxes/Tax Inquiry	0	0.00%								
Trash Inquiry	0	0.00%								

Sample	PWSID	PWS Name	Sample Site	County	Collection	Collection	Collector	Analysis	System	Sample	Source	Chlorine	Total	E. coli
ID	PWSID	PWS Name	Sample Site	County	Date	Time	Collector	Time	Type	Туре	Source	mg/L	Coliform	L. 0311
7240801	1010616	HC MUD 132	7722 Twelth Fairway	Harris	07/05/24	12:15	RD	17:45	Public	Distribution	Well	1.52	not found	not found
7240802	1010616	HC MUD 132	20327 Sunny Shore	Harris	07/05/24	12:22	RD	17:45	Public	Distribution	Well	1.42	not found	not found
7240803	1010616	HC MUD 132	20335 Atascocita Shores	Harris	07/05/24	12:29	RD	17:45	Public	Distribution	Well	1.97	not found	not found
7240804	1010616	HC MUD 132	8338 Bunker Bend	Harris	07/05/24	12:36	RD	17:45	Public	Distribution	Well	1.69	not found	not found
7240805	1010616	HC MUD 132	8702 Summit Pines	Harris	07/05/24	12:45	RD	17:45	Public	Distribution	Well	1.79	not found	not found
7242033	1010616	HC MUD 132	7722 Twelth Fairway	Harris	07/15/24	10:05	RD	17:15	Public	Distribution	Well	1.76	not found	not found
7242034	1010616	HC MUD 132	Woods on Fairway 16	Harris	07/15/24	10:12	RD	17:15	Public	Distribution	Well	1.57	not found	not found
7242035	1010616	HC MUD 132	8602 Pine Shores	Harris	07/15/24	10:19	RD	17:15	Public	Distribution	Well	1.81	not found	not found
7242036	1010616	HC MUD 132	8702 Summit Pines	Harris	07/15/24	10:26	RD	17:15	Public	Distribution	Well	1.57	not found	not found
7242046	1010616	HC MUD 132	7068 FM 1960 24 Fitness	Harris	07/15/24	12:06	RD	17:15	Public	Distribution	Well	1.61	not found	not found

DISTRICT REPRESENTATIVE MONTHLY REPORT Date: August 15, 2024 Report Prepared by: Gianina Jasso

SUMMARY

- -Phase 3B- ACTION ITEM- Texkota is claiming a total of 26 Excluded days. After reading the contract and Texkota's letter, I believe the Substantial Complete date was on June 7th. Needing Board approval to determine how many days (if any) they would be penalized for. See Letter attached.
- -Phase 4 Update: Texkota has installed approximately 4200 feet of pipe, 6 fire hydrants and 13 gate valves as of 8/12. They have run into a few (6) de-watering areas which have slowed their progress a little. There has also been 4 instances where an unmarked gas line was hit by an excavator or a bore machine. The locators acknowledged each time that the line was not marked even though they have been called numerous times to re-mark. They claim faulty equipment and inaccurate drawings.
- Fire Hydrant Update: Inframark has fixed the hydrant and are currently awaiting for a clean up crew to come and restore the ground surrounding the hydrant. The work order has been placed and should happen soon.
- **-District Drainage Issues- Update:** Lone Star Erosion Control (LSEC) finished televising and cleaning out the Golf Villas storm drain lines on 7/24. It took a little longer than expected because they discovered a lot of sand, tree branches and debris at the laterals along Pinehurst Trail. See Map and invoice for details.
- **-HydroAx Update:** HydroAx (tree removal contractor) began working on Monday, August 5th and were complete by Friday, August 9th. This was strictly storm damage repair. They have removed the trees and debris that was agreed upon, however, in order to not damage the golf course cart paths, the root balls remain. HydroAx and another contractor are investigating ways to remove or demolish the root balls without having to use large equipment. There is no date on when the root balls will be removed.
- **-Phase 3A G&A Insurance Indemnity Claim Update:** We have submitted everything to Dave and Steve Sokul and are currently awaiting to hear back from them.
- -Resident Issues- ACTION ITEM- Bob Garlington at 20007 Fawn Hollow- would like a water bill adjustment and plumber bill reimbursed. See Homeowner and Resident Issues Report for details.

REPORTS

- Phase 4 Section Spreadsheets
- Homeowner and Resident Issues

EXHIBITS

- A- Phase 4 Meter Count
- B- Phase 4 Completion Status
- C- Storm Drain Blockages

ACTION ITEMS

- Phase 3B excluded days
- Bob Garlington- 20007 Fawn Hollow



16535 Hollister St. | Ste. A Houston, TX 77066 Office: 281.962.0198 Fax: 281.698.3941

July 23, 2024

Mr. Gary Goessler, PE BGE, Inc. 10777 Westheimer, Suite 400 Houston, TX 77042

Re. Response to Notice of Economic Disincentive Harris County Municipal Utility District No. 132 Water Line Replacement Phase 3B

Mr. Goessler,

In response to the notification received on June 4, 2024 regarding the imposition of liquidated damages and economic disincentives for the Harris County Municipal Utility District No.132 Water Line Replacement Phase 3B project. Texkota Enterprises, LLC would like emphasize our understanding of the critical importance of adhering to project times and recognize the potential adverse impacts that delays can have. However, we believe it is crucial to present the context and circumstances that have caused the delays in our project.

Size of waterline increased along Sweetgum Forest, Sheet Nos. 48 to 49 Stations 3+05 to 9+28, from 6" to 8" Waterline totaling 623 linear feet. This increase to a larger diameter waterline reduced overall production, as larger pipe installation requires a longer duration to install. This increase in size resulted in an additional three(3) days due to the change in scope. Under the Contract Agreement, Article 5.20 - Material Change to Work, Paragraph 5.20.1, Subparagraph (1) "a description of the Work that involves work of a materially different nature, character, scope or quality (other than refinement) than that set forth in and/or reasonably inferable from the Design Documents"

Existing waterline interfering with proposed connection. Per RFI No.1, Installation of 12"x8" TS&V on Pine Green Trail Drive and Pinehurst Trail is hindered due to an existing abandoned 12" Waterline. The existing 12" Waterline is unable to be cut out of the way due to an unknown water feed. Inframark was onsite and confirmed that the valve to isolate the existing 12" Waterline is inoperable and the 12" Waterline is abandoned. To remedy the problem, a 12" Cut and Plug was added and completed at Pinehurst Trail and Seventeenth Green Sheet No. 42 at Station No. 13+20. The excavation, critical locates and additional pay items to accommodate the connection, caused a delay of three(3) days. Per Contract Agreement, Article 5.20 - Material Change to Work, Paragraph 5.20.1, Sub-paragraph (4) "additional work that is required because of a differing subsurface or physical condition".

Unknown Site Conditions, as the project was nearing completion, we encountered, at four(4) different locations, subsurface water along with clayey and sandy soils causing boiling sand. The conditions required additional time for assessment, dewatering, and mitigation to ensure the safety and integrity of the construction process. Change orders were issued per incident. Change Order Number 1 resulted in the discovery of ground water at the intersection of Sweetgum Forest Drive and Pinehurst Trail, removal and replacement of concrete, extra excavation, and installation of well points resulted in a loss of four(4) days. Change Order Number 2, at the intersection of Golf Villas Drive & Pinehurst, dewatering was necessary due to presence of groundwater in construction areas, extra excavation and severity of the groundwater in that area resulted in a loss of three(3) days. Change Order Number 3 at Golf Villas Drive & Eighteenth Fairway, dewatering was necessary due to presence of groundwater in construction areas, extra excavation, removal and replacement of concrete and unstable soils beneath pavement resulted in a loss of four(4) days. Change Order Number 4, at the intersection of Golf Villas & Atasca Drive, due to groundwater in construction areas caused removal of concrete and lack of stability in soils resulted in a loss of four(4) days. All of the change order instances pertain to Contract Agreement, Article 5.20 - Material Change to Work, Paragraph 5.20.1, Sub-paragraph (4) "additional work that is required because of a differing subsurface or physical condition". All change orders required additional scope of work and restoration resulting in a total of fifteen(15) days of unforeseen additional time.

Adverse Weather Conditions: During the construction period, we encountered exceptionally adverse weather conditions, including prolonged and heavy rainfall, which significantly impeded our progress. Localized flooding within the neighborhood and surrounding areas. These weather conditions rendered the site unsafe and unsuitable for continued work, requiring unavoidable delays to ensure the safety of our workers, residents and the construction process. Historically, as established by the National Weather Service, on a 15-year precipitation average the area received 6.10 inches for the month of May, with an average of 5.71 days with rainfalls greater than 0.15 inches. May 2024 was severally higher with a total of 11.05 inches of rain and 10 days with rainfalls greater than 0.15 inches. Per Contract Agreement Article 7.8 – Delays and Extensions of Time, Paragraph 7.8.1.2 "Delays caused by adverse weather conditions shall not be considered Excused Delays unless the adverse weather condition at issue is more severe than one would reasonably expect to encounter at the Site based on historical conditions over the past fifteen years as established by the National Weather Service." Therefore, we are requesting four additional days due to adverse weather, May 2nd, May 3rd, May 13th, and May 14th.

After Substantial Final Completion of the project, we received a call from a representative of HCMUD No. 132 on June 7, 2024 at 9:15 PM stating three homes on Pinehurst Trail, not within the scope of work of Phase 3B, were not receiving water. At the direction of a representative of HCMUD No. 132, Texkota arrived onsite at 7:00 AM on Saturday, June 8th, to investigate and assist the District's Operator. The investigation resulted discovery of the three homes residing in HCMUD No. 155 the homes were serviced from the HCMUD No. 132 waterlines. The waterline that serviced the three homes was cut plugged and abandoned per scope of work for Phase 3B. Texkota connected the installed line to the abandoned line with a 2" Service line creating a water feed to the homes. The connection was completed at 5:00 PM on June 8, 2024. The mentioned work resulted in a loss of One(1) day of work. Under the Contract Agreement, Article 5.20 - Material Change to Work, Paragraph 5.20.1, Sub-paragraph (1) "a description of the Work that involves work of a materially different nature, character, scope or quality (other than refinement) than that set forth in and/or reasonably inferable from the Design Documents"

Texkota Enterprises was Substantially complete as of June 7, 2024. Per Contract Agreement Article 7.6 Substantial and Final Completion, Paragraph 7.6.1 As used herein, "Substantial Completion" and/or "Substantially Complete" shall mean that: (1) the Work for the Project has been fully completed in accordance with the Contract Documents except and only for minor items that will not unreasonably affect the Owner's ability to use the Project for its intended purpose without unreasonable disruption or interference caused by the need to complete any of the Work then remaining to be completed; (2) the Work has been entirely installed, backfilled, passed any relevant hydrotest(s), the temporary hydrotest accommodations have been removed (including without limitation skillets, test flanges, etc.); (3) if so required by the Owner, the Engineer has certified that the Project is complete as required by subclause (1) above; and (4) all operational systems and elements that are part of the Project, including mechanical, are functioning as required by the Contract Documents. During the walk through, that was scheduled by the District on July 3, 2024 there were no punch list items from Engineer Representatives or Owner Representatives. Districts Operator requested Texkota raise valve stacks and paint the covers, which was completed the same day.

In conclusion, Texkota Enterprises, LLC is requesting a 26-day extension based on the factors outlined above. We appreciate your understanding and await your approval.

Trey Zbranek

Project Manager

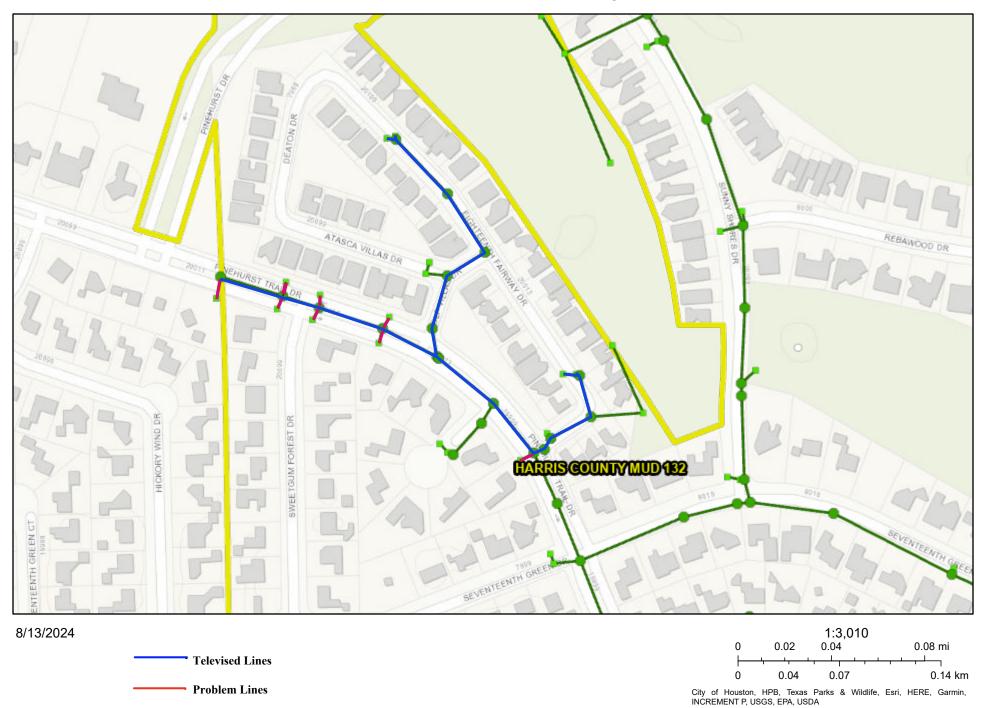
Texkota Enterprises, LLC

TEXKOTA ENTERPRISES, LLC

REQUEST FOR EXTENSION OF TIME

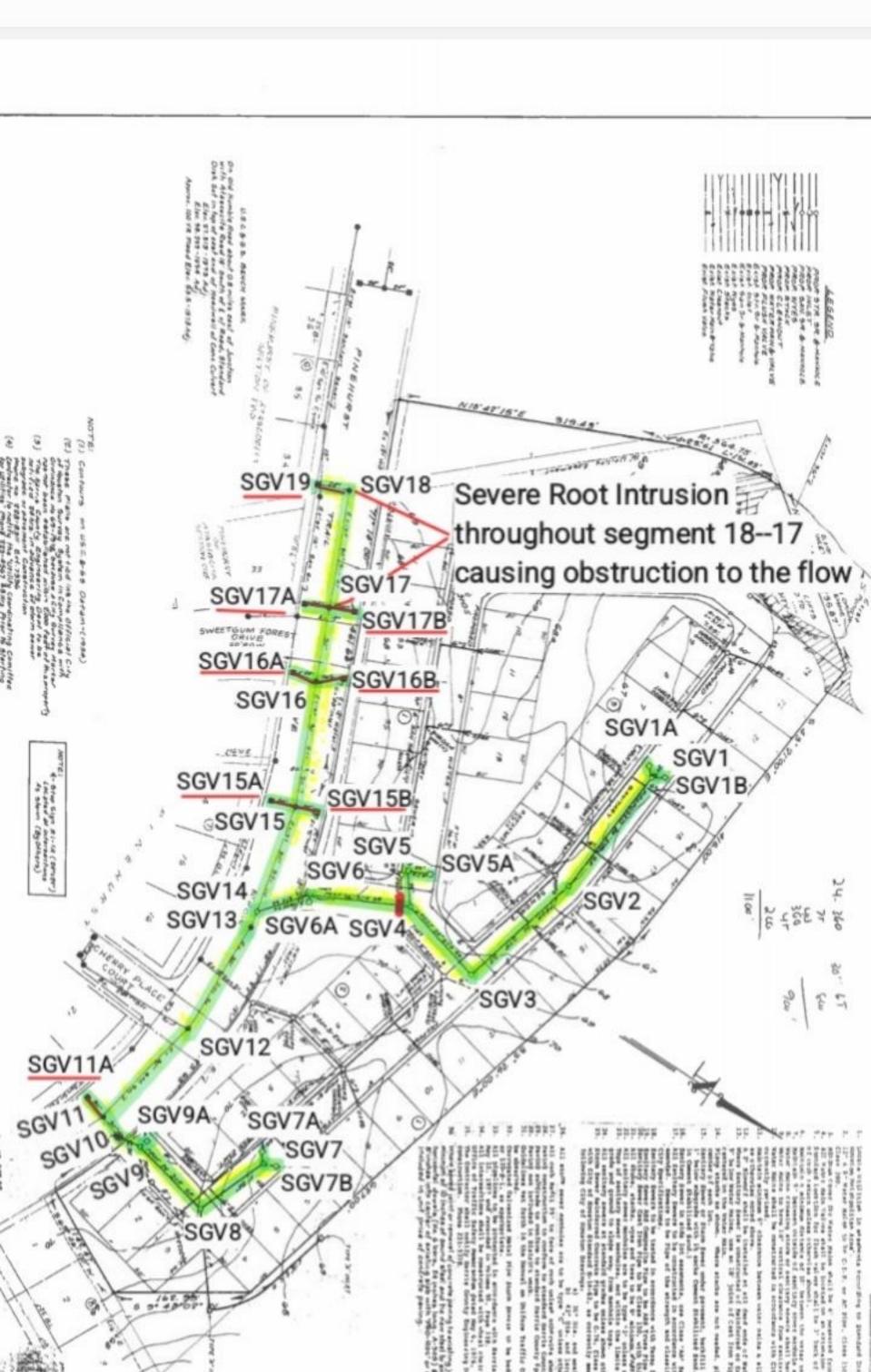
Gentlemen: We request extension of completion time on our Contract in the amount of _15alendar Days specified as follows: (Please circle day of the month) Month:	
Gentlemen: We request extension of completion time on our Contract in the amount of _1_Galendar Days specified as follows: (Please circle day of the month) Month:	
Month: May 2024 26 27 28 29 30 1 2 3 4 5 6 7 8 9 10 11 12 13 14 15 16 17 18 19 20 21 22 23 24 25 Reasons for Request: Rain Days: April 29, May 2,3,4,13,17 Delays Due to Dewatering: Change Order 1- 3 days. Change Order 2 - 3 Days. Change Order 3-Days TEXKOTA ENTERPRISES, LLC (Contractor) By: May 2024 26 27 28 29 30 1 2 3 4 5 6 7 8 9 10 11 12 13 14 15 16 17 18 19 20 21 22 23 24 25	
We request extension of completion time on our Contract in the amount of Salendar Days specified as follows: (Please circle day of the month) Month: May 2024 26 27 28 29 30 1 2 3 4 5 6 7 8 9 10 11 12 13 14 15 16 17 18 19 20 21 22 23 24 25 Reasons for Request: Rain Days: April 29, May 2,3,4,13,17 Delays Due to Dewatering: Change Order 1- 3 days. Change Order 2 - 3 Days. Change Order 3-Days TEXKOTA ENTERPRISES, LLC (Contractor) By: May 2,3,4,13,17	
specified as follows: (Please circle day of the month) Month:	
Month: May 2024 26 27 28 29 30 1 2 3 4 5 6 7 8 9 10 11 12 13 14 15 16 17 18 19 20 21 22 23 24 25 Reasons for Request: Rain Days: April 29, May 2,3,4,13,17 Delays Due to Dewatering: Change Order 1- 3 days. Change Order 2 - 3 Days. Change Order 3-Days TEXKOTA ENTERPRISES, LLC (Contractor) By: May 2024 26 27 28 29 30 1 2 3 4 5 6 7 8 9 10 11 12 13 14 15 16 17 18 19 20 21 22 23 24 25	
26 27 28 29 30 1 2 3 4 5 6 7 8 9 10 11 12 13 14 15 16 17 18 19 20 21 22 23 24 25 Reasons for Request: Rain Days: April 29, May 2,3,4,13,17 Delays Due to Dewatering: Change Order 1- 3 days. Change Order 2 - 3 Days. Change Order 3-Days TEXKOTA ENTERPRISES, LLC (Contractor) By: May 2,3,4,13,17	
Reasons for Request: Rain Days: April 29, May 2,3,4,13,17 Delays Due to Dewatering: Change Order 1- 3 days. Change Order 2 - 3 Days. Change Order 3- Days TEXKOTA ENTERPRISES, LLC (Contractor) By: Lal May	
Delays Due to Dewatering: Change Order 1- 3 days. Change Order 2 - 3 Days. Change Order 3-Days TEXKOTA ENTERPRISES, LLC (Contractor) By:	
TEXKOTA ENTERPRISES, LLC (Contractor) By:	
By: Contractor)	3
By: Tall Zan	
Tréy Zbranek 🥢	
Recommend approval for extension of calendar days.	
Recommend disapproval. (See following comments)	
ENGINEER: By: Date:	

HCMUD 132 Storm Drain Blockages Map_3





:





INVOICE

BILL TO INFRAMARK

INVOICE # 12171

DATE 07/25/2024

DUE DATE 08/24/2024

TERMS Net 30

w10 \$ 3742798

JOB NAME HC MUD 132 STORM

PURCHASE ORDER

2042955

DATE	ACTIVITY	QTY	RATE	AMOUNT
07/16/2024	TV UNIT TELEVISE STORM SEWER SWEETGUM FOREST	6.25	195.00	1,218.75
07/16/2024	VAC TRUCK & TECH LINE CLEANING SERVICE	6.25	205.00	1,281.25
07/16/2024	SUPPORT LABOR SUPPORT LABOR	12.50	72.00	900.00
07/16/2024	DISPOSAL FEE (GALLONS) MANIFEST: 02744	1,600	0.50	800.00
07/17/2024	TV UNIT TELEVISE STORM SEWER	12	195.00	2,340.00
07/17/2024	VAC TRUCK & TECH LINE CLEANING SERVICE	12	205.00	2,460.00
07/17/2024	SUPPORT LABOR SUPPORT LABOR	24	72.00	1,728.00
07/18/2024	TV UNIT TELEVISE STORM SEWER	9	195.00	1,755.00
07/18/2024		12	205.00	2,460.00
07/18/2024	SUPPORT LABOR SUPPORT LABOR	21	72.00	1,512.00
07/18/2024	DISPOSAL FEE (GALLONS) MANIFEST: 2794	2,400	0.50	1,200.00
07/19/2024	VAC TRUCK & TECH LINE CLEANING SERVICE	9.50	205.00	1,947.50
07/19/2024	VAC TRUCK SUPPORT LABOR SUPPORT CREW HOURS	9.50	72.00	684.00
07/19/2024	DISPOSAL FEE (GALLONS) MANIFEST: 2795	2,400	0.50	1,200.00
07/17/2024 07/17/2024 07/18/2024 07/18/2024 07/18/2024 07/18/2024 07/19/2024	TV UNIT TELEVISE STORM SEWER VAC TRUCK & TECH LINE CLEANING SERVICE SUPPORT LABOR SUPPORT LABOR TV UNIT TELEVISE STORM SEWER VAC TRUCK & TECH LINE CLEANING SERVICE SUPPORT LABOR SUPPORT LABOR DISPOSAL FEE (GALLONS) MANIFEST: 2794 VAC TRUCK & TECH LINE CLEANING SERVICE VAC TRUCK & TECH SUPPORT LABOR SUPPORT LABOR SUPPORT CREW HOURS DISPOSAL FEE (GALLONS)	12 24 9 12 21 2,400 9.50 9.50	205.00 72.00 195.00 205.00 72.00 0.50 205.00 72.00	2,460.0 1,728.0 1,755.0 2,460.0 1,512.0 1,200.0 1,947.5 684.0

07/22/2024	TV UNIT TELEVISE STORM SEWER	12	195.00	2,340.00
07/22/2024	VAC TRUCK & TECH LINE CLEANING SERVICE	15	205.00	3,075.00
07/22/2024	SUPPORT LABOR SUPPORT LABOR	27	72.00	1,944.00
07/22/2024	DISPOSAL FEE (GALLONS) MANIFEST: 2796	2,400	0.50	1,200.00
07/24/2024	TV UNIT TELEVISE STORM SEWER	6.50	195.00	1,267.50
07/24/2024	VAC TRUCK & TECH LINE CLEANING SERVICE	12	205.00	2,460.00
07/24/2024	SUPPORT LABOR SUPPORT LABOR	18.50	72.00	1,332.00
07/24/2024	DISPOSAL FEE (GALLONS) MANIFEST: 2797	2,400	0.50	1,200.00
	PLEASE REMIT TO OUR NEW ADDRESS LSEC, LLC PO BOX 555 TOMBALL TX, 77377-0555	9		1,452.20

If you have any questions concerning this invoice contact Shelley King (281) 652-7839

BALANCE DUE

\$37,757.20

Make checks payable to LSEC, LLC

Thank You For Your Business!

SBE, MBE, HABE Certification #218108919

-ce4



Invoice

Date	Invoice #
8/12/2024	12573

Harris County MUD 132 Karrie Kay, Bookkeeper Myrtle Cruz, Inc. 3401 Louisiana Street, Suite 400 Houston, Tx 77002-9552

Ship To	
Pinehurst of Atascocita	
Humble, Tx 77346	

S.O. No.	S.O. No. P.O. No.		Project	
			Pinehurst of Atascoc	

			1	
Description	Ordered	Invoiced	Rate	Amount
Tree removal & haul off - 25 Large		25	1,200.00	30,000.00
Skidsteer labor - 3 days		3	1,500.00	4,500.00

All work is complete!	Total	
	Payments/Credits	\$0.00
	Balance Due	\$34,500.00

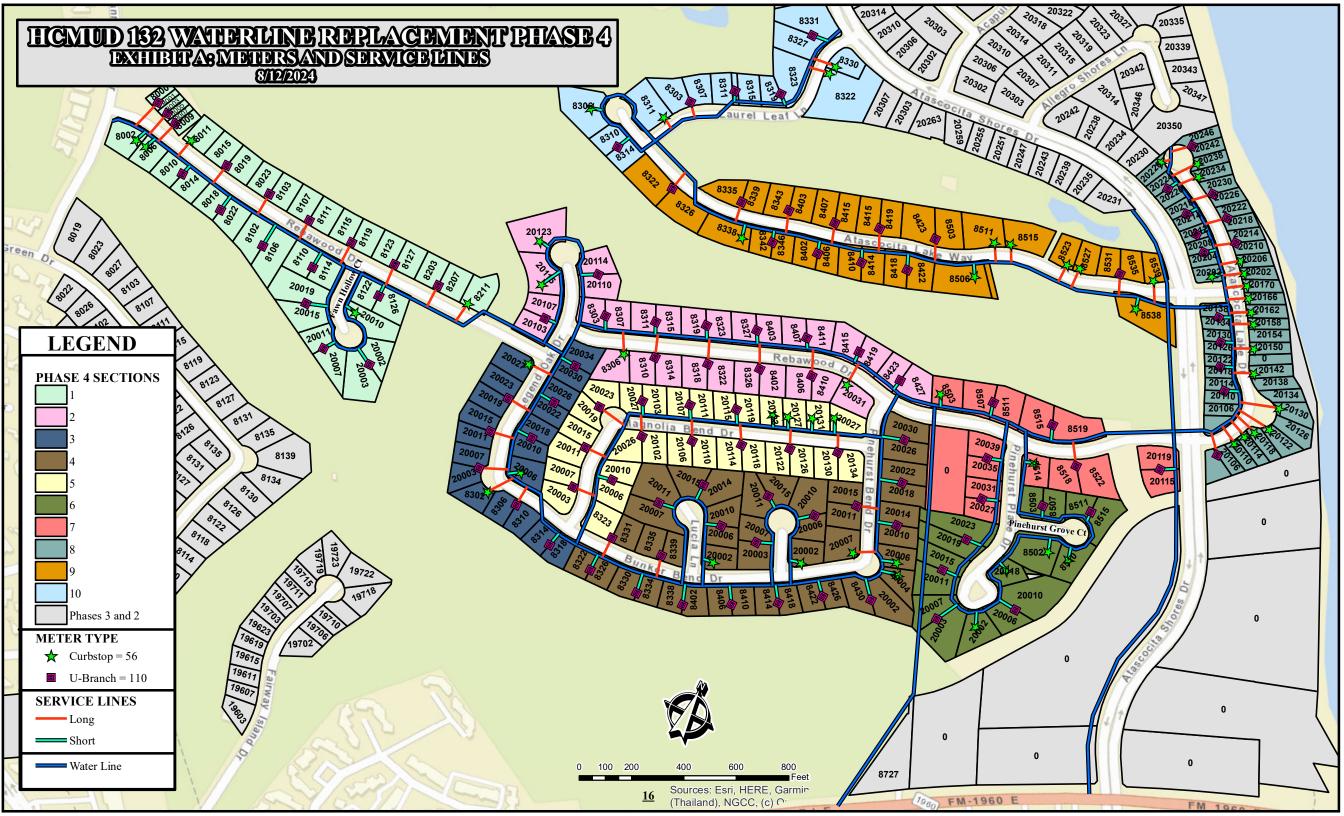
Phone # Fax #		E-mail
936-588-0010	936-588-0057	hbhydroax@aol.com

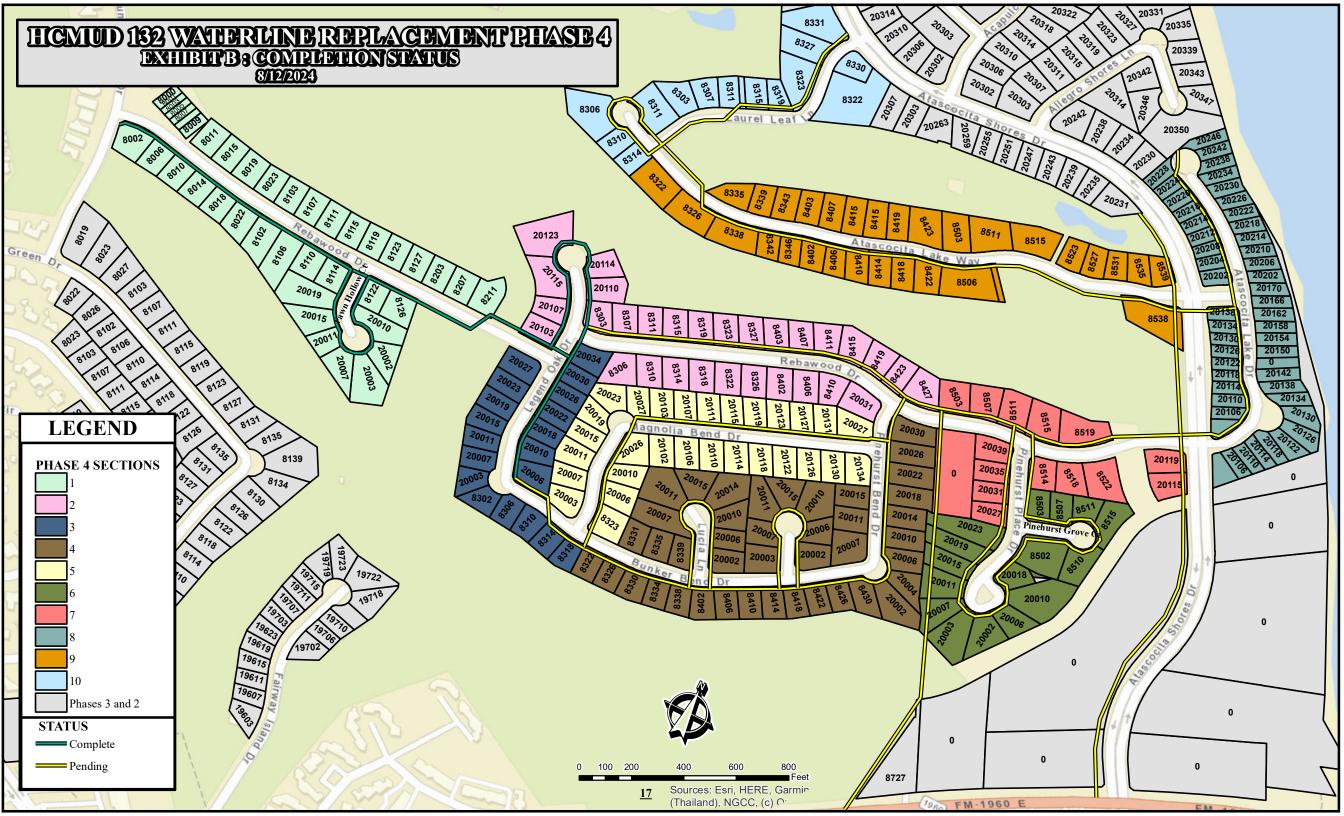
	OWNER	ADDRESS	U – BRANCH / CURBSTOP	POLY TUBING	SERVICE COMPLETE	COMPACTION SITES	STREET NA	ME
1	BURRELL ROBERT A	8000 REBAWOOD DR	U – BRANCH	Long Tap			REBAWOOD) DR
2	DURKAN OLIVER R	8001 REBAWOOD DR	Taps into 8000				NEDAWOOD DIX	
	GUZEK LLOYD S & PAMELA B	8002 REBAWOOD DR	CURBSTOP	Short Tap				
	WILKS HOWARD	8003 REBAWOOD DR	U – BRANCH	Long Tap				
	PECK PATRICIA L ESTATE OF	8005 REBAWOOD DR	taps into 8003				LENGTH OF PIPE IN GROUND	
	HUNNICUTT JAMES R & CANDY	8006 REBAWOOD DR	CURBSTOP	Short Tap				
'	ODEN BRENDA	8007 REBAWOOD DR	U – BRANCH	Long Tap				1644
	CHOATE GRAYCE F	8009 REBAWOOD DR	taps into 8007					1044
	ADAMS JEAN S	8010 REBAWOOD DR	U – BRANCH	Short Tap				
0	GREEN DONALD E & BARBARA J	8011 REBAWOOD DR	CURBSTOP	Long Tap				
1	BOSWELL WILLIAM B	8014 REBAWOOD DR	Taps into 8010					
2	AURORAS LLP	8015 REBAWOOD DR	U – BRANCH	Long Tap				
3	HUTCHINS CHARLES R & BETTY L	8018 REBAWOOD DR	U – BRANCH	Short Tap				
4	SHAW DAVID D & SARA J	8019 REBAWOOD DR	Taps into 8015				_	
5	ATKINS MERINA	8022 REBAWOOD DR	Taps into 8018					
6	LINDSAY WILLIAM J & ALEXANDRA E	8023 REBAWOOD DR	U – BRANCH	Long Tap				
7	DUNCAN WILLIAM KENT & JILL	8102 REBAWOOD DR	U – BRANCH	Short Tap			HYDRO TEST	NO
8	FARRAR ROBERT L & DIANNA D	8103 REBAWOOD DR	Taps into 8023				HIDKO IESI	NO
9	CRANDALL EDWARD SR	8106 REBAWOOD DR	Taps into 8102					
0	GREEN JOHNATHAN E & STACEY H	8107 REBAWOOD DR	U – BRANCH	Long Tap				
1	BUSTAMANTE VINCENT	8110 REBAWOOD DR	U – BRANCH	Short Tap				
2	CASTO ROBERT L JR & KELLY M	8111 REBAWOOD DR	Taps into 8107					
3	MCGOWEN SKYE	8114 REBAWOOD DR	Taps into 8110					
4	PROPST LUCY ABENDROTH	8115 REBAWOOD DR	U – BRANCH	Long Tap				
5	MOREY MARTIN D & RHONDA K	8119 REBAWOOD DR	Taps into 8115					
6	MCCOY SHIRLEE LOUISE	8122 REBAWOOD DR	U – BRANCH	Short Tap				
7	NECHMAN WILLIAM B	8123 REBAWOOD DR	U – BRANCH	Long Tap			DAG T TEST	NO
8	KHUSHALANI ASHOK & SUSAN	8126 REBAWOOD DR	taps into 8122				BAC T TEST	NO
9	HARRIS ROY AND C ALICE	8127 REBAWOOD DR	taps into 8123					
0	PARKER ANN W	8203 REBAWOOD DR	U – BRANCH	Long Tap				
1	KLATT LEOPOLD & URSEL P	8207 REBAWOOD DR	taps into 8203					
<u>,</u>	AMERI-SIANAKI MASHALAH & DIANNE	2211 PERAWOOD DR	CURBSTOP	Long Tap				

	HCMUD 132 WATERLINE REPLACEMENT PHASE 4 METERS & TAP LINE CHECKLIST – SECTION 1								
	OWNER	ADDRESS	U – BRANCH / CURBSTOP	POLY TUBING	SERVICE COMPLETE	COMPACTION SITES	STREET NAME		
							FAWN HOLLO	W CT.	
33	RANDAZZO F J	20002 FAWN HOLLOW CT	U – BRANCH	Short Tap					
34	POLOMSKY JAMES J SR & BETTY	20003 FAWN HOLLOW CT	taps into 20002				IN GROUND	762	
35	GARLINGTON ROBERT W & KATHY A	20007 FAWN HOLLOW CT	taps into 20011						
36	HOLDER JERREL E & LAURA	20010 FAWN HOLLOW CT	CURBSTOP	Short Tap			HYDRO TEST	NO	
37	LEVICKY GARY P & CHRISTINA J	20011 FAWN HOLLOW CT	U – BRANCH	Short Tap			HIDRO IESI	NO	
38	VETERANS AFFAIRS	20015 FAWN HOLLOW CT	taps into 20019				BAC T TEST	NO	
39	SMOTHERMON TERRY & SHIRLEY	20019 FAWN HOLLOW CT	U – BRANCH	Short Tap			DAC I IESI	NO	
	TOTAL TOTAL TOTAL TOTAL							TOTAL	
SECTION 1 TOTALS		U – BR/	ANCH	Curbstop		Long Tap	Short Tap		
		17	,		5	11	11		

HCMUD 132 WA	TERLINE REPLAC	EMENT PH	IASE 4 ME	TERS & T	AP LINE CI	HECKLIST -	- SECTION	2
OWNER	ADDRESS	U – BRANCH / CURBSTOP	POLY TUBING	SERVICE COMPLETE	COMPACTION SITES	ST	REET NAME	
1 JERDEN ODY K & MILDRED A	20103 LEGEND OAK DR	U – BRANCH	Short Tap				LENGTH OF	605
2 HARVEY JASON P & CHRISTI M	20107 LEGEND OAK DR	taps into 20103					PIPE	003
3 BREAUX BRANDON P	20110 LEGEND OAK DR	U – BRANCH	Short Tap			LEGEND OAK	HYDRO TEST	NO
4 STEVENS LARRY	20114 LEGEND OAK DR	taps into 20110				-	TITORO TEST	INO
5 LATTEN ROBERT L & MARY J	20115 LEGEND OAK DR	CURBSTOP	Short Tap				BAC T	NO
6 FLOYD GARY R	20123 LEGEND OAK DR	CURBSTOP	Short Tap				DAC I	NO
	8303 REBAWOOD DR	U – BRANCH	Short Tap					
8 RIDDLE HAROLD C III & JULIE E		CURBSTOP	Long Tap					
9 MILLER FAMILY LIVING TRUST		taps into 8303					LENGTH OF	
10 BARRETT JOHN	8310 REBAWOOD DR	U – BRANCH	Long Tap					0
	8311 REBAWOOD DR	U – BRANCH	Short Tap				PIPE	Ū
	8314 REBAWOOD DR	taps into 8310						
	8315 REBAWOOD DR	taps into 8311						
14 STEWART JOSEPH B	8318 REBAWOOD DR	U – BRANCH	Long Tap					
15 FREY FRED J & DONETTA	8319 REBAWOOD DR	U – BRANCH	Short Tap					
16 MCCOMMAS MICHAEL D	8322 REBAWOOD DR	taps into 8318						
17 RODGERS STEPHANIE D	8323 REBAWOOD DR	taps into 8319]		
18 SOTO JOAQUIN	8326 REBAWOOD DR	U – BRANCH	Long Tap			REBAWOOD &	HYDRO TEST	NO
19 KARASIEWICZ CAROLYN M & A	8327 REBAWOOD DR	U – BRANCH	Short Tap			PINEHURST BEND DR	HIDRO IESI	NO
20 DAILEY ELLEN R	8402 REBAWOOD DR	taps into 8326]		
21 ESPOSITO ANTHONY C & SALLY	8403 REBAWOOD DR	taps into 8327						
22 ZAVALA JOSE H	8406 REBAWOOD DR	U – BRANCH	Long Tap					
23 EVANS ROY L	8407 REBAWOOD DR	U – BRANCH	Short Tap					
24 GUTIERREZ JANT C	8410 REBAWOOD DR	taps into 8406						
25 DERAMO JOSEPH A & ROBERTA	8411 REBAWOOD DR	taps into 8407						
26 WEST RAY III & BETTY	8415 REBAWOOD DR	U – BRANCH	Short Tap				DAGE	NO
27 MCDOUGALL SHARON A	8419 REBAWOOD DR	taps into 8415					BAC T	NO
28 LACOUR CLAUDE C	8423 REBAWOOD DR	U – BRANCH	Short Tap					
29 DUBROVA PETR	8427 REBAWOOD DR	taps into 8423	·					
30 PINCKERT MICHAEL &PATRICIA		CURBSTOP	Long Tap					
		TOT		ТО	TAL	TOTAL	TOTA	L
Section 2 TOTALS		U – BR	ANCH	Curl	ostop	Short Tap	Long Ta	ар
		13	3		4	11	6	

OWNER	ADDRESS	U – BRANCH / CURBSTOP	POLY TUBING	SERVICE COMPLETE	COMPACTION SITES	STI	REET NAME	
1 SIENER ROGER F	20003 LEGEND OAK DR	U – BRANCH	Long Tap					
2 DAVIDSON GEORGE W III	20006 LEGEND OAK DR	CURBSTOP	Short Tap				LENGTH OF	
3 GRUNZE LYN A	20007 LEGEND OAK DR	taps into 20003					PIPE IN	600
4 HALEY DEBRA H	20010 LEGEND OAK DR	U – BRANCH	Short Tap				GROUND	
5 WATKINS KENNETH C SR & KAY C	20011 LEGEND OAK DR	U – BRANCH	Long Tap					
6 SMITH JERALD E & PHYLLIS	20015 LEGEND OAK DR	taps into 20011						
7 HALL WILLIAM JR & BARBARA	20018 LEGEND OAK DR	taps into 20010				LEGEND OAK	,,,,,,,,,,,,,,,,,,,,,,,,,,,,,,,,,,,,,	
8 JORDAN GREGORY C & MELODIE	20019 LEGEND OAK DR	U – BRANCH	Long Tap			DRIVE	HYDRO TEST	NO
9 ENRIQUEZ JUSTO R & YOLANDA G	20022 LEGEND OAK DR	U – BRANCH	Short Tap				1231	
10 ABRAHAMSEN ROBERT W	20023 LEGEND OAK DR	taps into 20019						
11 MCEACHERN JEFFREY S	20026 LEGEND OAK DR	taps into 20022						
12 HALBROOK RICHARD A & JOANN	20027 LEGEND OAK DR	CURBSTOP	Long Tap				BACTT	NO
13 GUSTAFSON B L	20030 LEGEND OAK DR	U – BRANCH	Short Tap				BACTI	NO
14 PAYNE FREDERICK P & KATHLEEN	20034 LEGEND OAK DR	taps into 20034						
15 AMBROSE RICHARD	8302 BUNKER BEND DR	CURBSTOP	Long Tap				LENGTH OF	0
16 STEFFEN MICHAEL & PAULINE	8306 BUNKER BEND DR	U – BRANCH	Long Tap			BUNKER BEND	GROUND	U
17 LACY GERALD J & IDA M	8310 BUNKER BEND DR	taps into 8306				DRIVE	HYDRO	NO
18 SHAAR JUNE	8314 BUNKER BEND DR	U – BRANCH	Short Tap				TEST	NO
19 MARULES TED	8318 BUNKER BEND DR	taps into 8314					BACT T	NO
		TOTA	\L	TO	OTAL	TOTAL	TOT	AL
SECTION 3 TOTA	LS	U – Bra	nch	Cui	rbstop	Short Tap	Long	Тар
		8			3	5	6	





HARRIS COUNTY MUD 132 WATERLINE REPLACEMENT PHASE 4 HOMEOWNER AND RESIDENT ISSUES

August 15, 2024

SUMMARY

1. 20007 Fawn Hollow- Bob Garlington

- Homeowner called about a leak he suspected was due to the contractors digging near his house. On Friday, July 26th,

 Texkota Foreman and I went to the homeowner's house but the foreman could not find a leak anywhere near the meter box. He was certain there was a leak because his Eye On Water app alerted him of high water usage. We then checked his toilets and determined that 2 of his toilets had a leak. I suggested him call a plumber but he was hesitant because he felt it was the contractor's fault that his toilets were leaking. I stated that if the plumber determined his leaking toilets were caused by the contractor, then his plumbing fees would be reimbursed.
 - See invoice attached. The plumber states that there was a lot of sand buildup in his toilets. When I spoke to him on the phone, he stated he could not 100% say that it was due to the contractors. He noted that the toilets were about 10 years old.

2. 19515 Sandy Shores Dr.- Derek G.

- As I met with the homeowner to go over exactly where the divots and low spots were, he stated that he believed there to be a leak near where the valves where installed on his yard because the ground tends to stay wet even when the weather has been dry.
 - I met with Dylan on the property but it had just rained a lot over the past few days so Dylan suggested to wait a few days so that the ground can be dry in order to determine if that area remained wet. After 4 days of dry weather we went back out and that area was still damp. Homeowner also has the Eye On Water app so he does not believe the leak (if any) is on his side. Inframark has the work order out and the area marked from the locator. They should be out there any day.

3. 20131 Sunny Shores- Roy DeLaRosa

Homeowner is still upset about the storage yard staying there until next year. He said there are several other neighbors that are not happy about the amount of dust that is being dispersed into the air, which in turn is getting their cars and houses extremely dirty. He said the other residnets and himself would like to meet with me and my supervisor. I stated that he is more than welcomed to attend the Board Meeting in August, but that it will likely not resolve anything being as that Texkota has an ongoing deal with the golf course (Ken) and the District has nothing to do with it

4. 8314 Bunker Bend- Roger Holcomb

Homeowner was irate when the contractors started digging in his yard. Texkota's foreman, Pico, called me and asked if I could talk to him. When I attempted to speak to him he demanded to see documentation stating that the contractor's have a right to dig in his yard. I simply stated that they are within the utility easement that is owned by the MUD District. He kept raising his voice at myself and John (Superintendent) so I calmly told him that if he continued to yell, I was going to call the constables. He went inside and slammed his door. One of his claims is that no one informed him that there was going to be any digging on his property. John proceeded to hand him a door hanger and he refused it and demanded John leave his property. When John walked away, he handed me the door hanger. After the angry couple went inside again, I placed the door hanger on the door. He proceeded to grab it, crumble it and throw it in the back of my truck. Constables were not called this time because he did not directly threaten anyone.

5. 19910 & 19918 Sweetgum Forest Dr.

Residents contacted me recently regarding low spots in their yard. I told them that Texkota will come out and fill the low spots and re sod. Once Texkota begins restoration on Section 1 (in the next few weeks), I told them their yards will be restored again as well.

***** ACTION ITEMS IN RED

**** Updates are in Black

INVOICE

Bill To

954

Bob Garlington 20007 Fawn Hollow Ct Humble, Tx 77346 (281) 851-4201

Spurlock Plumbing

2162 Spring Stuebner Rd. Ste 140 PMB 311

Spring, Tx 77389

Phone: (281) 272-8150

Email: Spurlockplumbing@aol.com

Payment Due upon receipt terms Invoice # Date 07/29/2024

Texas State Board of Plumbing Business / Examiners 1-512-936-5200. M-Tax #

36852. TIMOTHY SPURLOCK

Description	Total
Master bath	\$150.00
Replaced fill valve and gasket to tower style flush valve.	
Powder bath	\$150.00
Replaced fill valve and flapper.	
Upstairs hall bath	\$140.00
Replaced fill valve	

Subtotal \$440.00 **Total** \$440.00

Payment Summary

Remaining Amount	\$0.00
Paid Total	\$440.00
07/29/2024 - Check #8956	\$440.00

Notes:

Fill valves a were partially clogged with sand, filling the tanks very slowly and running. Lots of sand settled in bottom of tank.

Bob Garlington

AGREEMENT FOR OWNER'S REPRESENTATIVE AND COMMUNITY LIAISON SERVICES

This AGREEMENT FOR OWNER'S REPRESENTATIVE AND COMMUNITY LIAISON SERVICES (the "Agreement") is made and entered in by and between Harris County Municipal Utility District No. 132, a political subdivision of the State of Texas (the "District") and MDKJ, LLC dba Hybrid Inspection Services, a limited liability company (the "Consultant").

RECITALS

WHEREAS, the District is a political subdivision of the State of Texas which acts through a duly elected board of directors (the "Board") to provide water, sewer and drainage services to property owners within its boundaries and to certain out-of-District customers; and

WHEREAS, in order to provide such services the District owns and operates various water, sewer and drainage facilities; and

WHEREAS, the Board periodically solicits bids for projects consisting of the construction, repair or replacement of District facilities; and

WHEREAS, the Board solicited bids for a project entitled Waterline Replacement Phase 4 (the "Phase 4 Project") and awarded the Phase 4 Project to the low bidder, Texkota Enterprises, LLC (the "Phase 4 Contractor"); and

WHEREAS, the District, as owner, and the Contractor entered into that certain Agreement for Construction Services Relating to Waterline Replacement Phase 4 (as amended from time to time, the "Phase 4 Construction Contract"); and

WHEREAS, the Board wishes to engage the services of a company which can act as its representative (the "Owner's Representative") to oversee the Phase 4 Project and such other projects as it may designate and to act on the District's behalf with respect to such construction projects; and

WHEREAS, the Board wishes to engage the services of a company which can act as its liaison to members of the community (the "Community Liaison") and investigate such issues as damage to resident property due to District construction or high water events; and

WHEREAS, the Consultant is interested in being retained by the District to act as Owner's Representative under the Phase 4 Construction Contract and other similar construction contracts and as Community Liaison;

NOW, THEREFORE, pursuant to the foregoing and other consideration received, the District and the Consultant agree as follows:

- 1. <u>Terminology in the Agreement</u>. Capitalized terms that are not defined in this Agreement shall have the meaning given to them in the Phase 4 Construction Contract. In the event the District elects to use the services of the Owner's Representative with respect to other construction contracts, capitalized terms that are not defined in this Agreement shall have the meaning given to them in the applicable construction contract.
- 2. <u>Designation of Project Representative.</u> The Board hereby appoints the Consultant as Owner's Representative under the Phase 4 Construction Contract and authorizes it to act on the District's behalf with respect to the Phase 4 Project. The Consultant acknowledges that it has received and

138817088 2 - 1 -

reviewed the Phase 4 Construction Contract and is familiar with all duties of the Owner's Representative thereunder and accepts its appointment as Owner's Representative under the Phase 4 Construction Contract.

- 3. <u>Designation of Community Liaison</u>. The Board hereby appoints the Consultant as Community Liaison under this Agreement and authorizes it to act on the District's behalf as set forth in more detail in Section 8 of this Agreement, subject at all times to oversight by the Board. The Consultant accepts its appointment as Community Liaison.
- 4. <u>Personal Contract</u>. This is a personal contract with all services thereunder to be undertaken by Gianina Jasso, unless otherwise consented to by the Board.
- 5. <u>Services as Owner's Representative.</u> Without limiting the duties of the Owner's Representative as set forth in the Construction Contract, the parties agree that the Owner's Representative shall do the following (the "Owner's Representative Services"):
- (a) <u>Time Commitment</u>. The Consultant shall perform Owner's Representative Services under this Agreement while the Phase 4 Project is under construction. The District may designate additional construction projects with respect to which it wishes the Consultant to perform Owner's Representative Services as set forth in more detail in Section 7.
- (b) <u>Liaison With Contractor</u>. The Consultant shall act as the liaison between the Contractor and the Board and shall be responsible for communicating with the Contractor.
- (c) <u>Communicating with the Board</u>. The Consultant shall attend monthly Board meetings. The Consultant shall also attend special Board meetings, if requested to do so by the Board. At each monthly meeting the Consultant shall present to the Board a written assessment of the quality of the Work and progress in completing the Work. Each such report shall note all issues that have arisen during the previous time period and the measures taken to address the issues. The Consultant shall make such additional written reports as the Board may request from time to time. All reports shall be emailed to the District at least three days before each Board meeting. Reports can be emailed to timstine@earthlink.net. The Consultant shall coordinate with the Board between meetings by contacting the Board member so designated by the Board.
- (d) <u>Handling of Complaints</u>. The Consultant will keep apprised of complaints regarding damages or other issues that residents have with the Phase 4 Project, notify the Phase 4 Contractor and the Board of the complaints, and attempt to get resolution of the complaints from the Phase 4 Contractor.
- (e) <u>Timely Completion of the Project</u>. The Consultant acknowledges that it is very important to the Board that the Phase 4 Project be completed on schedule and the Board expects the Consultant to provide strict oversight of the Phase 4 Contractor's progress on the Work. The Consultant shall work with the Board, the Phase 4 Contractor and the Engineer to complete the Project on a timely basis and pursuant to the approved Work Schedule.
- (f) Obstruction or Difficulty Encountered on Site. In the event the Phase 4
 Contractor encounters an obstruction, difficulty or condition at the Site which the Phase 4 Contractor contends was unforeseen and could not be anticipated, the Consultant will meet with the Phase 4
 Contractor, Engineer and other Owner's Consultants, if any, to discuss recommendations and alternatives.
 The Consultant will make recommendations to the Board as to how to handle the obstruction or difficulty

138817088.2 - 2 -

and the impact on the Contract Price and Completion Date. The Consultant shall work diligently with all parties to get a resolution to the obstruction or difficulty delaying the Work.

- (g) <u>Construction Obligations</u>. The Consultant shall generally be present to oversee the Phase 4 Contractor's work when the Phase 4 Contractor is on site. The Consultant shall make herself available to the Phase 4 Contractor and other consultants at the work site for questions, issues and coordination. She shall attend all progress meetings called by the Phase 4 Contractor and shall initiate such additional meetings with the Phase 4 Contractor and other consultants as she deems necessary in order to facilitate the timely completion of the Phase 4 Project.
- (h) <u>Written Correspondence</u>. The Consultant shall review all written correspondence she receives during the course of the Phase 4 Project and endeavor to ensure that all such correspondence is adequately and promptly addressed by Consultant or other parties working on the Phase 4 Project.
- (i) <u>Minimizing Delays</u>. The Consultant shall coordinate with the necessary parties to attempt to expedite receipt of reviews or approvals and shall attempt to secure a two business day turnaround in the event the requested review or approval or Request for Information is due to unforeseen events during construction.
- (j) <u>Testing</u>. The Consultant shall schedule and conduct independent tests and inspections of the Work on the Phase 4 Project as necessary (or insure such testing is conducted by the Engineer). Such tests and inspections shall be scheduled and conducted with reasonable promptness.
- (k) <u>Change Orders; Excused Delays</u>. The Consultant will review each request by the Phase 4 Contractor for a change order or excused delay and shall recommend for or against acceptance of each request.
- (1) <u>Defective Work</u>. The Consultant shall (i) reject Work which does not conform to the Phase 4 Contract Documents, (ii) stop the Work in order to require the proper execution of the Work, (iii) order the correction of Work which is defective, substandard or not in conformance with the applicable Phase 4 Contract Documents, and (iv) require special inspection or testing of the Work in accordance with the provisions of the Phase 4 Contract Documents. The Consultant shall endeavor to consult with the Board or its designee prior to taking the actions set forth in this paragraph; however, the Consultant shall use her best judgment and take action if time does not permit consultation with the Board or its designee.
- (m) <u>Request for Consent</u>. The Consultant shall confer with the Engineer as needed concerning the Work and upon the Engineer's request. The Consultant shall respond promptly to all requests from the Engineer to consent to a proposed action of the Engineer which requires the consent of the Owner's Representative under the Phase 4 Construction Contract.
- (n) <u>Site Visits and Completion</u>. The Consultant shall participate in the Engineer's visits to the Site, including the final visit to ascertain completion of the Work.
- 5. <u>Restrictions on Consultant's Authority</u>. Consultant does not have the authority to direct any change in the Work or to authorize any adjustment to the Completion Dates, any increase in the Contract Price or any other modification to the schedule of the Work or the Phase 4 Contractor's compensation, which authority is reserved to the Board.

138817088.2 - 3 -

- 6. <u>Limitations on Consultant's Responsibility.</u> Notwithstanding anything to the contrary in this Agreement, Phase 4 Contractor is solely responsible for the means and methods of the Work and for the safety of the Phase 4 Project, the Project Land, and each Site.
- 7. Additional Construction Projects. The District may designate other construction projects for which it wishes to retain the Consultant as Owner's Representative. If it makes such a designation and the Consultant agrees to serve as Owner's Representative with respect to one or more additional projects, all the terms of this Agreement shall apply with respect to such additional projects and Consultant shall act as Owner's Representative under the applicable construction contract on the same terms as set forth herein with respect to the Phase 4 Construction Contract.
- 8. <u>Services as Community Liaison.</u> The parties agree that the Consultant shall undertake the following tasks in its capacity as Community Liaison (the "Community Liaison Services" and together with the Owner's Representative Services, the "Services"):
- (a) <u>Time Commitment</u>. The Consultant shall perform Community Liaison Services under this Agreement during the term of the Agreement and irrespective of whether the Consultant is also acting as Owner's Representative under a construction project.
- (b) <u>Liaison With Community</u>. The Consultant shall be responsible for promptly responding to District residents and others with complaints or requests concerning District projects or water, sewer and drainage facilities in the community. The Consultant shall treat each complainant with courtesy in all dealings.
- (c) <u>Reports.</u> The Consultant shall make a thorough written report of each complaint or request and obtain any data that it can which is relevant to determining the validity of the complaint or the feasibility of the request.
- (d) <u>Communicating with the Board</u>. The Consultant shall attend monthly Board meetings. The Consultant shall also attend special Board meetings, if requested to do so by the Board. At each monthly meeting the Consultant shall present to the Board a written report of all complaints and requests from District residents, businesses and others regardless of whether they derive from a District construction project. Each such report shall note all issues that have arisen during the previous time period and the measures taken to address the issues. All reports shall be emailed to the District at least three days before each Board meeting. Reports can be emailed to timstine@earthlink.net. The Consultant shall coordinate with the Board between meetings by contacting the Board member so designated by the Board.
- (e) <u>Board Feedback</u>. The Board shall make a determination with respect to each complaint or request brought to it by the Consultant. Consultant shall relay the Board decision to the resident or other person making the complaint or request. In no event shall Consultant have authority to settle any request or complaint on its own without Board approval.
- (f) Other Community Outreach. The Board may ask the Consultant to undertake other community outreach programs, and the Consultant may wish to discuss some. The parties will agree on the terms of such additional community outreach programs.
- 9. <u>Compensation</u>. In consideration of the Services, the District will compensate the Consultant as follows, provided the payment procedures set out in Section 10 are followed: \$500 per day for each day of service. The compensation will be all-inclusive and Consultant shall not be entitled to

138817088.2 - 4 -

reimbursement of expenses or mileage in connection with performing the Services, unless otherwise approved by the Board.

Consultant shall be fully responsible for payment of all federal, state or local taxes on its business and all sales, consumer, use and similar taxes applicable to the Services under this Agreement.

10. <u>Payment Procedures</u>. The Consultant acknowledges that the District's Board of Directors meets the third Thursday of each month to pay bills. Invoices presented seven days before the meeting date will be presented for payment, and, if approved, will be paid within a week after the meeting date. The District may require that all invoices separate out time spent for Owner's Representative Services and time spent for Community Liaison Services. Invoices with supporting documentation shall be mailed or emailed to the District's bookkeeper as follows:

Harris County Municipal Utility District No. 132 c/o Myrtle Cruz, Inc. 3401 Louisiana Street, Suite 400 Houston, Texas 77002-9552 Attention: Ms. Karrie Kay Karrie_kay@mcruz.com

- 11. <u>Standard of Performance.</u> The Consultant represents and warrants that it is fully qualified to carry out its duties under this Agreement and, to the extent required, is fully licensed to do so. The Consultant represents and warrants that it will perform its services under this Agreement diligently in accordance with all customary standards in the industry using its best skill and judgment.
- 12. <u>Compliance with Applicable Laws.</u> The Consultant shall observe and comply with all applicable federal, state and local laws and regulations.
- 13. Indemnification. TO THE FULLEST EXTENT PERMITTED BY LAW, THE CONSULTANT, FOR ITSELF AND ITS SUCCESSORS AND ASSIGNS, AGREES TO DEFEND, INDEMNIFY AND HOLD HARMLESS THE DISTRICT AND ITS OFFICERS, DIRECTORS, REPRESENTATIVES, AND AGENTS, FROM EVERY LOSS, DAMAGE, INJURY, COST, EXPENSE, CLAIM, JUDGMENT, OR LIABILITY OF EVERY KIND OR CHARACTER (INCLUDING SPECIFICALLY ATTORNEYS' FEES, COURT COSTS AND OTHER EXPENSES INCURRED IN ENFORCING THIS INDEMNITY PROVISION), WHETHER IN CONTRACT, TORT, OR OTHERWISE, WHICH ARISES DIRECTLY OR INDIRECTLY FROM THE CONSULTANT'S WILLFUL, INTENTIONAL, RECKLESS OR NEGLIGENT (WHETHER ACTIVE, PASSIVE, OR GROSS) ACTS OR OMISSIONS RELATED TO OR ARISING FROM THIS AGREEMENT, EXCEPT FOR ANY LOSS, DAMAGE, INJURY, COST, EXPENSE, CLAIM, JUDGMENT, OR LIABILITY CAUSED BY THE NEGLIGENCE OF THE DISTRICT, ITS SUCCESSORS AND ASSIGNS. THIS INDEMNITY AND HOLD HARMLESS PROVISION WILL APPLY WHETHER SUCH ACTS OR OMISSIONS ARE CONDUCTED BY THE CONSULTANT OR ANY SUBCONTRACTOR OR AGENT OF THE CONSULTANT.
- 14. <u>Insurance</u>. The Consultant shall maintain and keep in force during the term of this Agreement insurance with coverage to the limits of liability set forth on Exhibit A, attached hereto and by this reference made a part hereof. The Consultant shall be required to include the District and its directors as additional insureds as respects the general liability and automobile liability policies and to waive subrogation in favor of the District, its directors, officers, agents, and employees in the general liability and automobile liability policies. Before the Consultant begins work under this Agreement, an acceptable certificate of insurance shall be filed with the District.

138817088.2 - 5 -

- 15. <u>Ownership of Work.</u> The Consultant's work product relating to the Services shall be the property of the District.
- 16. <u>Independent Contractor.</u> The Consultant is engaged as an independent contractor, and all of the Services provided for herein shall be accomplished by the Consultant in such capacity. Consultant is not a partner, joint venturer or employee of the District.
- 17. <u>Subcontractors</u>. The Consultant shall not perform the Services under this Agreement through subcontractors without the prior written consent of the District.
- 18. <u>Term.</u> This Agreement will commence on August 15, 2024 and terminate August 14, 2029; provided, however, either party may terminate this Agreement by providing sixty (60) days' written notice to the other. The Consultant shall not be entitled to any payment other than for work performed prior to such termination.
- 19. <u>No Waiver</u>. The failure of the District through the Board to notify the Consultant of any default under the terms of this Agreement shall not be deemed to be an acceptance by the District of any such default by the Consultant or construed to be a waiver of any term, covenant, or condition set forth in this Agreement, nor of the District's right to declare a default for any such default or subsequent breach, and the failure of the District to insist upon strict performance of any of the terms, covenants, or conditions of this Agreement shall not be construed as a waiver or relinquishment for the future of any such terms, covenants, conditions or options, but the same shall be and remain in full force and effect.
- 20. <u>Severability</u>. In case any one or more provisions set forth in this Agreement or the application thereof to any person or circumstances shall for any reason be held invalid, illegal or unenforceable in any respect, any such invalidity, illegality, or unenforceability shall not affect any other provision of this Agreement or the application of such provisions to other persons or circumstances, and this Agreement shall be enforced to the greatest extent permitted by law. If, in the District's judgment, such invalidity, illegality or unenforceability materially alters this Agreement, the District shall have the right to terminate this Agreement.
- 21. <u>No Third Party Beneficiary</u>. This Agreement is not intended, and shall not be deemed or construed, to confer any rights, powers or privileges on any person, firm, partnership, corporation or other entity not a party hereto except as may be expressly provided herein to the contrary.
- 22. <u>Modification.</u> This Agreement represents the entire agreement between the District and the Consultant and shall be subject to change or modification only with the mutual written consent of the parties.
- 23. <u>Assignability.</u> This Agreement shall not be assignable without the written consent of the other party.
- 24. <u>Certifications</u>. The Consultant makes the certifications described on Exhibit B, attached hereto and by this reference made a part hereof, which shall be part of this Agreement with the same force and effect as if written in the body of this Agreement.
- 25. <u>Form 1295</u>. Pursuant to Texas Government Code Section 2252.908 (the "Interested Party Disclosure Act" or the "Act"), the District may not enter into this Agreement unless the Consultant provides to the District a completed and signed TEC Form 1295 which has been assigned a certificate number by the Texas Ethics Commission (the "TEC"). Pursuant to the rules prescribed by the TEC, the

138817088.2 - 6 -

TEC Form 1295 must be completed online through the TEC's website at https://www.ethics.state.tx.us_assigned a certificate number, printed, signed and provided to the District. Consultant represents that it submitted the TEC Form 1295 to the District prior to execution of this Agreement.

26. <u>Counterparts.</u> This Agreement may be executed in counterparts, each of which shall constitute an original, and all such counterparts together will constitute and be one and the same instrument.

138817088.2 - 7 -

IN WITNESS HEREOF, the parties hereto have exect each of equal dignity, as of	cuted this Agreement in multiple copies,
	HARRIS COUNTY MUNICIPAL UTILITY DISTRICT NO. 132
	President, Board of Directors
ATTEST:	
Secretary, Board of Directors	
	MDKJ, LLC dba Hybrid Inspection Services
	Title:

138817088.2 - 8 -

EXHIBIT A—INSURANCE REQUIREMENTS

Commercial General Liability.

\$1,000,000 Each Occurrence \$2,000,000 Annual Aggregate

Comprehensive Automobile Liability:

\$1,000,000 Combined Single Limit

Professional Liability

\$1,000,000 Each Occurrence \$2,000,000 Annual Aggregate

EXHIBIT B—STATE LAW CERTIFICATIONS

- Boycotting Israel. As a condition of this Agreement, pursuant to Chapter 2271, Texas Government Code, and solely for purposes relating to Chapter 2271, Texas Government Code, the Consultant represents and warrants that at the time of this Agreement, it is not a company that boycotts Israel and further agrees that it will not boycott Israel through the term of this Agreement. The terms "boycotts Israel" and "boycott Israel" as used in this Section have the meanings assigned to the term "boycott Israel" in Section 808.001 of the Texas Government Code, as amended. For purposes of this paragraph, "company" means a for-profit organization, association, corporation, partnership, joint venture, limited partnership, limited liability partnership, or limited liability company, including a wholly owned subsidiary, majority-owned subsidiary, parent company, or affiliate of those entities or business associations that exists to make a profit.
- in Business with Iran, Sudan or Foreign Terrorist Organizations. As a condition of this Agreement, pursuant to Chapter 2252, Texas Government Code, and solely for purposes relating to Chapter 2252, Texas Government Code, the Consultant represents and warrants that it is not a company that: (i) engages in business with Iran, Sudan, or any foreign terrorist organization as described in Chapter 2270 of the Texas Government Code, or Subchapter F of Chapter 2252 of the Texas Government Code; or (ii) is listed by the Texas Comptroller of Public Accounts under Section 2270.0201 or 2252.153 of the Texas Government Code. The term "foreign terrorist organization" as used in this Section has the meaning assigned to such term in Section 2252.151 of the Texas Government Code. For purposes of this paragraph, "company" means a sole proprietorship, organization, association, corporation, partnership, joint venture, limited partnership, limited liability partnership, limited liability company, or other entity or business association whose securities are publicly traded, including a wholly owned subsidiary, majority-owned subsidiary, parent company, or affiliate of those entities or business associations, that exists to make a profit.
- Compliance with Laws Prohibiting Contracts with Companies that Boycott Energy Companies. To the extent this Agreement constitutes a contract for goods or services for which a written verification is required under Section 2274.002. Texas Government Code, as amended, the Consultant hereby verifies that neither it nor its parent company, whollyor majority-owned subsidiaries, and other affiliates, if any, boycott energy companies and will not boycott energy companies during the term of this Agreement. The foregoing verification is made solely to enable the District to comply with such Section and to the extent such Section does not contravene applicable Federal or Texas law. As used in the foregoing verification, "boycott energy companies," a term defined in Section 2274.001(1), Texas Government Code by reference to Section 809.001, Texas Government Code, shall mean, without an ordinary business purpose, refusing to deal with, terminating business activities with, or otherwise taking any action that is intended to penalize, inflict economic harm on, or limit commercial relations with a company because the company (A) engages in the exploration, production, utilization, transportation, sale, or manufacturing of fossil fuel-based energy and does not commit or pledge to meet environmental standards beyond applicable federal and state law; or (B) does business with a company described by (A) above."
- 4. <u>Compliance with Laws Prohibiting Contracts with Companies that Discriminate Against a Firearm Entity or Firearm Trade Association</u>. To the extent this Agreement constitutes a contract for goods or services for which a written verification is required under Section 2274.002, Texas Government Code, as amended, the Consultant hereby verifies that neither it nor its parent company, wholly- or majority-owned subsidiaries, and other affiliates, if

any, has a practice, policy, guidance, or directive that discriminates against a firearm entity or firearm trade association and will not discriminate against a firearm entity or firearm trade association during the term of this Agreement. The terms "discriminates against a firearm entity or firearm trade association" and "discriminate against a firearm entity or firearm trade association" have the meaning assigned to the term "discriminate against a firearm entity or firearm trade association" in Section 2274.001(3), Texas Government Code (as added by SB 19).

- 5. Preservation of Records. The requirements of Subchapter J, Chapter 552, Government Code, may apply to this Contract. The Consultant represents and warrants that, to the extent the Contract represents a contract for goods or services within the meaning of Section 552.371 of the Texas Government Code, as amended, the Consultant will (i) preserve all contracting information related to the Contract as provided by the records retention requirements applicable to the District through the term of the Contract, (ii) promptly provide to the District any contracting information related to the Contract that is in the custody or possession of the Consultant on request of the District, and (iii) upon completion of the term of this Contract, either (a) provide at no cost to the District all contracting information related to the Contract that is in the custody or possession of the Consultant or (b) preserve the contracting information related to the Contract as provided by the records retention requirements applicable to the District. The term "contracting information" as used in this paragraph means information related to the Contract in Consultant's custody or possession, including:
- (a) information in a voucher or the Contract relating to the receipt or expenditure of public funds by the District;
- (b) solicitation of bid documents relating to the Contract with the District;
- (c) communications sent between the District and Consultant during the solicitation, evaluation, or negotiation of the Contract;
- (d) documents, including bid tabulations, showing the criteria by which the District evaluated Consultant or potential contractors responding to a solicitation and, if applicable, an explanation of why Consultant was selected; and
- (e) communications and other information sent between the District and Consultant related to the performance of the Contract or work performed thereunder on behalf of the District.
- 6. <u>No Notice of Non-Compliance</u>. Consultant declares that it has not received from a governmental body a notice of noncompliance with a provision of Subchapter J, Chapter 552, Texas Government Code, or, if such a notice has been received, Consultant has taken adequate steps to ensure future compliance with such subchapter and has provided or upon request will provide documentation of same.



ENGINEER'S REPORT

Date: August 15, 2024

To: Harris County MUD No. 132 Board of Directors

From: Nicholas N. Bailey, P.E.

BGE, Inc.

11. Approve Engineer's Report:

a. Annual Tank Evaluations: Update

Tank	Next	Age/Last	Comments
	Evaluation	Recoat	
WP1 bolted GST	Aug-24	1996/2018	2023: Exterior only. Fair overall condition. Likely will need to be replaced within five years.
WP1 welded GST	Aug-24	2010	2023: Exterior only. Fair overall condition.
WP1 HPT1	Aug-24	1997/2018	2023: Exterior only. Good overall condition.
WP1 HPT2	Aug-24	1998/2022	2023: Exterior and interior. Good overall condition.
WP1 HPT3	Aug-24	2010/2018	2023: Exterior only. Good overall condition.
WP2 bolted GST	Sept-24	1994/Unknown	2023: Exterior and interior. Fair overall condition. Likely will need to be replaced within five years.
WP2 welded GST	Sept-24	2011/2022	2023: Exterior and interior. Good overall condition.
WP2 HPT1	Sept-24	2014	2023: Exterior only. Fair overall condition.
WP2 HPT2	Sept-24	2019	2023: Exterior only. Good overall condition.

We are scheduled to start the 2024 annual tank inspections this month. The galvanized, bolted ground storage tanks at both water plants will likely need to be replaced within the next five years.

Engineer's Report Harris County MUD No. 132 August 15, 2024 Page 2 of 5

b. Capital Improvement Projects:

i. Waterline Replacement, Phase 3: ACTION ITEM

The contractor, G&A Boring Direccional, LLC, Inc, is substantially complete with construction of the revised scope on the project. We have processed Pay Estimate No. 11 &Final (copy attached), which lists the economic disincentives and damages along with the total claim amount filed with the surety company.

ii. Waterline Replacement, Phase 3B: ACTION ITEM

The contractor, Texkota Enterprises, LLC, is complete with work on the project. We have no pay estimate to present at this month's meeting. We have processed Change Order No. 5 (copy attached) in the amount of \$3,860.52 for the additional work required to restore water service to the three houses on Pinehurst Trail Drive that are in HCMUD151. We are also presenting and recommending approval of an invoice from Ninyo & Moore in the amount of \$1,977.50 for construction materials testing services (copy attached).

iii. Waterline Replacement, Phase 4: ACTION ITEM

The contractor, Texkota Enterprises, LLC, continues work on the project. We are presenting and recommending approval of Pay Estimate No. 1 in the amount of \$170,342.10 (copy attached). We have also processed Change Order No. 1 and Change Order No. 2 (copies attached) in the amounts of \$25,541.36 and \$12,770.68 for dewatering of bore pits due to the presence of groundwater in the construction areas.

Phase 4 will fill in the remaining areas between the first three phases. The scope of Phase 4 includes Pinehurst of Atascocita Section 7, Pinehurst of Atascocita Section 11, and Atascocita Shores Section 5.

iv. Waterline Replacement, Phase 5: ACTION ITEM

Attached is a proposal for our engineering and surveying services for Phase 5. Once authorized, we will get started on the initial topo survey and design work. The total length of water line replacement in Phase 5 will be approximately 14,500 LF. The scope of Phase 5 includes Pinehurst of Atascocita Section 4 and Atascocita Shores Section 6.

Engineer's Report Harris County MUD No. 132 August 15, 2024 Page 3 of 5

v. Drainage Channel Improvements near Apartments: ACTION ITEM

The contractor, Solid Bridge Construction, LLC, is complete with work on the project. We are presenting and recommending approval of Pay Estimate No. 3 & Final in the amount of \$159,575.86 (copy attached) We are also presenting and recommending approval of an invoice from Ninyo & Moore in the amount of \$121.25 for construction materials testing services (copy attached).

vi. Rehabilitation of Water Plant Tanks: **ACTION ITEM**

We are finalizing the plans for the rehabilitation of the interior and exterior of the welded steel ground storage tank (GST) at Water Plant No. 1 and the 20,000-gallon hydropneumatic tank at Water Plant No. 2. We are now requesting board authorization to begin advertising the project for bids. We would like to have bid results ready for board approval at the October meeting in preparation for having the rehab work performed this upcoming winter.

vii. 30" Sanitary Sewer Line along W. Lake Houston Parkway: ACTION ITEM

HCMUD151 and HCMUD132 share ownership of a 30" gravity sanitary sewer line along W. Lake Houston Parkway. HCMUD151 has televised the segment within their MUD but not the segment extending into HCMUD132. The HCMUD151 engineer recommends moving forward with the rehabilitation of the 30" sanitary sewer line. The agreement between HCMUD151 and HCMUD132 states that HCMUD132 is responsible for maintenance and repair of this 30" line. We are presenting in this report a proposal for cleaning, televising and evaluating the segment of 30" sanitary sewer line that lies within HCMUD132 in preparation for potentially rehabbing the entire line in both MUDs.

c. Additional Drainage Areas: ACTION ITEM

1. Tree Removal in Drainage Channels – Following Hurricane Beryl, Stuckey's performed a special inspection of the drainage channel and cleared several trees that had fallen. This additional work is reflected on their monthly invoice (copy attached). Afterwards, we coordinated with a separate contractor (HB Hydro Ax, LLC) to remove and haul off the trees that had been cleared. We are now presenting and recommending approval of an invoice from HB Hydro Ax, LLC in the amount of \$34,500.00 for these services (copy attached).

Engineer's Report Harris County MUD No. 132 August 15, 2024 Page 4 of 5

- 2. Point Hole 8 Drainage Repairs We have picked up some survey topo for the swale that crosses from Point Hole 8 through the Point Hole 2 fairway in order to evaluate options for improving drainage and reducing standing water in this area, including along the cart path.
- 3. Drainage Channel Outfall to Atascocita Shores We are evaluating options for cleaning out and desilting the drainage channel between the overflow weir and the Atascocita Shores culvert crossing.
- 4. Golf Villas, Point Hole 9 We've put together an option for making drainage improvements to the existing storm sewer system around Golf Villas, including a proposed detention pond near the tee box on Point Hole 9. We'll plan to present this idea in more detail at next month's meeting.
- 5. Pinehurst Hole 8 We have received a bid from Resha Corporation / Epic Industries (Brian McNeese) in the amount of \$98,936.09 for the drainage improvements around the Pinehurst Hole 8 tee box. We did receive a bid in a lower amount from another contractor (Elite Construction), but it was on an earlier bid form with fewer items. We have requested that they update their bid on the latest bid form.

d. EPA Lead and Copper Rule Revisions: Update

We are almost complete with the service line inventory spreadsheet and have a few remaining areas to coordinate with Inframark as part of the service line inventory for the Lead and Copper Rule Revisions (LCRR). The service line inventory is required to be submitted to the TCEQ by October 16th.

e. Atascocita Joint Operations Board: Update

The board meets next week. They will move forward soon with the belt press replacement and the belt press building rehabilitation.

f. Development Plan Reviews: Update

I have had some recent correspondence with developer and engineer of a potential retail development (Shoreline Square) on the tract at the NE corner of FM1960 and Atascocita Shores Drive. They've provided the attached site plan with initial utility layout. They've asked about the possibility of running a public water line through the development.

Engineer's Report Harris County MUD No. 132 August 15, 2024 Page 5 of 5

g. Review and Authorize Capacity Commitments: No Update

ACTION ITEMS:

- 1. Approve Pay Estimate No. 11 & Final for Waterline Replacement, Phase 3.
- 2. Approve Change Order No. 5 for Waterline Replacement, Phase 3B.
- 3. Approve invoice from Ninyo & Moore for construction materials testing services for Waterline Replacement, Phase 3B.
- 4. Approve Pay Estimate No. 1 for Waterline Replacement, Phase 4.
- 5. Approve Change Order Nos. 1 and 2 for Waterline Replacement, Phase 4.
- 6. Authorize Engineer to proceed with survey topo and design per proposal for Waterline Replacement, Phase 5.
- 7. Approve Pay Estimate No. 3 & Final for Apartment Culverts project.
- 8. Approve invoice from Ninyo & Moore for construction materials testing for Apartment Culverts project.
- 9. Authorize Engineer to advertise for bids the Rehabilitation of Water Plant Tanks project.
- 10. Approve Engineer proposal for 30" Sanitary Sewer Line Cleaning and Televising.
- 11. Approve Invoice from HB Hydro Ax, LLC for removal of downed trees along drainage channels.



August 13, 2024

Harris County MUD No. 132 c/o Myrtle Cruz Inc. 3401 Louisiana Street, Suite 400 Houston, Texas 77002

Attention: Karrie Kay

Re: Pay Estimate No. 11-Final Harris County MUD 132 Waterline Replacement Phase 3 BGE Job No. 8552-00

Dear Ms. Kay:

Enclosed herewith is **Pay Estimate No. 11-Final** from G&A Boring Direccional, LLC for work performed on the referenced project for the period indicated. I have reviewed the quantities completed and submitted for payment, and recommend that this estimate be processed for payment. The enclosed estimate is for your further handling and processing.

Should you have any questions regarding this pay estimate, please contact me at 281-558-8700.

Sincerely,

Gary L. Goessler, PE

Project Manager, Construction Management

TBPE Registration No. F-1046

cc: Kathleen Ellison – Norton Rose Fulbright US LLP Jane Maher – Norton Rose Fulbright US LLP Nick Bailey, PE – BGE Kyle Adams, PE – BGE

GandA Boring Direccional, LLC

Harris County MUD No. 132 Waterline Replacement Phase 3 BGE Job No. 8552-00 Pay Estimate No. 11

				-						•	
Item	m Description	Contract Unit Quantity	Unit Price	Amount	Completed A This Period This	Amount This Period	Previous Period	Previous Amount	Total Completed	Total	Final Adjustments
3	UNIT A: BASE BID ITEMS										
\leftarrow_{c}	Mobilization; Demobilization; Bonds; Insurance	1.00 LS \$	114,390,15 \$	114,390,15	\$ 00:0	(A)	1.00 \$	114,390.15	1.00 \$	114,390.15	6
2	Furnish, Install and Maintain Traffic Control Devices and appurtenances, in accordance with the Texas Manual on Uniform Traffic Control Devices (Latest Edition)	1.00 LS \$	\$ 000,000,8	5,000.00	0.25 \$	1,250.00	0.75 \$	3,750.00	1.00 \$	5,000.00	i.
က်	Site Restoration Including Replacement of Traffic Signs, Irrigation Systems, Remove and Replace Fence, etc.	1.00 LS \$	12,000.00 \$	12,000.00	\$ 00.0),	1.00 \$	12,000,00	1.00 \$	12,000.00	· ·
4	C900-DR18 (class 235) Restrained Joint P.V.C. Water Line (all depths), Trenchless Installation, (including, bends, wyes, crosses, plugs and clamps, reducers and tees):										
	a. 4" Pipe	1,058.00 LF \$	30.00 \$	31,740.00	0.00 \$	16	918.00 \$	27,540.00	918.00 \$	27,540,00	\$ (4,200.00)
	b. 6" Pipe	3,296.00 LF \$	38.00 \$	125,248.00	\$ 00.0	ű	1,831.00 \$	69,578.00	1,831.00 \$	69,578,00	\$ (55,670.00)
	c. 8" Pipe	10,740.00 LF \$	65.00 \$	698,100.00	0.00	*	5,562.00 \$	361,530.00	5,562.00 \$	361,530.00	\$ (336,570.00)
	d. 12" Pipe	5,361.00 LF \$	95,00 \$	509,295,00	0.00	¥.	4,870.00 \$	462,650.00	4,870.00 \$	462,650.00	\$ (46,645,00)
	e. 16" Steel Casing (not including pipe)	322.00 LF \$	160.00 \$	51,520.00	0.00 \$		251.00 \$	40,160.00	251.00 \$	40,160.00	\$ (11,360.00)
	f. 18" Steel Casing (not including pipe)	862.00 LF \$	180.00 \$	155,160.00	\$ 00.00		412.00 \$	74,160.00	412.00 \$	74,160.00	\$ (81,000,00)
	g. 20" Steel Casing (not including pipe)	554.00 LF \$	210.00 \$	116,340.00	\$ 00.0	1	522.00 \$	109,620.00	522.00 \$	109,620.00	\$ (6,720.00)
ιci	Gate Valve and Box: a. 6" Pipe	46.00 EA \$	1,200.00 \$	55,200.00	\$ 00.0	%	26.00 \$	31,200.00	26.00 \$	31,200.00	\$ (24,000,00)
	b. 8" Pipe	27.00 EA \$	1,800.00 \$	48,600.00	\$ 00.0	(6)	16.00 \$	28,800.00	16.00 \$	28,800.00	\$ (19,800.00)
	c. 12" Pipe	19.00 EA \$	2,900.00 \$	55,100.00	\$ 00.0	Įį.	16.00 \$	46,400.00	16.00 \$	46,400.00	\$ (8,700.00)
o.	Fire Hydrant (including cut-open leads, all depths):	37.00 EA \$	3,800.00 \$	140,600.00	\$ 00'0	*	21.00 \$	79,800.00	21.00 \$	79,800.00	\$ (60,800.00)

GandA Boring Direccional, LLC

Harris County MUD No. 132 Waterline Replacement Phase 3 BGE Job No. 8552-00 Pay Estimate No. 11

ten.	n Description	Contract Unit Quantity	Unit Price	Amount	Completed Amount This Period This Period	ount	Previous Period	Previous Amount	Total Completed	Total	Final A	Final Adjustments
7.	Cut, Plug and Abandon Existing 12" Waterline, Complete-in- Place, In Accordance with the Plans and Specifications	4.00 EA \$	\$ 00:002	2,800.00	\$ 00:0		3.00 \$	2,100.00	3.00 \$	2,100.00	69	(700:00)
æi	12" Wet Connection, Complete-in-Place, In Accordance with the Plans and Specifications	4.00 EA \$	2,500.00 \$	10,000.00	0.00	9.	4.00 \$	10,000.00	4.00 \$	10,000.00	s	31997
6	Remove and Dispose of Existing Fire Hydrant	28.00 EA \$	300,000	8,400.00	\$ 00.0	*	\$ 00.0	96	0.00 \$	*	69	(8,400.00)
10.	Cut Ex. Valve Risers to be Abandoned Below Grade and Bury	53.00 EA \$	300.00	15,900.00	\$ 00.0	ě.	0.00 \$	(),	0.00	9.0	69	(15,900.00)
L .	2-inch Blow-Off Valve with Box, Complete-in-Place, In Accordance with the Plans and Specifications	5.00 EA \$	1,200.00 \$	6,000.00	\$ 0.00	*	5.00 \$	6,000.00	5.00 \$	6,000.00	69	¥
12.	Plug and Clamp Proposed 4" Waterline, Complete-in-Place, In Accordance with the Plans and Specifications	5.00 EA \$	400.00 \$	2,000.00	0.00 \$	9	0.00 \$	Ø	\$ 00.0	((#))	€9	(2,000.00)
13	Single Short Service Replacement Incl. Reconnect To Meter, Complete-in-Place, in Accordance with the Plans and Specifications	102.00 EA \$	800.00	81,600.00	11.00 \$ 8,	8,800.00	49.00 \$	39,200.00	\$ 00.09	48,000.00	69	(33,600.00)
4.	Long Service Replacement Ind. Reconnect To Meter., Complete-in-Place, In Accordance with the Plans and Specifications	118.00 EA \$	1,200.00 \$	141,600.00	20.00 \$ 24,	24,000.00	51.00 \$	61,200.00	71.00 \$	85,200,00	€9	(56,400.00)
15.	Reconnection to Existing 1" Golf Course Meter at 8139 1/2 17th Green. Complete-in-Place, In Accordance with the Plans and Specifications	1.00 EA \$	1,400.00 \$	1,400.00	0.00 %	7	1.00 \$	1,400.00	1.00 \$	1,400.00	₩.	¥.
	UNIT A: BASE BID ITEMS - SUBTOTAL		67	2,387,993.15	\$ 34,0	34,050.00	€ 9	1,581,478.15	↔	1,615,528.15		
S	UNIT B: SUPPLEMENTAL BID ITEMS											
÷	Remove, Dispose and Replace Reinforced Concrete Pavement (6-inch), with or without asphalt overaly, Incl., Cement Stabilized Subgrade (6-inch) (Minimum Bid \$70/SY)	100.00 SY \$	70.00 \$	7,000.00	\$ 00.0	8	\$ 00:00	3,500.00	\$ 00.00	3,500.00	⇔	(3,500.00)
2	Remove, Dispose and Replace Reinforced Concrete Sidewalk (4-inch) (Minimum Bid \$60/SY)	100.00 SY \$	\$ 00.09	6,000.00	\$ 00.00	8	\$ 00.00	3,000.00	\$ 00.09	3,000.00	€9	(3,000.00)
3	12"x12" TS&V, Complete-in-Place, In Accordance with the Plans and Specifications	1.00 EA \$	7,500.00 \$	7,500.00	\$ 00.0	*	0.00 \$	*	0.00	,	69	(7,500.00)

GandA Boring Direccional, LLC

Harris County MUD No. 132 Waterline Replacement Phase 3 BGE Job No. 8552-00 Pay Estimate No. 11

Item	Description	Contract Unit Quantity	Unit Price	Amount	Completed Amount This Period This Period	Previous Period	Previous Amount	Total Completed	Total	Final A	Final Adjustments
											ĺ
4,	8"x8" TS&V, Complete-in-Place, In Accordance with the Plans and Specifications	1.00 EA \$	7,000.00 \$	7,000.00	\$ 00.0	00:00	\$	\$ 00:0	57	69	(7,000.00)
5.	Block Sodding (Minimum Bid \$5/SY)	100.00 SY \$	5.00 \$	500.00	\$ 00.0	100.00	0 \$ 200.00	100,000 \$	500.00	49	×
6	Stage II Inlet Protection Barrier (Minimum Bid \$80/EA)	35.00 EA \$	\$ 00.08	2,800.00	\$ 00.0	00'0		\$ 00'0	(1€0)	€9	(2,800.00)
7.	Extra Machine Excavation as Directed by the Engineer, Complete-in-Place, In Accordance with the Plans and Specifications (Minimum Bid \$10/CY)	100,00 CY \$	10.00 \$	1,000.00	s 00'0	0.00		0:00 %	11	69	(1,000.00)
αi	Extra Hand Excavation as Directed by the Engineer, Complete-in-Place, In Accordance with the Plans and Specifications (Minimum Bid \$15/CY)	100,00 CY \$	15.00 \$	1,500.00	0.00 \$	0.00	99 C	\$ 00.0	•	69	(1,500.00)
	UNIT B: SUPPLEMENTAL BID ITEMS - SUBTOTAL		69	33,300.00	69		\$ 7,000,00	6	7,000.00		
	Total Confract Amount:		€9	2,421,293.15							
S	Change Order No. 1										
	ADD:										
	2" Service Lead for Retail Center	2.00 EA \$	3,000.00 \$	6,000.00	\$ 00.0	2.00	00:000'9 \$ 0	2.00 \$	6,000.00	€9	1581
	1-1/2" Service Lead for Retail Center	1.00 EA \$	2,400.00 \$	2,400.00	\$ 00.0	1.00	2,400.00	1.00 \$	2,400.00	69	541
	4" Gate Valve and Box	2.00 EA \$	1,000.00 \$	2,000.00	\$ 00.0	2.00	2,000.00	2.00 \$	2,000.00	€9	ű
	U-Branches for Service Connections (Sections 1 and 3)	79.00 EA \$	236.13 \$	18,654.27	\$ 00.0	79.00	18,654,27	7 79.00 \$	18,654.27	69	4
	Change Order No. 1 - Subtotal		es	29,054.27	69		\$ 29,054.27	\$	29,054,27		
S	Change Order No. 2										
	ADD: U-Branches for Service Connections (Section 2)	24.00 EA \$	236,13 \$	5,667.12	\$ 00:00	24.00	5,667.12	2 24.00 \$	5,667.12	69	960

GandA Boring Direccional, LLC

Harris County MUD No, 132 Waterline Replacement Phase 3 BGE Job No. 8552-00 Pay Estimate No. 11

Item	Description	Contract Unit	Unit Price		Amount	Completed This Deriod	Amount This Berind	Previous	Previous	Total	Total	- I	Final Adiustmente
Į	DEDUCT:					1							
S	UNIT A: BASE BID ITEMS												
4	C900-DR18 (class 235) Restrained Joint P.V.C., Water Line (all depths), Trenchless Installation, (including, bends, wyes, crosses, plugs and clamps, reducers and tees):												
	a. 4" Pipe	-140.00 LF)E \$	30.00 \$	(4,200.00)	0.00 \$	ě	0.00 \$	•	\$ 00:00	*)	ဟ	4,200.00
	b. 6" Pipe	-1,465.00 LF	36	38.00 \$	(55,670.00)	0.00	*	0:00	ř	\$ 00:0	26	v	55,670.00
	c. 8" Pipe	-5,256.00 LF	.99 .89	65.00 \$	(341,640.00)	0.00 \$	•	00'0	₽):	\$ 00:0	*0	s,	341,640.00
	d. 12" Pipe	-491.00 LF	čí s	\$ 00'96	(46,645.00)	\$ 00.0	ıĞ.	\$ 00'0	Ē.	\$ 00:0	e	v	46,645.00
	e. 16" Steel Casing (not including pipe)	-71,00 LF	\$ 16	160.00 \$	(11,360.00)	\$ 00.0	υδί	\$ 00'0	υÖ	\$ 00.0	183	v	11,360.00
	f. 18" Steel Casing (not including pipe)	-490,00 LF	\$ 180	180.00 \$	(88,200.00)	0.00 \$	100	\$ 00.0	100	\$ 00.0	19800	s	88,200.00
	g. 20" Steel Casing (not including pipe)	-32.00 LF	\$ 210	210.00 \$	(6,720.00)	0.00	100.	\$ 00.0	101	\$ 00.0	640	s	6,720.00
ιςi	Gate Valve and Box: a. 6" Pipe	-20.00 EA	\$ 1,200	1,200.00 \$	(24,000.00)	0.00	8	\$ 00.00	è	\$ 00.0	κ	v	24,000.00
	b. 8" Pipe	-11.00 EA	\$ 1,800.00	\$ 00.0	(19,800,00)	00.00	Ē	0.00 \$	<u>n</u>	\$ 00.0	A V	v)	19,800.00
	c. 12" Pipe	-3.00 EA	\$ 2,900.00	\$ 00.0	(8,700.00)	\$ 00.0		0.00 \$	Ē.	0:00 \$	é.	v	8,700.00
9	Fire Hydrant (including cut-open leads; all depths):	-15.00 EA	\$ 3,800.00	\$ 00.0	(57,000,00)	\$ 00.0	nev.	0.00	i.€kr	0.00 \$	330	s)	57,000.00
o	Remove and Dispose of Existing Fire Hydrant	-28.00 EA	300	300.00	(8,400.00)	0.00 \$	V9:1	0.00	ؕ17	0.00 \$	59 6 51	s)	8,400.00
10.	Cut Ex. Valve Risers to be Abandoned Below Grade and Bury	-53.00 EA	300	300.00	(15,900,00)	\$ 00.0	ā	0.00	ā	\$ 00.0	•	s	15,900.00
5	Plug and Clamp Proposed 4" Waterline, Complete-in-Place, In Accordance with the Plans and Specifications	-1.00 EA	\$	400.00 \$	(400.00)	\$ 00.00	ä	0.00 \$	×	\$ 00:0	Si	Ø	400.00
5.	Single Short Service Replacement Incl. Reconnect To Meter., Complete-in-Place, In Accordance with the Plans and Specifications	-42.00 EA	\$ 800	\$ 00.008	(33,600.00)	\$ 00.0		\$ 00.00	ž.	\$ 00.0	W	vs	33,600.00

GandA Boring Direccional, LLC

Harris County MUD No. 132 Waterline Replacement Phase 3 BGE Job No. 8552-00 Pay Estimate No. 11

Harris County MUD No. 132

CHANGE ORDER

Number Five

PROJECT:	WATERLINE REPLACEMENT PHASE 3B	DATE:	August 1, 2024
Owner:	HARRIS COUNTY MUD No. 132 C/O NORTON ROSE FULBRIGHT US LLP		10
	1301 McKinney, Suite 5100		
	Houston, Texas 77010		
	ATTENTION: TIM STINE		
Contractor:	Texkota Enterprises, LLC	Engineer:	BGE, INC.
	ATTENTION: SCOTT ELLEFSON		Joв No. 8552-01

Contractor is directed to make the following changes in the Contract Documents:

Description of Change in Scope of Work: See attached summary.

Reason for Change Order: Water service to three homes in HCMUD151 was cut off after the switchover to the new water line as no one was aware that the three homes were on the abandoned water line.

Change in Contract Price:	Change in Contract Time:
Original Contract Price	Original Contract Time
\$ 965,977.00	120 Calendar Days
Net Changes from Previous Change Orders	Net Changes from Previous Change Orders
\$ 31,322.84	0 Calendar Days
Contract Price Prior to This CO	Contract Time Prior to This CO
\$ 997,299.84	120 Calendar Days
Net Increase (Decrease) of This CO	Net Increase (Decrease) of This CO
\$ 3,860.52	0 Calendar Days
Contract Price With All Approved Change Orders	Contract Time With All Approved Change Orders
\$ 1,001,160.36	120 Calendar Days
	100

RECOMMENDED:	Approved:	ACCEPTED:
By: Engineer	By:	By: Pall Jan Contractor
Date:08/01/2024	Date:	Date: 08/02/2024

TBPE Registration No. F-1046

Harris County MUD No. 132 Waterline Replacement Phase 3B BGE Job No. 8552-01 CO5-Summary

<u>Item</u>	Quantity	<u>Unit</u>		Unit Cost	Total
ADD:					
Restoration of water service to three houses in HCMUD151	1.00	LS	\$	3,860.52	\$ 3,860.52
	GRA	ND TO	AL:		\$ 3,860.52

CERTIFICATE OF INTERESTED PARTIES

FORM 1295

						1 of 1
	Complete Nos. 1 - 4 and 6 if there are interested parties.				OFFICE USE	ONLY
	Complete Nos. 1, 2, 3, 5, and 6 if there are no interested parties.			CER	TIFICATION	OF FILING
1	Name of business entity filing form, and the city, state and count of business.	ry of the business e	ntity's place		cate Number:	
	Texkota Enterprises, LLC			2024-1196078		
	Houston, TX United States			Date F	iled:	
2	Name of governmental entity or state agency that is a party to the being filed.	e contract for which	the form is	08/05	/2024	
	Harris County Municipal Utility District No. 132			Date A	Acknowledged:	
3	Provide the identification number used by the governmental entit description of the services, goods, or other property to be provid	ty or state agency to	track or identify	the co	ntract, and pro	vide a
	8552-01	led under the contra	ÇT.			
	Waterline Replacement Phase 3B- Change Order 5					
_						
4	Name of Interested Party	City, State, Country	/ (place of busine	ess)	(check ap	f interest
					Controlling	Intermediary
_				\rightarrow		
				\neg		
_				_		
	P.			\neg		
_				_		
				\rightarrow		
_						
				-		
_						
5	Check only if there is NO Interested Party.					
5 1	JNSWORN DECLARATION					
	(Approximate)				4440400	
	My name is		and my date of b	irth is	11/16/1967	
ı	My address is3410 Quail Circle	. Sealy	T	X	77474	USA .
	(street)	(city)	(sta		(zip code)	(country)
	dodoro undos gonello of marios altri est					
	declare under penalty of perjury that the foregoing is true and correct.	•				
	Executed in Harris County,	State of Texas	, on the _5	<u>sth</u> da	y of <u>August</u>	, 20_24
		-1			(month)	(year)
		21		-		
		/0				
		Signature of authoria	zed agent of contr (Declarant)	acting I	business entity	



INVOICE

Mr. Nick Bailey, PE BGE 1450 Lake Robbins Drive, Suite 310 The Woodlands, TX 77380 July 18, 2024

Project No:

700806008

Invoice No:

290183

Construction Materials Testing and Observation Services Harris County MUD No. 132 Water Line Replacement Phase 3 Pinehurst Trail Drive from Sweetgum Forest Drive to 12th Fairway Lane Humble, Texas

Invoice for materials testing services for the above referenced project. Our services included, field services, laboratory testing, report preparation, and project management.

Tax ID No. 33-0269828

Professional Services through June 28, 2024

Task	01	Field Services				
			Hours	Rate	Amount	
Technician						
	Davila, Juan	6/13/2024	4.50	60.00	270.00	
	Garcia, Fabio	6/10/2024	8.00	60.00	480.00	
	Munguia, Alberto	6/14/2024	4.00	60.00	240.00	
	Totals		16.50		990.00	
	Total Labo	or				990.00
Task	04	Data Processing				
			Hours	Rate	Amount	
G	eo/Environmental Assista	nt				
	Denton, Dominique	6/19/2024	.25	55.00	13.75	
	Denton, Dominique	6/25/2024	.25	55.00	13.75	
Da	ata Processor					
	Hooper, Tiffany	6/13/2024	.25	55.00	13.75	
	Schuhmacher, Lauren	6/17/2024	.50	55.00	27.50	
	Schuhmacher, Lauren	6/21/2024	.25	55.00	13.75	
Totals			1.50		82.50	
	Total Labo	or				82.50



Geotechnical &	Επνίτοηmental Sciences Consι	ultants				
Project 700806008		BGE/HCMUD 132 V PHASE 3/CMT	BGE/HCMUD 132 WL REPLACEMENT PHASE 3/CMT			290183
			Hours	Rate	Amount	
Princi	pal Engineer/Geolog	gist/Scientist				
Su	ınderwala, Jay	6/17/2024	.25	180.00	45.00	
Field (Operations Manage	r				
Ne	ekoranec, Philip	6/3/2024	.50	105.00	52.50	
Ne	ekoranec, Philip	6/5/2024	.50	105.00	52.50	
Ne	ekoranec, Philip	6/10/2024	.50	105.00	52.50	
Ne	ekoranec, Philip	6/12/2024	.50	105.00	52.50	
Ne	ekoranec, Philip	6/13/2024	.50	105.00	52.50	
Ne	ekoranec, Philip	6/14/2024	.50	105.00	52.50	
Ne	ekoranec, Philip	6/17/2024	.50	105.00	52.50	
Techn	ician					
Jo	hnson, Andrew	6/3/2024	.25	60.00	15.00	
Jo	hnson, Andrew	6/11/2024	.25	60.00	15.00	
Jo	hnson, Andrew	6/14/2024	.25	60.00	15.00	
	Totals		4.50		457.50	
	Total Lai	bor				457.50
Task	17	Laboratory Testing				
Concr	ete Compressive St	rength	4.0 Te	sts @ 20.00	80.00	
	Total Un	its			80.00	80.00
Task	21	Reimbursables				

TOTAL THIS INVOICE \$1,977.50

247.50

120.00

367.50

367.50

16.5 Hours @ 15.00

8.0 Hours @ 15.00

Contract Summary

Field Vehicle Usage

Nuclear Density Gauge

Previously Invoiced	\$50,567.50
Amount This Invoice	\$1,977.50
Total Invoiced	\$52,545.00
Contract Amount	\$62,800.00
Funds Remaining	\$10,255.00
Percent Billed	84%

Total Units



July 31, 2024

Harris County MUD No. 132 c/o Myrtle Cruz Inc. 3401 Louisiana Street, Suite 400 Houston, Texas 77002

Attention: Karrie Kay

Re: Pay Estimate No. 1
Harris County MUD 132
Waterline Replacement Phase 4
BGE Job No. 10684-00

Dear Ms. Kay:

Enclosed herewith is **Pay Estimate No. 1** from Texkota Enterprises, LLC for work performed on the referenced project for the period indicated. I have reviewed the quantities completed and submitted for payment, and recommend that this estimate be processed for payment. The enclosed estimate is for your further handling and processing.

Should you have any questions regarding this pay estimate, please contact me at 281-558-8700.

Sincerely,

Gary L. Goessler, PE Project Manager, Construction Management TBPE Registration No. F-1046

cc: Scott Ellefson – Texkota Enterprises, LLC
 Trey Zbranek – Texkota Enterprises, LLC
 Kathleen Ellison – Norton Rose Fulbright US LLP
 Jane Maher – Norton Rose Fulbright US LLP
 Nick Bailey, PE – BGE
 Kyle Adams, PE – BGE

Water Line Replacement Phase 4

Contractor: Texkota Enterprises, LLC

Harris County MUD No. 132	c/o Myrtle Cruz Inc	3401 Louisiana Street, Suite 400	Houston, Texas 77002
Owner:			

c/o Myrtle Cruz Inc 3401 Louisiana Stre Houston, Texas 77	c/o Myrtle Cruz Inc 3401 Louisiana Street, Suite 400 Houston, Texas 77002	16535 Hollister Street, \$ Houston, Texas 77066	16535 Hollister Street, Ste A Houston, Texas 77066
Attention:	Катів Кау	Attention:	Scott Ellefsor
Pay Estimate No.	<i>x</i> =	BGE Job No.	10684-00

Scott Ellefson

BGE Job No. 10684-00	Estimate Period: 07/15/24 -07/25/24	Contract Date: July 11, 2024	Notice to Proceed: July 15, 2024	Contract Time: 360 Calendar Days	Time Charged: 10 Calendar Days	Requested Time Extensions: 2 Calendar Days Approved Extensions: 0 Calendar Days	Time Remaining: 350 Calendar Days
	2,698,074.00	e	2,698,074.00	189,269.00	18,926.90	170,342.10	5901
25	€9	(A)	69	()	↔	↔	69
Pay Estimate No.	Original Contract Amount: \$ 2,698,074.00	Change Orders:	Current Contract Amount:	Completed to Date:	Retainage 10%	Balance:	Less Previous Payments:

Recommended for Approval:

170,342.10

မှ

Current Payment Due:

Gay L. Goessler, PE

Project Manager, Construction Management TBPE Registration No. F-1046

Texkota Enterprises, LLC

Harris County MUD No. 132 Waterline Replacement Phase 4 BGE Job No. 10684-00 Pay Estimate No. 1

Item	Description	Contract Unit Quantity	Unit Price	Amount	Completed A This Period Thi	Amount This Period	Previous Period	Previous Amount	Total Completed	Total
	UNIT A: BASE BID ITEMS									
₹	Mobilization; Demobilization; Bonds; Insurance	1.00 LS \$	\$ 00.000,00	50,000.00	0.75 \$	37,500.00	0.00 \$	Y	\$ 92.0	37,500.00
7	Furnish, Install and Maintain Traffic Control Devices and appurtenances, in accordance with the Texas Manual on Uniform Traffic Control Devices (Latest Edition)	1.00 LS \$	7,500,00 \$	7,500.00	0.06 \$	450.00	0.00 \$	D0:	90.00	450.00
က်	Site Restoration Including Replacement of Traffic Signs, Irrigation Systems, Remove and Replace Fence, etc.	1.00 LS \$	20,000.00 \$	20,000.00	0.00 \$.#	0.00	7	0.00	SA.
4	C900-DR18 (class 235) Restrained Joint P.V.C. Water Line (all depths), Trenchless Installation, (including, bends, wyes, crosses, plugs and clamps, reducers and tees):									
	a. 6" Pipe	2,510.00 LF \$	61.00 \$	153,110.00	30.00 \$	1,830,00	\$ 00.0	10	30.00 \$	1,830.00
	b. 8" Pipe	14,352.00 LF \$	67.00 \$	961,584.00	1,667.00 \$ 17	111,689.00	0.00	×	1,667.00 \$	111,689.00
	c. 12" Pipe	3,164.00 LF \$	108.00 \$	341,712.00	0.00 \$	(90)	\$ 00.0	000	\$ 00.0	((a))
	d. 16" Pipe	1,581.00 LF \$	175.00 \$	276,675.00	0.00 \$	10	\$ 00.0	30	0.00	¥
	e. 12" Steel Casing (not including pipe)	282.00 LF \$	91.00 \$	25,662.00	0.00	×	0.00		\$ 00.0	٠
	f. 14" Steel Casing (not including pipe)	1,781.00 LF \$	125.00 \$	222,625.00	80.00	10,000.00	\$ 00.0	(40	\$ 00.08	10,000.00
	g. 18" Steel Casing (not including pipe)	158.00 LF \$	162.00 \$	25,596.00	0.00	(0)	\$ 00.00	0.001	0.00	S#05
	h, 22" Steel Casing (not including pipe)	73.00 LF \$	220.00 \$	16,060.00	0.00 \$	٠	0.00 \$	*	0.00 \$	*
5.	Gate Valve and Box:									
	a. 6" Pipe	42.00 EA \$	1,150.00 \$	48,300.00	4.00 \$	4,600.00	0.00 \$	•0)	4.00 \$	4,600.00

Texkota Enterprises, LLC

Harris County MUD No. 132 Waterline Replacement Phase 4 BGE Job No. 10684-00 Pay Estimate No. 1

Ŷ

Texkota Enterprises, LLC

Harris County MUD No. 132 Waterline Replacement Phase 4 BGE Job No. 10684-00 Pay Estimate No. 1

Item	m Description	Contract Unit Quantity	Unit Price	Amount	Completed Amount This Period This Period	Previous Period	Previous Amount	Total Completed	Total
16.	 Single Short Service Replacement Incl. Reconnect To Meter, Complete-in-Place, In Accordance with the Plans and Specifications 	95.00 EA \$	\$ 00.00	67,000.00	\$ 00:0	\$ 00.00	3006	\$ 00:00	rē.
17.	. Long Service Replacement Incl. Reconnect To Meter, Complete-in-Place, In Accordance with the Plans and Specifications	74.00 EA \$	\$ 00.00	59,200.00	\$ 00.0	0.00 \$	•6	0.00 \$	•00
18.	. U Branch Connector on Dual Service Lead. Complete-in- Place, in Accordance with the Plans and Specifications	127.00 EA \$	250.00 \$	31,750.00	0.00 \$	\$ 00.00	*	0.00 \$	٠
19.	Long Service Replacement Incl. Reconnect to 2" Meter in Atascocita Shores Drive median. Complete-in-Place, In Accordance with the Plans and Specifications	2.00 EA \$	2,600.00 \$	5,200.00	\$ 00.0	\$ 00.00	X:	\$ 00.0	ĸ
	UNIT A: BASE BID ITEMS - SUBTOTAL		ь	2,670,874.00	\$ 189,269.00	<i>φ</i>	9	s s	189,269.00
5	UNIT B. SUPPLEMENTAL BID ITEMS								
÷	Remove, Dispose and Replace Reinforced Concrete Pavement (6-inch), with or without asphalt overaly, Incl. Cement Stabilized Subgrade (6-inch) (Minimum Bid \$70/SY)	100.00 SY \$	70.00 \$	7,000.00	\$ 00.0	9000	15	\$ 00.00	eSi
2.	Remove, Dispose and Replace Reinforced Concrete Sidewalk (4-inch) (Minimum Bid \$60/SY)	100.00 SY \$	\$ 00.00	6,000.00	0.00 \$	\$ 00.0	411	0.00 \$	£
છ	Block Sodding (Minimum Bid \$5/SY)	100.00 SY \$	10.00 \$	1,000.00	\$ 00.0	\$ 00.00	9	0.00 \$	114
4.	Stage II Inlet Protection Barrier (Minimum Bid \$80/EA)	20.00 EA \$	80.00	1,600.00	\$ 00.0	0.00 \$	16	0.00 \$	٠
κį	Cement Stabilized Sand (\$22.00 per CY minimum)	\$ 00.00 SY \$	22.00 \$	1,100.00	\$ 00.00	\$ 00.0	# 5	0.00 \$	v
ဖ	Extra Hand Excavation as Directed by the Engineer, Complete- in-Place, In Accordance with the Plans and Specifications (Minimum Bid \$15/CY)	100.00 CY \$	15.00 \$	1,500.00	\$ 00.00	00.00	*	00.00	ĸ

Texkota Enterprises, LLC

\$ 189,269.00 Total 69 69 69 0.00 0.00 0.00 Total Completed Previous Amount 0.00 69 6 ø 69 0.00 0.00 Previous Period \$ 189,269,00 Amount This Period \$ 00.0 43 69 69 69 0.00 0.00 Completed This Period 9,000.00 27,200.00 2,698,074.00 \$ 2,698,074.00 Amount 69 49 69 69 9,000.000 \$ 69 Unit Price ø Z Z 1.00 LS Contract Quantity 7. Well point de-watering 1 bore pit to lower ground water for the construction of trenchless waterline installation UNIT B: SUPPLEMENTAL BID ITEMS- SUBTOTAL Harris County MUD No. 132 Waterline Replacement Phase 4 BGE Job No. 10684-00 Pay Estimate No. 1 Description Total Contract Amount: Change Order No. 2 Change Order No. 3 Change Order No. 1 Totals: Item

Harris County MUD No. 132

CHANGE ORDER

PROJECT:	Warner Dan Jan D		
PROJECT:	WATERLINE REPLACEMENT PHASE 4	DATE:	August 6, 2024
Owner:	Harris County MUD No. 132		
	c/o Norton Rose Fulbright US LLP 1301 McKinney, Suite 5100 Houston, Texas 77010		
	ATTENTION: TIM STINE		
Contractor:	TEXKOTA ENTERPRISES, LLC	Engineer:	BGE, Inc.
	ATTENTION: SCOTT ELLEFSON		Joв No. 10684-00
	nge Order: Dewatering necessary due to pres	sence of groundwater	in the construction areas.
Change in Cont Original Contrac	ract Price:	Change in Co Original Contr	ntract Time:
Change in Cont Original Contrac \$ 2,698 Net Changes fro	ract Price:	Change in Co Original Contr 360 Calendar I Net Changes I	ntract Time: act Time Days from Previous Change Orders
Change in Cont Driginal Contrac 2,698 Net Changes fro Contract Price I	ract Price: tt Price ,074.00 Om Previous Change Orders 0.00 Prior to This CO	Change in Co Original Contr 360 Calendar I Net Changes I 0 Calendar Da	ntract Time: act Time Days from Previous Change Orders
Change in Cont Original Contrac \$ 2,698 Net Changes fro \$ Contract Price I	ract Price: tt Price ,074.00 om Previous Change Orders 0.00	Change in Co Original Contr 360 Calendar I Net Changes I 0 Calendar Da	ntract Time: act Time Days from Previous Change Orders ays e Prior to This CO
Change in Cont Original Contrac \$ 2,698 Net Changes fro \$ Contract Price I \$ 2,69	ract Price: tt Price ,074.00 Om Previous Change Orders 0.00 Prior to This CO	Change in Co Original Contr 360 Calendar I Net Changes I 0 Calendar Da Contract Tim 360 Calendar I	ntract Time: act Time Days from Previous Change Orders ays e Prior to This CO Days Decrease) of This CO
Change in Cont Original Contract \$ 2,698 Net Changes fro \$ Contract Price I \$ 2,69 Net Increase (Do \$ 25	ract Price: t Price ,074.00 om Previous Change Orders 0.00 Prior to This CO 8,074.00 ecrease) of This CO	Change in Co Original Contr 360 Calendar I Net Changes I 0 Calendar Da Contract Tim 360 Calendar I Net Increase (0 Calendar Da	ntract Time: act Time act Time Days from Previous Change Orders ays e Prior to This CO Days Decrease) of This CO ays e With All Approved Change Orders
Change in Cont Original Contract \$ 2,698 Net Changes fro \$ Contract Price I \$ 2,69 Net Increase (Do \$ 25	ract Price: tt Price ,074.00 om Previous Change Orders	Change in Co Original Contr 360 Calendar I Net Changes I 0 Calendar Da Contract Tim 360 Calendar I Net Increase (0 Calendar Da	ntract Time: act Time act Time Days from Previous Change Orders ays e Prior to This CO Days Decrease) of This CO ays e With All Approved Change Orders
Change in Cont Original Contract \$ 2,698 Net Changes from Contract Price I \$ 2,69 Net Increase (Do 25 Contract Price V 2,723 RECOMMENDED:	ract Price: tt Price ,074.00 Om Previous Change Orders 0.00 Prior to This CO 8,074.00 ecrease) of This CO 5,541.36 With All Approved Change Orders 3,615.36 Approved: By:	Change in Co Original Contr 360 Calendar I Net Changes I 0 Calendar Da Contract Tim 360 Calendar I Net Increase (0 Calendar Da Contract Tim 360 Calendar I	ntract Time: act Time Days from Previous Change Orders ays e Prior to This CO Days Decrease) of This CO ays e With All Approved Change Orders Days
Change in Cont Original Contract \$ 2,698 Net Changes from Contract Price I \$ 2,69 Net Increase (Do 25 Contract Price V 2,723 RECOMMENDED:	ract Price: tt Price ,074.00 Om Previous Change Orders 0.00 Prior to This CO 8,074.00 ecrease) of This CO 5,541.36 With All Approved Change Orders 3,615.36 Approved: By:	Change in Co Original Contr 360 Calendar I Net Changes I 0 Calendar Da Contract Tim 360 Calendar I Net Increase (0 Calendar Da Contract Time 360 Calendar I	ntract Time: act Time Days from Previous Change Orders ays e Prior to This CO Days Decrease) of This CO ays e With All Approved Change Orders Days

Harris County MUD No. 132 Waterline Replacement Phase 4 BGE Job No. 10684-00 CO1-Summary

<u>ltem</u>	Quantity	<u>Unit</u>	Unit Cost	<u>Total</u>
ADD:				
Install Temporary Dewatering Equipment on NW Side of Intersection of Legend Oak Drive SHEET 18 STA. 17+10	1.00	LS	\$ 6,385.34	\$ 6,385.34
Install Temporary Dewatering Equipment on NE Side of Intersection of Legend Oak Drive SHEET 18 STA 17+65	1.00	LS	\$ 6,385.34	\$ 6,385.34
Install Temporary Dewatering Equipment on SW Side of Intersection of Fawn Hollow Drive SHEET 16 STA 10+00	1.00	LS	\$ 6,385.34	\$ 6,385.34
Install Temporary Dewatering Equipment on SE Side of Intersection of Fawn Hollow Drive SHEET 16 STA 10+70	1.00	LS	\$ 6,385.34	\$ 6,385.34

GRAND TOTAL:

\$ 25,541.36

CERTIFICATE OF INTERESTED PARTIES

FORM **1295**

L				1 of 1
	Complete Nos. 1 - 4 and 6 if there are interested parties. Complete Nos. 1, 2, 3, 5, and 6 if there are no interested parties.			ISE ONLY ON OF FILING
1	Name of business entity filing form, and the city, state and country of the bus of business.	iness entity's place	Certificate Number	er:
	Texkota Enterprises, LLC		2024-1197356	
	Houston, TX United States		Date Filed:	
2	Name of governmental entity or state agency that is a party to the contract for	which the form is	08/06/2024	i i
	being filed.			
	Harris County Municipal Utility District No. 132		Date Acknowledg	
3	Provide the identification number used by the governmental entity or state ag description of the services, goods, or other property to be provided under the	ency to track or identify contract.	the contract, and	provide a
	10684-00			
	Waterline Replacement Phase 4			
4			Natur	e of interest
-	Name of Interested Party City, State,	Country (place of busine	ess) (checi	(applicable)
_			Controlling	Intermediary
_				
_				
_				
5	Check only if there is NO Interested Party.			
5 1	UNSWORN DECLARATION			
ı	My name isScott Ellefson	and my date of b	oirth is9/25/19	72
1	My address is 63 W Mirror Ridge Circle . The	Woodlands , T	X , 77066	USA .
	(street)	(city) (sta		(country)
١	I declare under penalty of perjury that the foregoing is true and correct.			
ı	Executed in Harris County, State of	Texas on the	6th _{day of} Aug	ust 20 24
			(mon	
	Signature of	f authorized agent of contr (Declarant)	racting business ent	ity

Harris County MUD No. 132

	CHANGI	CORDER	Num	ber Two
PROJECT:	WATERLINE REPLACEMENT PHASE 4	DATE:	August 13, 2024	
OWNER:	HARRIS COUNTY MUD No. 132		HIII	
	C/O NORTON ROSE FULBRIGHT US LLP			
	1301 McKinney, Suite 5100 Houston, Texas 77010			
	ATTENTION: TIM STINE			
CONTRACTOR:	Texkota Enterprises, LLC	Engineer:	BGE, INC.	
	ATTENTION: SCOTT ELLEFSON		JOB NO. 10684-00	
Description of C	cected to make the following changes in the Con Change in Scope of Work: See attached summ Inge Order: Dewatering necessary due to present	ary.	n the construction areas.	
Change in Contract Original Contract		Change in Con		
	3,074.00	Original Contra 360 Calendar I		
Net Changes fr	om Previous Change Orders	Net Changes f	rom Previous Change Orders	
\$ 25	5,541.36	0 Calendar Da	ys	
Contract Price	Prior to This CO	Contract Time	e Prior to This CO	
\$ 2,723	3,615.36	360 Calendar I	Days	
Net Increase (D	ecrease) of This CO	Net Increase (Decrease) of This CO	

RECOMMENDED: APPROVED: ACCEPTED: HCMUD No. 132 Date: 8/14/2024 08/13/2024 Date:

0 Calendar Days

360 Calendar Days

Contract Time With All Approved Change Orders

TBPE Registration No. F-1046

12,770.68

2,736,386.04

Contract Price With All Approved Change Orders

\$

Harris County MUD No. 132 Waterline Replacement Phase 4 BGE Job No. 10684-00 CO2-Summary

<u>Item</u>	Quantity	<u>Unit</u>	Unit Cost	<u>Total</u>
ADD:				
Install Temporary Dewatering Equipment on South Side of Intersection of Legend Oak and Rebawood Drive SHEET 40 ST 40 - STA 7+05 RT	1.00	LS	\$ 6,385.34	\$ 6,385.34
Install Temporary Dewatering Equipment on North Side of Intersection of Legend Oak and Rebawood Drive SHEET 40 ST 40 - STA 7+80 RT	1.00	LS	\$ 6,385.34	\$ 6,385.34

GRAND TOTAL:

\$ 12,770.68

CERTIFICATE OF INTERESTED PARTIES

FORM **1295**

_						1 of 1
	Complete Nos. 1 - 4 and 6 if there are interested parties. Complete Nos. 1, 2, 3, 5, and 6 if there are no interested parties.				OFFICE USE	
1	Name of business entity filing form, and the city, state and countr of business. Texkota Enterprises, LLC	ry of the business entity	's place		cate Number: L200587	
	Houston, TX United States			Date Fi	iled:	4
2	Name of governmental entity or state agency that is a party to the	contract for which the	form is	08/14/2		
	being filed. Harris County Municipal Utility District No. 132			Date A	cknowledged:	
3	Provide the identification number used by the governmental entit description of the services, goods, or other property to be provided 10684-00	y or state agency to tra ed under the contract.	ck or identify	the con	itract, and prov	vide a
	Waterline Replacement Phase 4- Change Order No. 2					
4	Name of Interested Party	City, State, Country (p	lace of busine	ess)	Nature of (check ap	
					Controlling	Intermediary
- 13				\top		
5	Check only if there is NO Interested Party.					
6	UNSWORN DECLARATION					
	My name is Scott Ellefson	, ar	nd my date of b	irth is _	9/25/1972	
	My address is 63 W Mirror Ridge Circle (street)	The Woodla	andsT		77382 (zip code)	(country)
	I declare under penalty of perjury that the foregoing is true and correct.					
	Executed in <u>Harris</u> County,	State of Texas	on the 1	<u>l4</u> da	y of <u>August</u> (monlh)	, 20 <u>_24</u> (year)
	E	Signature of authorized	agent of conti eclarant)	acting b	ousiness entity	



June 18, 2024

Board of Directors Harris County MUD No. 132 c/o Norton Rose Fulbright US, LLP 1301 McKinney, Suite 5100 Houston, Texas 77010

Re:

Engineering Services for Waterline Replacement – Phase 5 Harris County Municipal Utility District No. 132 (the "District")

Dear Sirs:

As per your request, we are submitting our proposal for your approval for the preparation of plans and specifications for the Phase 5 replacement of existing water lines and related appurtenances in the District. This proposal was prepared in accordance with the current Master Agreement for Engineering Services between The District and Brown & Gay Engineers, Inc.

Scope of Work

The scope of work for this project will include design and construction phase services, topographic and construction staking survey services, and project representation associated with the replacement of existing water lines and related appurtenances in the Pinehurst of Atascocita Section 4, and Atascocita Shores Section 6 platted subdivision sections. The design will involve evaluation of the existing improvements (i.e. driveways, trees, landscaping, etc.) throughout the sections and minimizing potential disruptions during construction by utilizing trenchless construction methods. Additional services and reimbursable expenses will be performed in accordance with the Additional Services section of the Agreement.

Data to be Supplied by the District

The District will need to provide the following:

None

Basis of Compensation and Fee

The basis of compensation for the basic services of this project will be based on a lump sum fee. The basis of compensation for additional services will be based on an hourly fee. The updated breakdown of the fee is as follows:

Waterline Replacement - Phase 5

Service	Fee Basis	Estimated Construction Cost	Fixed Fee
Design Phase Services	Lump Sum	\$ 1,875,000	\$ 107,813.00
Construction Administration	Lump Sum	\$ 1,875,000	\$ 28,125.00
Project Representation	Lump Sum	\$ 1,875,000	\$ 46,875.00
Topographic Survey	Lump Sum	\$ 1,875,000	\$ 67,875.00
Construction Staking	Lump Sum	\$ 1,875,000	\$ 11,812.00
Reimbursables (estimated)			\$ 5,000.00
Total District Fee			\$ 262,500.00

Terms of Project

The performance of the work associated with this project will be in accordance with the Agreement.

Project Manager

The project manager responsible for the execution of this project is:

Kyle Adams, P.E.

Harris County MUD No. 132 June 18, 2024 Page 3

Please indicate acceptance of our proposal by signing below and returning a signed copy for our files. If you have any questions regarding this proposal, please do not hesitate to contact us. We appreciate the opportunity to perform this assignment and look forward to its completion.

Sincerely,	
BGE, Inc.	Agreed and Accepted by: Harris County MUD No. 132
AR)	
Nicholas N. Bailey, P.E.	By:
Senior Project Manager	Name:
	Title:
	Date:



July 29, 2024

Harris County MUD No. 132 c/o Myrtle Cruz Inc 3401 Louisiana Street, Suite 400 Houston, Texas 77002

Attention: Karrie Kay

Re: Pay Estimate No. 3-Final
Harris County MUD 132
Apartment Culvert Replacement
BGE Job No. 11902-00

Dear Ms. Kay:

Enclosed herewith is **Pay Estimate No. 3-Final** from Solid Bridge Construction for work performed on the referenced project for the period indicated. I have reviewed the quantities completed and submitted for payment, and recommend that this estimate be processed for payment. The enclosed estimate is for your further handling and processing.

Should you have any questions regarding this pay estimate, please contact me at 281-558-8700.

Sincerely,

Gary L. Goessler, PE Project Manager, Construction Management TBPE Registration No. F-1046

cc: Vance Bridges – Solid Bridge Construction Kathleen Ellison – Norton Rose Fulbright US LLP Jane Maher – Norton Rose Fulbright US LLP Nick Bailey, PE – BGE Kyle Adams, PE – BGE

Apartment Culvert Replacement

Owner: Harris County MUD No. 132
c/o Myrtle Cruz Inc
3401 Louisiana Street, Suite 400
Houston, Texas 77002

Attention: Karrie Kay

Pay Estimate No. 3-Final

Original Contract Amount: \$ 494,553.00
Change Orders: \$ 35,638.00

Current Contract Amount: \$ 530,191.00

Final Adjustments:

Completed to Date: \$ 530,191.00
Retainage 0% \$

Balance: \$ 530,191.00

Less Previous Payments: \$ 370,615.14

Current Payment Due: \$ 159,575.86

Recommended for Approval:

200 Jan 1000

Gary L. Goessler, PE

Project Manager, Construction Management BGE

TBPE Registration No. F-1046

Contractor: Solid Bridge Construction

3104 Interstate 45 South New Waverly, Texas 77358

Attention: Vance Bridges

BGE Job No. 11902-00

Estimate Period: 04/26/24 - 06/21/24

Contract Date: January 17, 2024

Notice to Proceed: February 26, 2024

Contract Time: 60 Calendar Days

Time Charged: 117 Calendar Days

0 Calendar Days

Approved Extensions:

Time Remaining: -57 Calendar Days

Acknowledged for Solid Bridge Construction:

By: Vance Bridges, Owner

Date: 7/31/2024

Solid Bridge Construction

Harris County MUD No. 132 Apartment Culvert Replacement BGE Job No. 11902-00 Pay Estimate No. 3-Final

*	Final Adjustments		5	Ē	g.	0	(9)	(i	×	<u>i</u>	
	Αc		€9	↔	↔	69	ь	ь	€9	€9	↔
	Total		18,000.00	15,000,00	875.00	3,668.00	5,348.00	1,624.00	6,160.00	35,530.00	14,454.00
	Total Completed	1	1.00 \$	1.25 \$	35.00 \$	262.00 \$	191,00 \$	58.00 \$	7,00 \$	\$ 65.00 \$	2,628.00 \$
	Previous Amount		9,000.00	15,000,00	875.00	3,668.00	5,348.00	1,624.00	6,160.00	35,530.00	11,563.20
	Previous Period		0.50 \$	7.25 &	35.00 \$	262.00 \$	191.00 \$	\$ 00.85	7.00 \$	\$ 00.38	2,102.40 \$
	Amount This Period		9,000.00	Ŋ,	(0)	•)	<u>9</u> €6	9	¥	3	2,890.80
	Completed This Period T		0.50 \$	θ 00.00	\$ 00.0	\$ 00.0	\$ 00.0	0.00 \$	\$ 00.0	0.00 \$	525.60 \$
-	Amount		18,000.00	15,000.00	875.00	3,668,00	5,348.00	1,624.00	6,160.00	35,530.00	14,454.00
	Unit Price		18,000,00 \$	12,000.00	25.00 \$	14.00 \$	28.00 \$	28.00 \$	880.00 \$	418.00 \$	5.50 \$
			€9	49	€9	€9	€	€	€9	€9	€
	Unit		1.00 LS	1.25 AC	30 SY	S OC	20 LF	30 LF	90 EA	30 LF	20 Cζ
	Contract Quantity			,	35.00	262.00	191.00	58.00	7.00	85.00	2,628.00
Pay Estimate No. 3-Final	Item Description	UNIT A: BASE BID ITEMS:	i. Mobilization & Demobilization; 50% of total on First Pay Request and 50% of total on Last Pay Request	Site Preparation: to remove stumps, logs, vegetation, rubbish, debris, organic matter and other objectionable material per the specifications (includes stripping existing topsoil; stockpiling topsoil; replacing topsoil over all disturbed areas unless otherwise instructed; and positive drainage for the entire site)	Remove and Dispose of Existing Sidewalk	. Remove and Dispose of Existing 6" Thick Concrete Pavement	i. Remove and Dispose of Existing 60" CMP	6. Remove and Dispose of Existing 66" CMP	Remove and Dispose of Existing Trees indicated per plans	s. 60" CMP outfall, Includes excavation, stabilization, and reconnecting to existing MH.), Re-Grade 1,190 Linear Foot Channel (includes demuck and excavation)
	单	5	**	2	က	4.	5.	ø.	7	ω	တ

Solid Bridge Construction

Harris County MUD No. 132
Apartment Culvert Replacement
BGE J000. 11902-00

	Pay Estimate No. 3-Final											-		*
Item	n Description	Contract Quantity	Ü	Unit	iit Price	Amount	Completed This Period TI	Amount This Period	Previous Period	Previous Amount	Total Completed	Total	Final Adjustments	اً م
0	ON-SITE Disposal of Channel Excavation (including hauling prooffolling, spreading excavation, and compacting fill to within 95% of ASTM D698)	317.00 CY	λο (↔	8.00 8	2,536.00	317,00 \$	2,536,00	\$ 00.0	e	317,00 \$	2,536.00	; «э	105
.	OFF-SITE Disposal of Channel Excavation within 0.25 miles of project site. Requires on-street hauling equipment. (including hauling proofrolling, spreading excavation, and compacting fill to within 95% of ASTM D698)	2,311.00	<i>≿</i>	ь	12,00 \$	27,732.00	644.33 \$	7,732.00	1,666.67 \$	20,000.00	2,311.00 \$	27,732.00	Ө	
72	C900-DR18 (class 235) 8" P.V.C. (Trenchless Construction)	58.00	58.00 LF	69	288.00 \$	16,704.00	\$ 00.0	0	58.00 \$	16,704.00	\$8.00 \$	16,704.00	69	
€.	6'x5' R.C.B. Sewer (C-76, Cl. III, with rubber gasket joints)	190.00 LF	LF	€9	1,100.00 \$	209,000.00	\$ 00.0	N	190.00 \$	209,000.00	190.00 \$ 2	209,000.00	es es	
4.	Concrete Headwalls for dual 6'x5' RCB culverts. See Detail Sht 8	4.00	4.00 EA	& Q	9,000.00 \$	76,000,00	2.00 \$	38,000.00	2.00 \$	38,000.00	4,00 \$	76,000,00	€9	
5.	4" Thick Concrete Sidewalk (includes 2-inch Compact Sand Bedding, proof-rolling, scarifying and compaction to 95% ASTM D968), See Detail on Sht 3	35.00	S.	₩	132.00 \$	4,620.00	35.00 \$	4,620.00	\$ 00.0	er:	35,00 \$	4,620.00	es	
4	6" Thick Concrete Pavement (includes 6" stabilized subgrade, subgrade prep, and curb). See Detail Sht 9	262.00	S.	69	\$ 00.96	25,152.00	262.00 \$	25,152.00	\$ 00.00	9#()	262.00 \$	25,152.00	⊌9	
17.	Stabilized Construction Exit	1,00	Ā	€9	4,000.00 \$	4,000.00	1,00 \$	4,000.00	0.00 \$	×	1.00 \$	4,000.00	es.	
0 .	Concrete Washout	1,00	Ā	49	1,400.00 \$	1,400.00	\$ 00.0	•	1.00 \$	1,400.00	1.00 \$	1,400.00	€9	

Solid Bridge Construction

Harris County MUD No. 132 Apartment Culvert Replacement BGE Job No. 11902-00 Pay Estimate No. 3-Final Į Item

Pay Estimate No. 3-Final	_													*
Description	по	Contract Quantity	Onit	Unit	Unit Price	Amount	Completed This Period	Amount This Period	Previous Period	Previous Amount	Total Completed	Total	Fir Adjust	Final Adjustments
Filter Dam (Type 4)		4.00	Æ	æ ′2	2,000.00 \$	8,000.00	2.00 \$	4,000.00	2.00 \$	4,000.00	4.00 \$	8,000.00	()	, i
Hydromulch Seeding all disturbed areas	irbed areas	1,25	AC	რ sa	3,400.00 \$	4,250.00	1.25 \$	4,250.00	0.00 \$	6	1.25 \$	4,250.00	€	Ü
Traffic Control During Construction	uction	1,00	LS	σο˙ sa	8,000.000,8	8,000.00	0.50 \$	4,000.00	0.50 \$	4,000.00	1.00 \$	8,000,00	↔	ï
Surface Water Dewatering, Pump areas hol water prior to, or during construction with on inch (or greater) pump, including fuel and operation for the duration of project construcuntil completion) (\$25.00 per HR minimum)	Surface Water Dewatering, Pump areas holding water prior to, or during construction with one 8 inch (or greater) pump, including fuel and operation for the duration of project construction until completion) (\$25.00 per HR minimum)	100.00	100.00 HRS	↔	25.00 \$	2,500.00	\$0.00	1,250.00	\$ 00.00	1,250.00	100.00 \$	2,500,00	€	79E
Earthen Coffer Dam		1,00	r _S	€. 4 _.	4,000.00 \$	4,000.00	\$ 00:00	ï	1.00 \$	4,000.00	1.00 \$	4,000.00	€9	ř
UNIT A: BASE BID ITEMS SUBTOTAL	SUBTOTAL				€9	494,553.00	€Э	107,430.80	€	387,122.20	€9	494,553.00		
Total Contract Amount:					ь	494,553.00								
Change Order No. 1														
ADD:														
Trucking Cost Increased From 55 to 150 Per	m 55 to 150 Per	330.0	330.00 Load	€9	\$ 00.36	31,350.00	56.27 \$	5,345.60	225.08 \$	21,382.40	281.35 \$	26,728.00	\$	(4,622.00)
Removal of Additional Trees In Grading Areas	In Grading Areas	14.0	14,00 EA	↔	235.00 \$	3,290.00	\$ 00.00	Đ	14.00 \$	3,290.00	14.00 \$	3,290.00	69	ě
<u>DEDUCT:</u>	리													
Deduction Of Spreading & Compaction	ompaction	-2,311.00	≿	€	2.00 \$	(4,622.00)	\$ 00.0	j	0.00 \$	×	0.00 \$	77	€	4,622.00
Change Order No. 1 - Subtotal	la				ь	30,018.00	₩	5,345.60	€9	24,672.40	69	30,018.00		

Solid Bridge Construction

Final Adjustments \$ 530,191.00 \$ 5,620.00 5,620.00 Total 1.00 \$ ↔ Total Completed \$ 411,794.60 Previous Amount 0.00 (/) Previous Period 5,620.00 \$ 118,396.40 5,620.00 Amount This Period 1.00 \$ 69 Completed This Period 5,620.00 5,620.00 530,191.00 Amount 5,620.00 \$ 6) 69 Unit Price 1.00 LS \$ Onit Contract Quantity Rip Rap Grade 1 Installed in Channel - Includes Cleanup in area after installation Harris County MUD No. 132 Apartment Culvert Replacement BGE Job No. 11902-00 Pay Estimate No. 3-Final Description ADD: Change Order No. 2 Totals: Item



INVOICE

Mr. Kyle Adams, PE BGE 1450 Lake Robbins Drive, Suite 310 The Woodlands, TX 77380

July 18, 2024

Project No:

700806011

Invoice No:

290184

Construction Materials Testing and Observation Services HCMUD No. 132 Apartment Culvert Replacement 8311 FM 1960 Road E Humble, Texas

Invoice for materials testing services for the above referenced project. Our services included, laboratory testing, report preparation, and project management.

Tax ID No. 33-0269828

Professional Services through June 28, 2024

Task	04	Data Processing				
			Hours	Rate	Amount	
Geo/Er	vironmental Assist	ant				
Der	nton, Dominique	6/3/2024	.25	55.00	13.75	
Der	nton, Dominique	6/7/2024	.25	55.00	13.75	
Der	nton, Dominique	6/10/2024	.25	55.00	13.75	
Der	nton, Dominique	6/25/2024	.25	55.00	13.75	
Der	nton, Dominique	6/28/2024	.25	55.00	13.75	
	Totals		1.25		68.75	
	Total Lab	or				68.75
Task	11	Project Coordination				
			Hours	Rate	Amount	
Field O	perations Manager					
Nek	koranec, Philip	6/3/2024	.50	105.00	52.50	
	Totals		.50		52.50	
	Total Lab	or				52.50
		TOTAL THIS INV	OICE			\$121.25
Contract S	ummary					

Previously Invoiced	\$8,031.25
Amount This Invoice	\$121.25
Total Invoiced	\$8,152.50
Contract Amount	\$10,600.00



Geotechnical & Environmental Sciences Consultants

Project

700806011

BGE/HCMUD 132 APT CULVERT

REPLACE/CMT

Funds Remaining Percent Billed

\$2,447.50

77%

290184

Invoice



August 14, 2024

Board of Directors Harris County MUD No. 132 c/o Norton Rose Fulbright US, LLP 1550 Lamar Street, Suite 2000 Houston, Texas 77010

Re:

Engineering Services for Cleaning and Televising of 30" Sanitary Sewer Line Harris County Municipal Utility District No. 132 (the "District")

Dear Board of Directors:

As per your request, we are submitting our proposal for your approval for the preparation of plans and specifications for a Cleaning and Televising of 30" Sanitary Sewer Line project in the District. This proposal was prepared in accordance with the current Master Agreement for Engineering Services between The District and Brown & Gay Engineers, Inc.

Scope of Work

The scope of work for this project will include preparation of plans, bidding, construction phase services, and review of CCTV video associated with the cleaning and televising of approximately 1600 LF of 30" gravity sanitary sewer line along W. Lake Houston Parkway within HCMUD132. The 30" sanitary sewer line is a shared facility with HCMUD151, and HCMUD151 has previously televised the approximately 3100 LF segment within its boundaries. Upon evaluation of the CCTV video, BGE will provide recommendations for rehabilitation of the sanitary sewer lines. Additional services and reimbursable expenses will be performed in accordance with the Additional Services section of the Agreement.

Data to be Supplied by the District

The District will need to provide the following:

None

Basis of Compensation and Fee

The basis of compensation for this project will be based on a lump sum fee. The breakdown of the fee is as follows:

Cleaning and Televising of 30" Sanitary Sewer Line

Service	Fee Basis	Estimated Construction Cost	Estimated Fee
Design and CCTV Review	Lump Sum	N/A	\$ 17,500.00
Bidding	Lump Sum	N/A	\$ 4,000.00
Construction Administration	Lump Sum	N/A	\$ 5,500.00
Project Representation	Lump Sum	N/A	\$ 4,000.00
Reimbursables (estimated)			\$ 1,000.00
Total District Fee			\$ 32,000.00

Terms of Project

The performance of the work associated with this project will be in accordance with the Agreement.

Project Manager

The project manager responsible for the execution of this project is:

Aaron Orozco, P.E.

Harris County MUD No. 132 August 14, 2024 Page 3

Please indicate acceptance of our proposal by signing below and returning a signed copy for our files. If you have any questions regarding this proposal, please do not hesitate to contact us. We appreciate the opportunity to perform this assignment and look forward to its completion.

Sincerely,		
BGE, Inc.	Agreed and Accepted by: Harris County MUD No. 132	
(10)		
Nicholas N. Bailey, P.E.	Ву:	
Senior Project Manager	Name:	
	Title:	
34	Date:	

Stuckey's, LLC

PO Box 1204 Magnolia, TX 77353 (281) 252-4727 info@4stuckeys.com

INVOICE

BILL TO

HC MUD 132 1301 McKinney Street Houston, TX 77010-3031



PO#	JOB LOCATION:
07-2024	EXHIBIT A

DATE	ACTIVITY	DESCRIPTION	QTY	RATE	AMOUNT
07/09/2024	SPECIAL INSPECTION	Special Inspection Services - Post Beryl Inspection	1.50	175.00	262.50
07/11/2024	TREE REMOVAL	Tree Removal - Per approved June 20th proposal	1	5,361.96	5,361.96
07/12/2024	TREE REMOVAL	Tree Removal - Additional tree clean-up related to hurricane as directed by Mike Whitaker	1	11,771.91	11,771.91
07/17/2024	SPECIAL INSPECTION	Special Inspection Services - Onsite meeting with Michael Whitaker about storm damage	2.25	175.00	393.75
07/18/2024	INSP	Monthly Inspection Services KINGS RIVER DITCH/REBAWOOD DITCHES	1	175.00	175.00
	MOW/HT	Ditch Mowing and Hand Work	1	865.00	865.00
	INLET CLEANINGS	Monthly Inlet Cleanings	1	65.00	65.00

 SUBTOTAL
 18,895.12

 TAX
 0.00

 TOTAL
 18,895.12

 BALANCE DUE
 \$18,895.12



Invoice

Date	Invoice #
8/12/2024	12573

Harris County MUD 132 Karrie Kay, Bookkeeper Myrtle Cruz, Inc. 3401 Louisiana Street, Suite 400 Houston, Tx 77002-9552

Ship To	
Pinehurst of Atascocita	
Humble, Tx 77346	

S.O. No.	P.O. No.	Terms	Project
			Pinehurst of Atascoc

Description	Ordered	Invoiced	Rate	Amount
Tree removal & haul off - 25 Large		25	1,200.00	30,000.00
Skidsteer labor - 3 days		3	1,500.00	4,500.00

All work is complete!	Total	
	Payments/Credits	\$0.00
	Balance Due	\$34,500.00

Phone #	Fax#	E-mail	
936-588-0010	936-588-0057	hbhydroax@aol.com	

Harris County Municipal Utility District No. 132

Golf Course Drainage Improvements - Pinehurst Hole 8

Bid Form Resha Corporation - Brian M (832-846-8593)

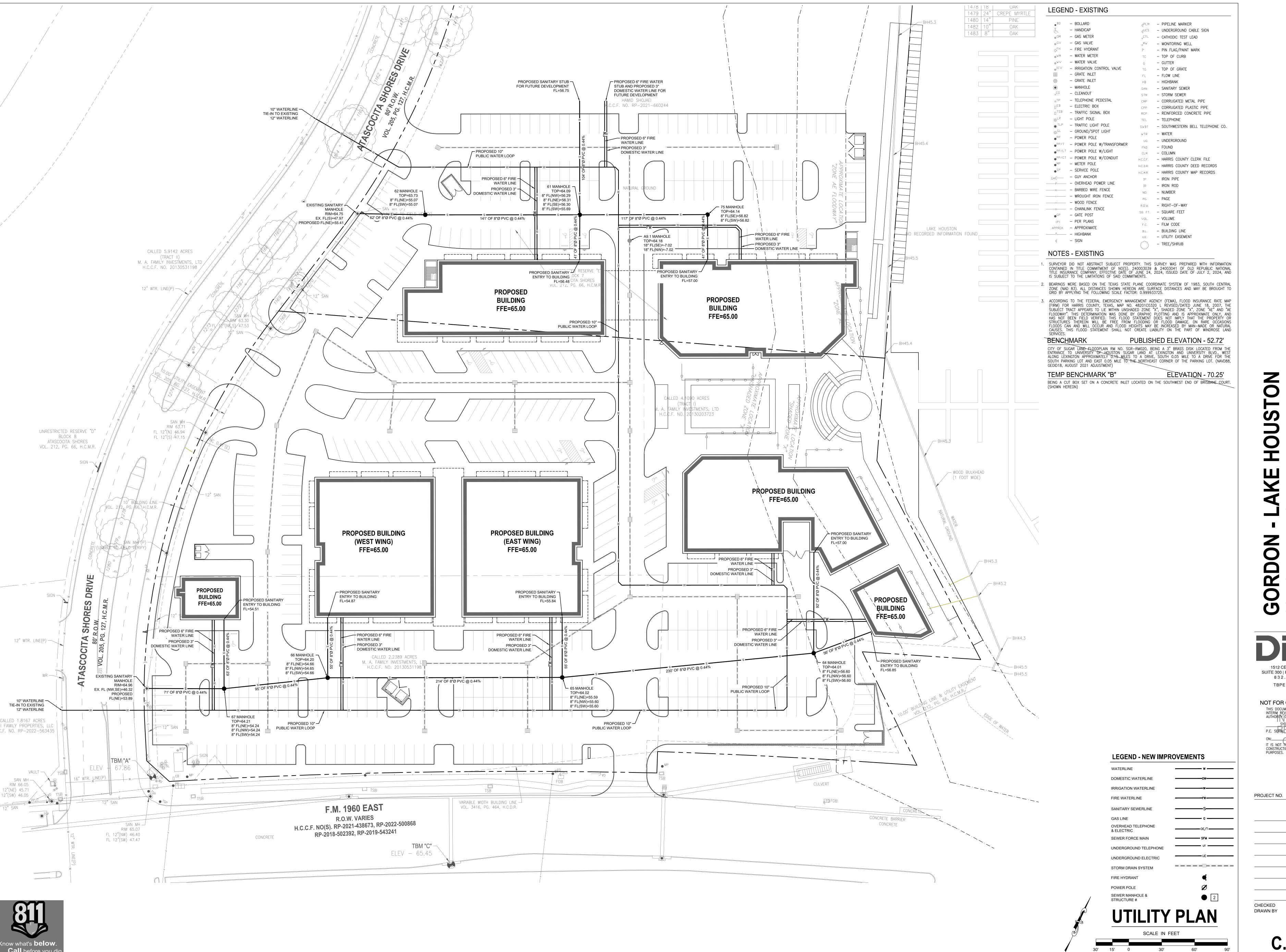
ITE	EM	QUANTITY & UNIT	UNIT COST	ITEM TOTAL
UNIT A: SITE PREPARATION AND MOBILIZATION				
1.	Site Preparation: To remove stumps, logs, vegetation, fences, rubbish, debris, organic matter and other objectionable material per the specifications.	0.7 AC	4,927.00	\$4,927.00
2.	Mobilization and Demobilization (50%/50%)	1 LS	2,500.00	\$ 2,500.00
	TOTAL, UNIT A			\$ 9,927.00
<u>UN</u>	IT B: DRAINAGE SYSTEM			
1.	Remove, Dispose, and Replace Existing 18" CPP Storm Pipes	98 LF	161.11	\$ 15,778.00
2.	Proposed 18" CPP Storm Pipe. Includes removal and disposal of existing 18" pipe as needed for installation and connection to existing MH.	119 LF	161.11	\$ 19,172.09
3.	Demuck and Regrade Existing Swales per Detail	600 LF	10	\$ 6,000.00
4.	Remove and Replace Existing Concrete Sidewalk	36.5 SY	94.50	\$ 3,449.00
5.	Remove and Dispose 10" CPP Storm Pipe and Install Proposed 12" CPP Storm Pipe	181 LF	79.00	\$ 14,299.00
6.	Type E Inlet (Inlet & Installation)	1 EA	1,894.00	\$ 1,894.00
7.	Storm Manhole (M.H & Installation)	1 EA	6,717.00	\$ 6,717.00
8.	Landscape Area Inlet	1 EA	465.00	\$ 465.00
9.	Hydromulch Seeding	0.5 AC	2,216.00	\$ 2,216.00
10.	Flowable grout to fill existing 18" storm pipe to be abandoned in place. (Approx 78 LF)	1 LS	19,019.00	\$ 19,019.00
	TOTAL, UNIT B			\$ 89,009.09
SUMMARY				
	Unit A: Site Preparation and Mobilization			\$ 9,927.00
	Unit B: Drainage System			\$ 89,009.09
	TOTAL BID			\$ 98,936.09

Harris County Municipal Utility District No. 132

Golf Course Drainage Improvements - Pinehurst Hole 8

Bid Form

	Bid For	m		
	Elite Construction			
TE	-M	QUANTITY & UNIT	UNIT COST	ITEM TOTAL
		& OIVII	0001	TOTAL
<u>UN</u>	IT A: SITE PREPARATION AND MOBILIZATION			
1.	Site Preparation: To remove stumps, logs, vegetation, fences, rubbish, debris, organic matter and			
	other objectionable material per the specifications.	0.7 AC	\$5,750	\$ 4,025.00
2.	Mobilization and Demobilization (50%/50%)	1 LS	\$3,7500	\$3,750.00
	TOTAL, UNIT A			\$ 7,775.00
<u>UN</u>	IIT B: DRAINAGE SYSTEM			
1,	Remove, Dispose, and Replace Existing 18" CPP Storm	249 5	\$74.00	s \$16,132.00
	Pipes	218 LF	\$13.00	
2.	Demuck and Regrade Existing Swales per Detail	600 LF	-	\$7,800.00
3.	Remove and Replace Existing Concrete Sidewalk	36.5 SY	\$206.00	\$ 7,519.00
4.	Remove and Dispose 10" CPP Storm Pipe and Install Proposed 12" CPP Storm Pipe	181 LF	\$59.00	\$ 10,679.00
5.	Type E Inlet (Inlet & Installation)	1 EA	\$4,070.00	\$ 4,070.00
6.	Storm Manhole (M.H & Installation)	1 EA	\$6,570.00	\$6,570.00
7	Landscape Area Inlet	1 EA	\$1,320.00	\$ 1,320.00
8.	Hydromulch Seeding	0.5 AC	\$3,760.00	\$ 1,880.00
	TOTAL, UNIT B			\$ 55,970.00
SUMMARY				
	Unit A: Site Preparation and Mobilization			\$7,775.00
	Unit B: Drainage System			\$ 55,970.00
	TOTAL BID			\$63,745.00



2024\24-1249\CIVIL\CAD\24-1249 C.300 UTILITY PLAN.dwg, 8/13/2024 3:16:19 PM

SUITE 300 | HOUSTON, TX 77007 832.369.8170 TBPE NO. 2254 NOT FOR CONSTRUCTION

P.E. SERIAL NO. 136993

IT IS NOT TO BE USED FOR CONSTRUCTION, BIDDING OR PERMIT

24-1249

CHECKED DRAWN BY DBW

C.300

© 2022 DUPLANTIS DESIGN GROUP, P.C.

